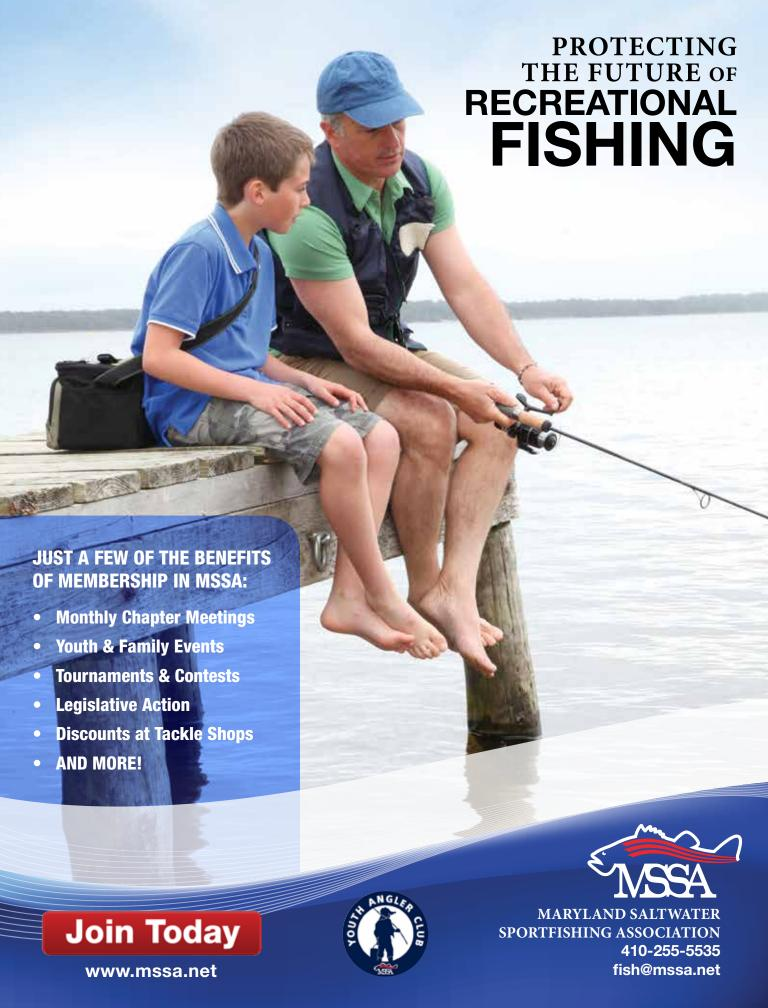


MARYLAND guide to

FISHING 2013



NONTIDAL | TIDAL | CHESAPEAKE BAY | COASTAL BAYS | ATLANTIC OCEAN



CONTE

What's New For 2013	6
DNR Addresses & Phone Numbers	8
Natural Resource Police Information	8
Catch A Poacher	8
License Information	10
Regulations:	
Nontidal Tidal Coastal	15
General Definitions	15
Seasons, Sizes & Limits:	
Nontidal Chesapeake Bay & Tidal Tributaries Coastal Bays, Coastal Tributaries & Atlantic Ocea	18
Put-and-Take Trout Fishing Areas	20
Special Management Areas — Trout	22-23
Fish Identification	24-25
Special Management Areas — All Species	26-27
Bass Fishing	28
Public Lakes & Ponds	30
Tidal/Nontidal Dividing Lines	32
Invasive Species	34
Blue Crabs	36
Sharks	39
Striped Bass	40
Oyster & Clams	43
Artificial Reefs	44
Marine Mammals	44
Maryland Fishing Challenge	46
Angler Award Species Sizes Angler Award Centers	
Maryland State Records	48





Reefs



Maryland Fishing Challenge



Maryland State Records





Martin O'Malley, Governor
Anthony G. Brown, Lieutenant Governor
John R. Griffin, Department Secretary
Joseph P. Gill, Department Deputy Secretary
Thomas J. O'Connell, Fisheries Service Director

Sport Fisheries Advisory Commission

The Sport Fisheries Advisory Commission advises the Director of Fisheries Service on matters referred to the commission by the Director. This commission is comprised of individuals from across the state who represent the interests of various recreational fishing constituencies. The meeting schedule, agenda, summaries of past meetings, member affiliations and contact information are available online at www.dnr.maryland.gov/fisheries/management/?com=sfac.

Commissioners

James Gracie, Chair, Trout Unlimited

William Windley, Vice Chair, Maryland Saltwater Sportfishing Association

William Goldsborough, Chesapeake Bay Foundation

Greg Jetton, Upper Bay Charter Boat Association

Valentine Lynch, Ocean City Marlin Club

Raymond P. Morgan II, Ph.D., *Appalachian Environmental Lab*

Edward O'Brien, Maryland Charter Boat Association

David Sikorski, Coastal Conservation Association Maryland

David Smith, Maryland Saltwater Sportfishing Association

Herbert Smith, Ph.D., *Recreational Fishing*

Carol Stevenson, Chesapeake Women Anglers

Roger Trageser, Maryland B.A.S.S. Federation Nation

Brandon White, TidalFish.com

James Wommack, Recreational Fishing

Maryland Department of Natural Resources Fisheries Service

Tawes State Office Building 580 Taylor Avenue, B-2 Annapolis, MD 21401-2352 877-620-8DNR, ext 8325 Out of state call: 410-260-8325 www.dnr.maryland.gov/fisheries customerservice@dnr.state.md.us

The Maryland Fishing Guide is a publication of Maryland's Department of Natural Resources, Fisheries Service. Political advocacy ads, ads promoting alcohol or tobacco and ads of a sexual nature will not be accepted. The Maryland Department of Natural Resources Fisheries Service is not responsible for advertising claims contained herein. The Department disclaims any liability regarding product pricing, claims, descriptions, availability, or condition. No warranty is expressed or implied concerning product errors, omissions or misprints.

This publication is intended as a guide only. Regulations are subject to change. It is the angler's responsibility to know and abide by all current regulations and laws. For state laws and regulations, see the Natural Resources Article of the Annotated Code of Maryland and the Code of Maryland Regulations, Title 08. Maryland laws and regulations can be found at the following web sites:

- Laws: www.lexisnexis.com/hottopics/mdcode/
- Regulations: www.dsd.state.md.us/comar

Stay up-to-date with regulatory proposals and other important DNR Fisheries topics by subscribing to the DNR Fisheries email list at www.dnr.state.md.us/fisheries/emailcontact.asp.

Follow DNR Fisheries:

Twitter@MDDNRFISH Facebook.com/MDDNRFisheriesService

The facilities of the Department of Natural Resources are available to all without regard to race, color, religion, sex, sexual orientation, age, national origin, or physical or mental disability. Accommodations for individuals with disabilities will be provided upon request. This document is available in alternative format upon request from a qualified individual with a disability.



About this Guide

This high-quality regulation guide is offered to you by the Maryland Department of Natural Resources through its unique partnership with J.F. Griffin Publishing, LLC.

J.F. Griffin is an award winning publishing house that specializes in producing state fish & wildlife regulation books.J.F. Griffin supports the Maryland Department of Natural Resources's staff in the design, layout and editing of the guides. They also manage the marketing and sales of advertising to appropriate businesses within the book.

The revenue generated through ad sales significantly lowers production costs and generates savings. These savings translate into additional funds for other important fisheries programs!

If you have any feedback or are interested in advertising, please contact us at 413.884.1001 or online at www.JFGriffin.com

Graphic Design:

Jon Gulley, Evelyn Haddad, Erin Murphy, Chris Sobolowski

Cover Photo: Largemouth Bass (istockphoto.com)




430 Main St. Suite 5 | Williamstown, MA 01267

NOW available online in a new Digital Edition!

- > Fully searchable
- Live hyperlinks to expanded content
- > Email pages
- > One-click printing

eRegulations.com/MD/fishing







John R. Griffin and Martin O'Malley

Dear Anglers,

Maryland is blessed with boundless fishing opportunities, from the coldwater trout streams and lakes of Western Maryland to the world class tuna and billfish fisheries of the Atlantic Ocean. In between, our State boasts blue ribbon bass fishing in the Potomac River, the Upper Bay and Eastern Shore as well as abundant panfishing in community ponds.

Each year, nearly 90 percent of the Atlantic striped bass population returns to our portion of the Chesapeake Bay to spawn and grow. The blue crab defines what it means to be a Marylander, whether in the form of a plump crab cake or a silhouetted crabber working a trotline on a foggy summer morning. We have much to be thankful for.

Along with such bountiful outdoor opportunities comes the responsibility to conserve, protect, enhance and share our natural resources. Fortunately, Maryland's biologists, technicians and managers are working together with public advisory commissions and our colleges and universities to guide fisheries management. Still, our most ardent and effective conservationists and mentors are you, the anglers. Even as Department of Natural Resources professionals serve to safeguard and enhance our fishing assets, our anglers must also remain committed to passing on the passion for fishing and stewardship to the next generation. Fulfilling this role can be as simple and enjoyable as taking a child fishing, to ensure, we are responsible keepers of the future by being active in the present.

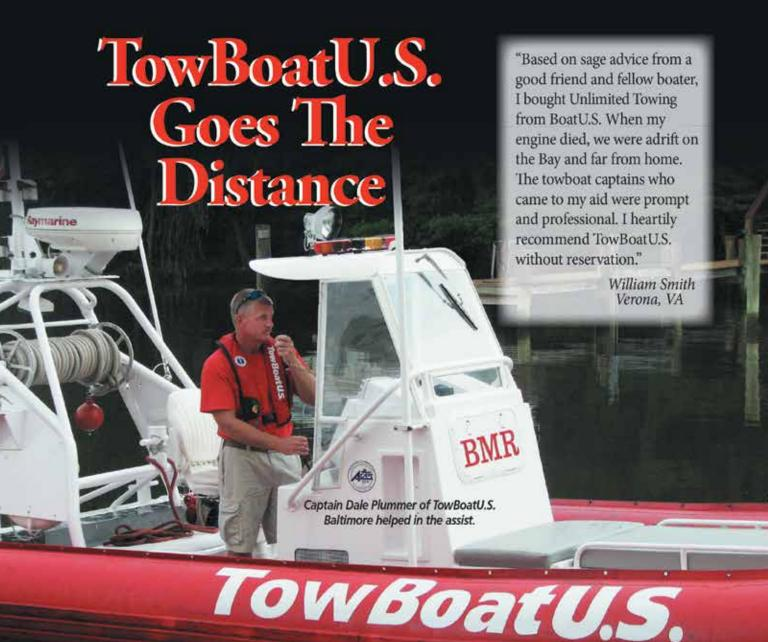
Thank you for your commitment and for being a part of Maryland's great fishing tradition.

Sincerely,

Martin O'Malley Governor of Maryland

John R. Griffin,

Secretary of the Maryland Department of Natural Resources



Fourth of July was a busy day on the Bay for TowBoatU.S. when BoatU.S. Member William Smith broke down on the Eastern shore. Two of our companies, TowBoatU.S. Baltimore and TowBoatU.S. Annapolis, helped tow him over 20 miles back to his dock. Because he had purchased Unlimited Towing for \$149, his wallet stayed in his pocket and he paid nothing for the tow.

The captains of the TowBoatU.S. fleet are standing by for breakdowns, jump starts and soft ungroundings — ready to assist when you need it most.

To Join, Call 800-888-4869 or BoatUS.com/towing





FREE BoatU.S. Towing App!

WHAT'S NEW FOR 2013

Black bass tournament directors must obtain permits prior to conducting fishing tournaments in certain instances. See Bass Section for details.

Spanish mackerel must be landed with the head and fins intact in accordance with new Atlantic States Marine Fisheries Commission rules

Lion's Park Pond in Allegany County and **Avalon Pond** (Lost Lake) in Baltimore County are no longer limited to anglers under 16 years of age, 65 years of age or older, or who are blind. These waters are now Put-and-Take Trout Fishing areas with access for anglers of all ages. However, local restrictions on these areas may apply at the discretion of the local governing authority.

New lobster regulations require the mandatory V-notching and release of egg-bearing female lobsters. Lobsters may not be landed from February 1 through March 31. For more information, please see Coastal Bay & Atlantic Ocean table, page 19.

Catoctin Creek in Frederick County within the boundaries of Catoctin Creek Park has been designated as a Delayed Harvest Trout Fishing Area.

Governor Bridge Natural Area Pond in Prince George's County is now a limited harvest area.

New state records going into 2013 include blueline tilefish (20 lbs.), snowy grouper (66 lbs.), Chesapeake Bay Division sheepshead (13 lbs. 5 oz.), tautog (23 lbs.), scalloped hammerhead shark (266 lbs.) and blue catfish (84 lbs.).

The red drum Catch & Release Angler Award minimum size is now 36 inches.

The new snowy grouper Angler Award minimum size is 32 inches.

The white catfish Angler Award minimum length is 20 inches and the state record benchmark weight is seven pounds.

The redbreast sunfish Angler Award minimum length is now 8 inches, and the minimum weight benchmark for a state record is 14 ounces.

FISH CONSUMPTION GUIDELINES

Fish are recommended as part of a healthy and balanced diet. Most fish are safe to eat, but some have levels of contaminants which may be harmful.

The Maryland Department of the Environment (MDE) monitors Maryland fish and provides consumption advisories with recommended limits about how often certain fish should be eaten to minimize health risks. These advisories are intended for people like sport fishermen who eat Maryland fish on a regular basis.

MDE analyzes fish for two contaminants which can pose health risks and are known to accumulate in fish: PCBs and methylmercury. The information included in MDE consumption advisories is of particular importance for women and children because of the potential harmful effect of these contaminants on developing brains.

To see fish consumption advisories and other information which will help you make the best choices about what fish you eat and how often to eat them, visit www.mde.state.md.us/programs/Marylander/CitizensInfoCenterHome/Pages/citizensinfocenter/fishandshellfish/index.aspx or contact MDE at 410-537-3906.

www.OcFishing.com | 800.322.3065

OCEAN CITY'S FISHING HEADQUARTERS

If you're looking to fish while in Ocean City, look no further. The OC Fishing Center is home to over 20 charter boats accommodating budgets of all sizes. Transient and seasonal slips are always available there's no tidal surge or bridges to travel under.

Our marina boasts a swimming pool, bath house, laundry facility, bait, tackle and a well-stocked gift shop. We are within walking distance to outlet shopping and Ocean City's famous boardwalk.



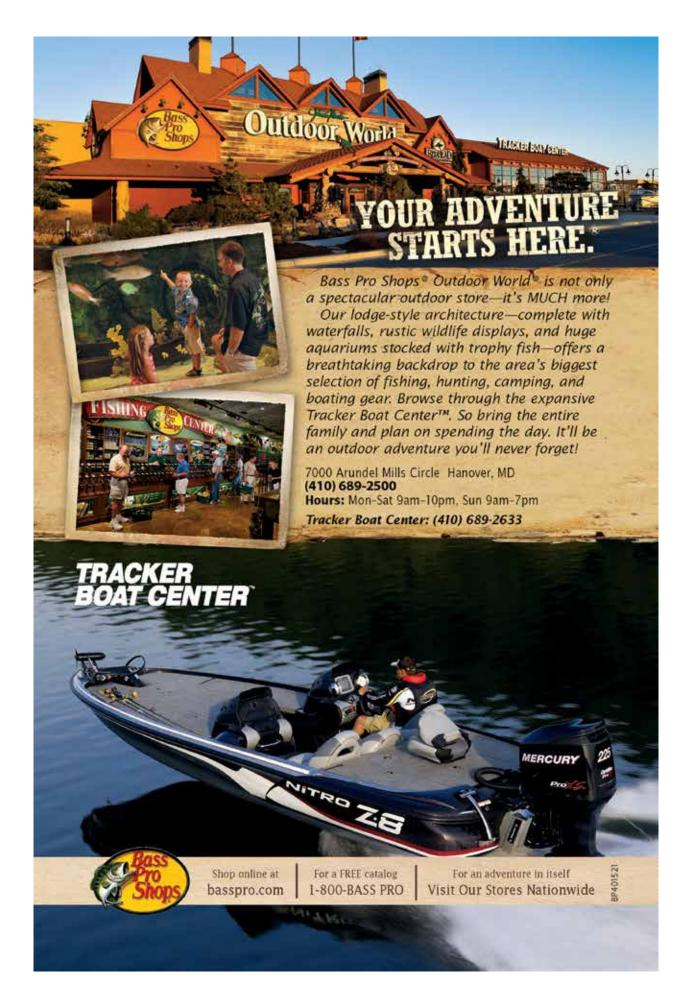


Marlin | Tuna | Mahi | Sharks | Rockfish | Flounder | And Morel









ADDRESSES & PHONE NUMBERS

Licensing & Registration Service Centers

- Fishing License Call Center 855-855-3906
- Annapolis Service Center 1804 West Street, Suite 300 Annapolis, MD 21401 Hours: M–F 8:30am–4:30pm 410-260-3220 866-344-8889 (toll free in Maryland)
- Central Maryland Service Center 2 S. Bond St., Suite 101 Bel Air, MD 21014 Hours: M–F 8:30am–4:30pm 410-836-4550 866-623-3187 (toll free in Maryland)
- Dundalk Service Center 7701 Wise Avenue Baltimore, MD 21222 Hours: M,W,F 8:30am-4:30pm 410-284-1654 866-535-8319 (toll free in Maryland)
- Eastern Maryland Service Center 201 Baptist St., #22 Salisbury, MD 21801 Hours: M–F 8:30am–4:30pm 410-713-3840 866-812-1678 (toll free in Maryland)
- East Central Maryland Service Center 120 Broadway Avenue Centreville, MD 21617 Hours: M–F 8:30am–4:30pm 410-819-4100 866-439-1708 (toll free in Maryland)
- Southern Maryland Service Center 6904 Hallowing Lane Prince Frederick, MD 20678 Hours: M-F 8:30am-4:30pm 410-535-3382 866-688-3823 (toll free in Maryland)
- Western Maryland Service Center 3 Pershing Street, Room 103 Cumberland, MD 21502 Hours: M–F 8:30am–4:30pm 301-777-2134 866-679-0906 (toll free in Maryland)

Natural Resources Police (NRP) Offices

24 Hour Natural Resources Emergency Assistance: 800-628-9944 or 410-260-8888

Use these phone numbers to report natural resources violations or ask questions on fisheries regulations.

All offices are open Mon-Fri, 8am-4pm.

- Somerset, Wicomico, and Worcester Counties 32144 Mt. Olive Rd., Salisbury, MD 21804.
- Caroline, Dorchester, Kent, Talbot, and Queen Anne's Counties
 3001 Starr Rd., Queen Anne, MD 21657.
- Anne Arundel and Prince George's Counties 1070 East College Parkway, Annapolis, MD 21409.
- Calvert, Charles, and St. Mary's Counties
 2160 Old Washington Road, Waldorf, MD 20601.
- Baltimore, Carroll, Cecil, Harford, Howard, and Montgomery Counties 3738 Gwynnbrook Ave., Owings Mills, MD 21117.
- Frederick and Washington Counties 2011 Monument Rd. Myersville, MD 21773.
- Allegany and Garrett Counties 11701 Mountain Rd. N.E., Flintstone, MD 21530.

DNR Fisheries Service Information

410-260-8325, 877-620-8367 ext.8325

Trout Stocking Information

800-688-3467, press 2

Emergencies on Boats

VHF-CH 16

CATCH A POACHER 24-HOUR HOTLINE

Poaching deprives the public of the opportunity to use and enjoy Maryland's natural resources. Preserving our natural resources for present and future enjoyment is everyone's responsibility.

Citizens who use the poaching hotline to supply Maryland Natural Resources Police with information leading to the arrest and conviction of a poacher will be eligible to receive cash rewards.

Please provide names, addresses, vehicle and boat descriptions and as much additional information as you can.

Your anonymity is guaranteed.

800-635-6124

Law Enforcement Division of the U.S. Fish and Wildlife Service 410-573-4514

Chesapeake Bay and Coastal Safety & Environmental 24 Hour Hotline 877-224-7229 (toll free in Maryland)

Fisheries Service Offices

Headquarters

Annapolis, 410-260-8325

Tidal

- Cooperative Oxford Lab Oxford, 410-226-0078
- Matapeake Work Center Stevensville, 410-643-6776
- Ocean City Work Center Ocean City, 410-213-1531

Nontida

- Albert Powell State Trout Hatchery Hagerstown, 301-791-4736
- Allegany and Garrett Counties Oakland, 301-334-8218
- Anne Arundel, Calvert, Charles, Prince George's, St. Mary's Counties Brandywine, 301-888-2423
- Baltimore, Carroll, Harford, Howard, Montgomery Counties Woodbine, 410-442-2080
- Caroline, Cecil, Dorchester, Kent, Queen Anne's, Somerset, Talbot, Wicomico, Worcester Counties Millington, 410-928-3604
- Frederick and Washington Counties Thurmont, 301-898-5443 or 9724

NATURAL RESOURCE POLICE CAREER OPPORTUNITIES

If you have what it takes and the desire to serve, we're interested in talking to you.

To begin your career as a Maryland Natural Resources Police officer, please contact Officer First Class Mance McCall at 866-430-0082, mmccall@dnr.state.md.us, or visit the Maryland Natural Resources Police Recruitment Facebook page.





On Beautiful Deep Creek Lake

Come in or shop online at billsoutdoorcenter.com

Area's #1 Fishing & Hunting Outfitter

Open April - October

Rods & Reels

Lures, Plastics, & Tackle

Electronics & Accessories

Live Bait, Licenses & Guide Service

Family Fishing Tours

20768 GARRETT HWY OAKLAND, MD 21550

info@billsoutdoorcenter.com 877-815-1574 OR 301-387-3474

LICENSES, STAMPS & SALTWATER ANGLER REGISTRATION

Term

Fishing licenses are valid from January 1 through December 31 of each calendar year.

2013 Licenses, Stamps, Fees & Registration

Resident Nontidal \$20.50 Resident 7-Day Nontidal \$7.50
Resident 1-Day Nontidai
Non-Resident Nontidal\$30.50*
Non-Resident 7-Day Nontidal \$7.50*
Non-Resident 3-Day Nontidal\$5.00*
*Or the same fee charged to visiting Maryland anglers by a non-resident's home state, whichever is higher.
Resident Trout Stamp\$5.00
Non-Resident Trout Stamp\$10.00

Resident Senior Consolidated Sport Fishing License \$5.00 (65 years or older in 2013)

Non-Resident 7-Day Chesapeake Bay & Coastal Sport Fishing License \$12.00 Consolidated Chesapeake Bay & Coastal Sport Boat License \$50.00

- 1. Passengers onboard licensed boats do not need a license. However, they must have a free Maryland Saltwater Angler registration (see below).
- 2. A Chesapeake Bay & Coastal Sport Fishing License is included for the boat owner who purchases this license. Fishing License Call Center: 855-855-3906.

Maryland Saltwater Angler Registration Free Online Registration

- 1. Unless individually licensed, a free registration is required for:
 - a) Passengers on boats with Consolidated Bay & Coastal Sport license
 - b) Anglers fishing in designated Free Fishing Areas
 - c) Waterfront property owners and family fishing on private property
 - d) Anglers in possession of a Virginia saltwater recreational fishing license
- 2. To register, go to www.dnr.maryland.gov/service or call the Fishing License Call Center 855-855-3906.

Penalties

The Department may suspend an individual's fishing license or privilege if that individual is convicted of, or pays a fine for, violating certain fishing laws. A full copy of suspendable fishing violations can be found in the Code of Maryland Regulations 08.02.13.05. To view this regulation, visit www.dsd.state.md.us/COMAR. Individuals who are suspended for violating fishing laws in Maryland may also be suspended in other states under the Interstate Wildlife Violator Compact.

Who Needs A Maryland License Or Trout Stamp?

A person who is 16 years of age or older may not fish the waters of Maryland without first obtaining a license. Some anglers are exempt from the license requirement — see License Exemption section.

A trout stamp is required for anyone 16 years of age or older to fish in a Special Catch-and-Return Trout Management Area or possess trout taken from nontidal waters.

How Do I know Whether I Need A Tidal Or Nontidal Maryland Fishing License?

To see whether the area you are fishing requires a nontidal or tidal fishing license, please see Tidal / Nontidal Dividing Lines section.

Who Needs A Maryland Saltwater Angler Registration?

Anglers fishing in the Atlantic Ocean, Coastal Bays, Chesapeake Bay or tidal tributaries must be licensed or registered with the state unless one of the following applies:

- You are under 16 years of age
- You are fishing from a licensed charter boat
- You are fishing on a free fishing day—the first two Saturdays in June and July 4
- You are fishing from a licensed commercial fishing pier
- You possess a valid commercial tidal fish license
- You possess a Potomac River Fisheries Commission recreational fishing license
 The National Oceanic and Atmospheric
 Administration (NOAA) created the National
 Saltwater Angler Registry in 2010. The angler registry is a survey tool to estimate recreational fishing catch in tidal waters. Maryland provides the required information to NOAA for Maryland licensed or registered anglers.

Complimentary Licenses

Any American veteran residing in Maryland who is 100% service-connected disabled or who is a former POW may apply for a free lifetime fishing license and trout stamp. Call 410-260-8325.

HELP SAVE MARYLAND'S ENDANGERED HELLBENDERS — PLEASE DO NOT KILL



The hellbender is a large, dark, aquatic salamander that can live for more than 30 years and grow to over two feet long. Hellbenders can bite, and their protective coating of slime makes them difficult to handle. If you catch a hellbender on your fishing line, cut the line as close to the hook as possible and let the animal go.

If you have seen or caught a hellbender, we would like to hear from you. Please call DNR's Wildlife and Heritage Service at 410-260-8540.

License Exemptions

Maryland Sport Fishing License Exemptions

General Exemptions—you may fish for finfish without a license if:

- You are under 16 years of age
- You are a resident of MD, on active duty with Armed Forces, on leave with official orders
- You fish on a free fishing day designated by DNR (first two Saturdays in June and July 4th)
- You fish a hook and line (rod and reel) from a public bridge or pier which has been designated by DNR as a free fishing area and have registered with the state. A list of areas is available at www.dnr.maryland.gov/fisheries.

Maryland Nontidal Sport Fishing License Exemptions

A person may fish for finfish without a license in Maryland's nontidal waters if the person is:

- A veteran hospitalized in a veteran's hospital for a service connected disability (contact Fisheries Service for permit information).
- A patient under treatment by a state-approved mental health facility or an individual who attends or resides in a state-approved health and mental hygiene facility. (Contact Fisheries Service for permit information).
- A caregiver, family member or designee of a mental health care facility or private group home, and is caring for a patient who is under treatment by a state-approved mental health facility (Contact Fisheries Service for more information).
- An owner or tenant, their spouse, children
 or the spouses of their children residing
 on the property and fishing from the property's riparian shoreline. Anglers should
 confirm riparian ownership before fishing
 as some impoundments and waterways
 are surrounded by buffers; in these areas,
 there are no riparian shoreline owners and
 fishing licenses are required. Anglers with
 riparian shorelines must comply with all
 fishing laws and regulations.

Trout Stamp Exemptions

A trout stamp is not required for possession of trout taken from privately owned lakes and ponds or licensed fee fishing lakes and ponds stocked with trout artificially propagated by, or purchased from, persons licensed by the state to sell fish. Maryland residents holding valid Resident Senior Consolidated Sport Fishing or Lifetime Service Disabled Veteran or Former POW Licenses are not required to purchase a trout stamp. Call DNR Fisheries Service for information, 410-260-8325.

Maryland Tidal Sport Fishing License Exemptions

You may fish for finfish without a license in tidal waters of the state if you:

- Possess a valid commercial fishing license.
- Fish from private property as an owner or family member of an owner and have registered with the state.
- Are fishing from a licensed charter boat.
- Are registered with the state and are fishing from a boat with a Consolidated Bay & Coastal Sport Boat License.

Reciprocal Licenses

Virginia

- A resident of Virginia possessing a valid Virginia nontidal fishing license issued in that resident's name may fish in nontidal waters of the mainstem of the Potomac River opposite the shore of Virginia.
- A resident of Virginia possessing a valid Virginia saltwater fishing license issued in that resident's name may fish any portion of the tidal waters of Maryland, so long as they complete the Maryland Saltwater Angler Registration.
- A resident of Maryland possessing a valid Maryland Nontidal Sportfishing License issued in that person's name can fish from the Virginia banks of the Potomac River opposite the shore of Maryland without a Virginia fishing license.
- Residents of Maryland possessing a valid Maryland Chesapeake Bay & Coastal Sport Fishing License may fish in Virginia tidal saltwater, so long as they complete the Virginia Saltwater Angler Registration.

West Virginia

- A resident of West Virginia possessing a valid West Virginia fishing license issued in that resident's name may fish in nontidal waters of the Potomac River (mainstem only) opposite the shore of West Virginia, including the North Branch of the Potomac River and the Jennings Randolph Reservoir (opposite the shore of West Virginia).
- A resident of Maryland possessing a valid Maryland Nontidal Sportfishing License issued in that resident's name may fish the West Virginia banks of the Potomac River, including the North Branch of the Potomac River and the Jennings Randolph Reservoir, without a West Virginia fishing license.

Pennsylvania

 A resident of Pennsylvania possessing a valid Pennsylvania fishing license issued in that resident's name may fish in the portions of the



Conowingo and Youghiogheny Reservoirs lying within the boundaries of Maryland without a Maryland fishing license.

- A resident of Maryland possessing a valid Maryland Nontidal Sportfishing License issued in that resident's name may fish on the of the Conowingo and Youghiogheny reservoirs lying within the boundaries of Pennsylvania without a Pennsylvania fishing license.
- Reciprocal fishing privileges extend from waters edge to waters edge. It does not include tributaries or fishing from shore.
- The Maryland-Pennsylvania dividing line in the Conowingo Reservoir is from the Railroad Tunnel white marker in Cecil County to Michaels Run in Harford County.

Potomac River

- A holder of a Potomac River Fisheries Commission recreational fishing license may fish any portion of the tidal waters of Maryland.
- A holder of a valid Maryland Chesapeake Bay & Coastal Sport Fishing License may fish any portion of the main stem of the Potomac River downstream of the I-95 Woodrow Wilson Bridge.

GEAR RESTRICTIONS AND RULES ARE SUBJECT TO CHANGE

Please check with the Department's website for possible changes at www.dnr.maryland.gov/fisheries/regulations/proposedregulations.asp





RECREATIONAL CRABBING LICENSES

Term

Crabbing licenses are valid from April 1 through December 31 of each calendar year.

2013 Licenses & Fees

Maryland Resident\$5.0	00
Non-Resident \$10.0	00
Maryland Resident who possesses a Chesapeake Bay & Coastal Sport Fishing Licen or a Resident Senior Consolidated Sport Fishing License\$2.0	
Recreational Crab Boat License* \$15.0 Consolidated Chesapeake Bay Sport & Coastal Boat License* \$50.0	

An individual under 16 years of age may crab without a license in the Chesapeake Bay and its tributaries and is restricted to the same limits as an unlicensed crabber.

*One individual crabbing license is included for the individual who purchases this license.

Who Needs A Maryland Recreational Crabbing License?

Anyone who uses the following gear or takes the following quantity of crabs must possess a recreational crabbing license:

- Trotline—1200 feet of baited line maximum allowed. Floats must be the same size, color and shape
- 11 to 30 traps or rings or combination of traps and rings
- Up to 10 eel pots for own bait
- More than 2 dozen with a limit of 1 bushel of hard crabs
- More than 1 dozen with a limit of 2 dozen soft crabs or peelers

License Exemptions

A license is not required of anyone who uses only the following gear and takes the following quantity of crabs:

- 10 or fewer traps and rings or combination of traps and rings
- Dipnet
- Handlines
- No more than 2 dozen hard crabs
- No more than 1 dozen soft crabs or peelers

A license is not required for a private shoreline property owner or lessee.

A maximum of two crab pots per waterfront property may be used, regardless of the number of property owners or lessees.

A license is not required to recreationally harvest crabs in the Coastal Bays, tributaries and the Atlantic Ocean.

TAKE A CHILD CRABBING IN THE CHESAPEAKE BAY

An individual under 16 years of age may crab without a license in the Chesapeake Bay and its tributaries and is restricted to the same limits as an unlicensed crabber.



CHECK OUT OUR BEST SELLING PRODUCTS:

SPICE FAMILY OWNED & OPERATED SINCE 1945

J.O. #1 SEAFOOD SEASONING

J.O. #2 CRAB SEASONING

J.O. CREAM OF CRAB SOUP

J.O. MARYLAND CRAB SOUP

J.O. GOLDEN BATTER MIX

J.O. CRAB CAKE MIX











THAT'S BECAUSE CRAB HOUSES & RESTAURANTS HAVE BEEN USING J.O. SPICE IN THEIR KITCHENS & STEAM ROOMS SINCE 1945!

MORE THAN A SPICE COMPANY...



Specializing in Custom Blends, Private Labeling, Personalized Mallets, & More... USE CODE: FISH TO SAVE 10% ONLINE OR IN STORE.

SPORT FISHING REGULATIONS

Nontidal Sport Fishing

It is illegal

- 1. To use more than 3 rods at one time, except for ice fishing.
- 2. To use more than 2 hooks or 2 sets of hooks for each rod or line. Artificial lures or plugs with multiple hooks are considered 1 set of hooks.
- 3. To use more than 5 rods (hand held 9. Bush-bobs/bank poles: devices) or tip-ups for ice fishing.
- **4.** To cut a hole through the ice measuring more than 10 inches in any direction for the purpose of ice fishing.
- **5.** To take bait fish of any description from any Put-and-Take Fishing Areas or Special Trout Fisheries Management Area.
- **6.** To use a spear or spear gun:
 - a) Within 100 yards of any private or public swimming areas, scuba diver's flag, (other than that used by the spear fisherman), vessel in the water, or person without specific advance permission.
 - b) In Special Trout Management Areas, state-owned ponds and lakes or Put-and-Take Trout fishing areas.
 - c) To shoot any trout, walleye, striped bass, striped bass hybrid, northern pike, large and smallmouth bass, muskellunge or tiger muskie, with a spear gun or spear in the nontidal waters of the state.
- **7.** To use a trotline:
 - a) In nontidal waters anywhere except in the mainstems of the Potomac and Monocacy rivers.
 - b) In any waters during April, May and June and between 9 a.m. and 4 p.m. EDT any day.
 - c) Made of metallic material, or having more than 75 single hooks, or more than 300 feet long, or baited with scale bait.
 - d) To catch walleye, smallmouth bass or largemouth bass.
 - e) Not identified with a metal tag securely attached to it showing the name and address of the person operating it.
 - f) Anchored from one shore to the other.
 - LEAVE NO TRACE

Take your trash and that of others with you. Pack it in — pack it out. Do not dispose of unused bait on or near the water. Clean vour fish at home. Be considerate of others and their outdoor experience. Avoid impacting stream banks and lake shores.

- **8.** In Deer and Swan creeks in Harford County:
- a) For a person to catch or attempt to catch fish other than by hook and line, with line held in hand, attached to a pole or rod held in hand, or attended in a manner that the fish voluntarily takes bait or lure in its mouth.
- b) For a person to possess or use minnows for bait while fishing.
- - a) For anyone other than a resident to use bush-bobs or bank poles.
 - b) For residents to use more than 25 bush-bobs or bank poles, or any bush-bobs or bank poles having more than 1 hook to a pole or bob.
 - c) To use bush-bobs or bank poles except in the mainstems of the Potomac and Monocacy rivers within Carroll, Washington and Frederick Counties.
 - d) To use bush-bobs or bank poles between sunrise and sunset.
 - e) To use bush-bobs or bank poles on any streams stocked with trout.
 - f) To use a bush bob or bank pole baited with scale bait or live bait to catch suckers, catfish, carp, eels, gudgeons and every species of sunfish, including bluegills and rock bass, commonly known as redeye.
- **10.** Dip net:
 - a) For anyone other than a resident to use a dip net in the Susquehanna River in Cecil and Harford counties; anywhere in Allegany and Washington counties; and the Monocacy and Potomac rivers in Carroll and Frederick counties.
 - b) To use a dip net from April 16 to December 31 inclusive.
 - c) To use a dip net within 50 yards of the mouth of a tributary or the breast of any dam.
 - d) To use a dip net in trout-stocked nontidal waters of the state, any Put-and-Take Trout Fishing Area or Special Trout Fisheries Management Area (landing nets used to land fish are not considered dip nets.)
 - e) To use a dip net to fish for any trout species, walleye, striped bass, striped bass hybrid, northern pike, largemouth and smallmouth bass, muskellunge, or tiger muskie.
 - f) For anyone to use a baited dip net by attaching an attractant to the net material or frame.
- 11. For a non-resident:
 - a) To fish in nontidal waters of the state with nets of any description.

- However, non-residents may use a net commonly known as a landing net to land fish caught by hook and line.
- b) To gig at any time.
- 12. To use a gig to catch all trout species, frogs, walleye, striped bass, striped bass hybrid, northern pike, muskellunge, tiger muskie and largemouth and smallmouth bass.
- 13. To snag fish with hooks, except for snakeheads.
- **14.** To use a trap in nontidal waters.
- 15. To remove the head and tail of fish in possession while at the fishing location, except for snakeheads. The head and tail shall remain attached in such a manner as to permit identification of fish species and total length. A person may take snakehead fish from Maryland waters by any legal means provided that the head of the snakehead fish is immediately removed, or the body is gutted, or the gills are removed from both sides of the fish, or the fish is filleted upon capture.
- **16.** To disturb, take, destroy or possess the nest or eggs of a terrapin or snapping turtle.
- 17. For a person to catch snapping turtles from waters of the state by hook and line. trotline, bow and arrow, net, seine, fish pot, or other fishing rig, spear, gig or iron or any device capable of piercing any part of the turtle at any time.
- **18.** To use a bow and arrow:
 - a) To shoot or attempt to shoot any fish in a Put-and-Take Fishing Areas or Special Trout Fisheries Management Area.
 - b) To shoot or attempt to shoot any fish in state-controlled community ponds
 - c) To shoot all trout species, walleye, striped bass, striped bass hybrid, northern pike, muskellunge, tiger muskie and largemouth and smallmouth bass.
- 19. To trespass or fish any waters closed to the public for fishing by the Department.
- 20. To operate any vehicle on any lands owned or controlled by the Fisheries Service without written permission from the Service except on those roads, lanes or areas which are open to automobile traffic or which are specifically marked by the Service.
- 21. To camp on lands owned and controlled by the Fisheries Service except on designated sites or with written permission.
- 22. To swim in any state-controlled lake except in designated areas.
- 23. To cut any brush, trees or shrubbery on the C&O Canal National Historical Park unless authorized by the National Park Service of the federal government.

- 24. Battie Mixon Fishing Hole:
 - a) To fish in Battie Mixon Fishing Hole in Allegany County between one hour after sunset and one hour before sunrise.
 lished by the Department.
 To take or shoot carp, garfish, skate, bullfish, oyster toads, swelling toads (blow-
 - b) To use boats propelled by gasoline or diesel power on the waters of Battie Mixon Fishing Hole (electric motors only).
- **25.** To throw, dump, deposit, or cause to be thrown, dumped or deposited, any trash, junk or other refuse upon any of the waters of this state.
- **26.** To fish any streams or nontidal waters that contain trout between the hours of 10:00 p.m. and 5:30 a.m. (This does not apply to nontidal impoundments of five acres or more.)
- **27.** To cull trout.
- **28.** To use a seine:
 - a) That exceeds six feet in length or four feet in depth or ½ inch mesh to catch bait fish.
 - b) Within 50 yards of the mouth of any river or tributary or the base of a dam.
 - c) In state waters stocked with trout, any Put-and-Take Trout Fishing Area or Special Trout Fisheries Management Area.
- 29. Regarding crayfish in the Susquehanna River, Middle Potomac River, Monocacy River and Upper Potomac River basins, to:
 - a) Catch any species of crayfish unless the head is immediately removed behind the eyes upon capture.
 - b) Use any species of crayfish as bait unless the head is removed behind the eyes.
 - c) Possess any species of crayfish while fishing unless the head is removed behind the eyes.
 - d) Catch and possess a female crayfish with eggs attached to the underside of the abdomen.
- **30.** To buy, sell, or offer to buy any fish harvested from the nontidal waters of the state.
- **31.** To use a cast net in nontidal waters.
- **32.** To feed any wildlife in Fisheries Management Areas.
- **33.** To use waders or boots soled with felt or any other natural or synthetic porous material capable of absorbing liquid.

Tidal Sport Fishing

Chesapeake Bay & Tidal Tributaries and Atlantic Ocean, Coastal Bays & Tidal Tributaries

It Is Legal

1. Between June 15 and December 31 of each year, for an individual to take or shoot fish with a spear gun or spear,

- within specific seasons and limits established by the Department.
- 2. To take or shoot carp, garfish, skate, bull-fish, oyster toads, swelling toads (blow-fish), American eel, sea lamprey, stingrays or other ray fish with a spear gun or spear.
- **3.** To take or shoot carp, garfish, skate, bullfish, oyster toads, swelling toads (blowfish), sting rays or any other ray fish with a vertical bow and arrow (except crossbow).
- **4.** To use a seine up to 50 feet in length and 5 feet wide to obtain bait minnows.
- 5. To use a cast net by hand with a radius of 10 feet or less to catch baitfish in any tidal water of the Chesapeake Bay or its tributaries.
- **6.** To keep any size white perch if caught by hook and line.
- **7.** To use an "umbrella rig" that has no more than 2 hooks or 2 sets of hooks.
- To catch and release American shad, hickory shad, blueback herring or alewife herring.

It Is Illegal

- 1. To have in one's possession aboard any boat on the tidal waters of Maryland any striped bass cut up or filleted at any time. Striped bass must be landed whole.
- 2. To have in one's possession aboard any boat on the tidal waters of Maryland more than 15 cut up pounds of any fish upon which a size or weight limit is prescribed by law or regulations.
- 3. To use more than 2 hooks or 2 sets of hooks for each rod or line. Artificial lures or plugs with multiple hooks are considered 1 set of hooks. Sabiki rigs are not legal in Chesapeake Bay or in Chesapeake Bay tributaries. Multiple hook rigs including Sabiki rigs are allowed in the Atlantic Ocean.
- **4.** To use a dip net in the Susquehanna River above the mouth of Deer Creek except to land a fish caught by hook and line.
- **5.** To operate a boat within the area 400 yards below or 400 yards above the Conowingo Dam.
- **6.** To take or have in one's possession American shad, hickory shad, blueback herring, alewife herring, Atlantic sturgeon, or shortnose sturgeon.
- **7.** To use waders or boots soled with felt or any other natural or synthetic porous material capable of absorbing liquid.
- **8.** To intentionally snag any fish other than: carp, garfish, skate, bullfish, oyster toads, swelling toads, sting rays, or any other ray fish.

General Definitions

Artificial Fly

A lure constructed by winding natural or synthetic material such as feathers, fur, hair, tinsel, thread, fiber, wire, plastic, cork, or rubber on or about the hook, and designed to be cast by means of a fly rod.

Artificial Lure

Following is a partial list of items considered artificial lures: spinners, spoons, plugs and molded facsimiles of worms, insects and fish. For the purposes of these regulations, artificial flies and streamers are considered to be artificial lures.

Bait

Any item that emits an odor or scent such as worms, minnows, crayfish, insects, doughballs, corn, cheese, bread, meat and marshmallows. The addition of any scent to an artificial lure or fly to make it smell like bait, makes it bait.

Circle Hook

Means non-offset hook with the point turned perpendicularly back to the shank. Circle hooks used in bait fisheries should be non-offset. That is, if the hook is laid on a flat surface, all parts of the hook lie flat on the surface.

Cull

After being in possession of a fish, to discard or exchange that fish to possess another fish of the same species.

In Aggregate

A catch of related fish species counted together.

Possession

Refers to any condition where a fish cannot freely swim away.

Stinger Hook

Means any hook which trails another hook, either by direct physical attachment to the lead hook or by a connective device such as a swivel or chain, and is part of the same bait or lure.

Trolling

Means the method of angling in which fish are attracted to a lure or bait being trailed from a boat which is being moved by mechanical power.



SEASONS, MINIMUM SIZES, DAILY CREEL & POSSESSION LIMITS

The following tables summarize rules governing the harvest and possession of fish species that anglers commonly catch in Maryland. This is an abridged summary and does not include all regulated species. Full information and updates are available at: www.dnr.maryland.gov/fisheries/regulations/regindex.asp.

NONTIDAL HOOK & LINE					
SPECIES	MINIMUM SIZE LIMITS	CLOSED SEASON	CREEL LIMIT	REMARKS	
AMERICAN EEL	6 inches		Daily – 25 Possession – 25	Eels may not be taken by gig in any Put-and-Take Trout Fishing Areas or Special Trout Fisheries Management Area.	
BAITFISH (Including madtoms)			Daily – 35 in aggregate Possession – 35 in aggregate	The state of the s	
BASS (largemouth & smallmouth)	12 inches or as provided for by special regulations.	March 1– June 15	Daily – 5 in aggregate Possession – 10 in aggregate	Catch & Release is permitted at all times.	
BIVALVE/SHELLFISH (mussels & clams)		No Open Season			
CARP	None		Daily – 15 Possession – 30		
CHAIN PICKEREL	14 inches		Daily – 5 Possession – 5		
CHANNEL CATFISH	None		Daily – 5 Possession – 10		
CRAPPIE	None		Daily – 15 Possession – 30		
HERRING (alewife & blueback)		No Open Season			
MUSKELLUNGE & TIGER MUSKIE	36 inches		Daily – 1 Possession – 1		
NORTHERN PIKE	30 inches		Daily – 2 Possession – 2		
SHAD (American/white & hickory)		No Open Season		Catch & Release is permitted.	
STRIPED BASS (rockfish & hybrid striped bass)	18 inches		2 striped bass/striped bass hybrid per day, only one of which may be over 30 inches.	Striped bass and hybrid striped bass in nontidal waters may be taken only from Liberty Reservoir, Piney Run Reservoir, Triadelphia Reservoir, Conowingo Reservoir, Broadford Lake, Jennings Randolph Reservoir and Rocky Gorge Reservoir. See table footer for contact information.	
SUCKERS	None		Daily – 30 Possession – 60		
SUNFISH, including bluegills & rock bass (commonly known as red eye or goggle-eye)	None		Daily – 15 in aggregate Possession – 30 in aggregate		
TROUT – statewide (all species of trout)	None — Except as provided in special trout management area regulations.	Open Year Round – Except as provided in special trout management area regulations.	Daily – 2 in aggregate Possession – 2 in aggregate — Except as provided in special trout management area regulations.		
TROUT – Put-and-Take Areas (all species of trout)	None		Daily – 5 in aggregate Possession – 5 in aggregate	See Put-and-Take section for specific requirements.	
WALLEYE	Minimum Size: 15 inches year round, and during January 1–April 15 the minimum size is 15 inches with a maximum size of 20 inches, in the Potomac River mainstem approximately 0.5 miles upriver from Chain Bridge to the spillway in Cumberland.	There is no closed season for Walleye, except on Deep Creek Lake and the Youghiogheny River downstream of the Route 42 bridge from March 1-April 15			
WHITE PERCH	None		None Daily – 10		
YELLOW PERCH – statewide except	9 inches		Possession – 10	The possession of yellow perch eggs requires prior	
as noted	Deep Creek Lake None		Daily – 10 Possession – 20	authorization from DNR.	
Special Closures:	Nontidal lakes and ponds None		None		

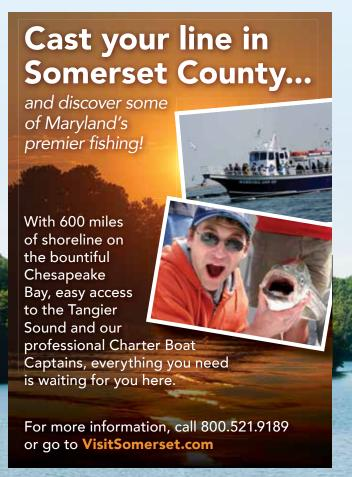
Special Closures:

- 1. Magothy River from the base of Lake Waterford Dam downstream for 3,300 feet is closed to all fishing during February, March, and April.
- 2. Severn River and Severn Run from the Route 3 Bridge downstream for 2,400 feet during February, March, and April.

Contact Information for Restricted Areas: **Baltimore City Reservoirs** — For Prettyboy and Liberty (boat permits required) information, rules, and regulations, call Watershed Control Division 410-795-6150 or Loch Raven Fishing Center 410-887-7692. **Washington Suburban Sanitary Commission Lakes** — Triadelphia and Rocky Gorge fishing by permit only. For permits, rules and regulations call the information center at Brighton Dam 301-774-9124.

ĺ				
			١	ı
	3			
	Ę			
			ś	ť
			ä	
i	è		a	
		1	ı	
ľ				
	C	נ		
	7	i		
	ċ	í		
	Ę	-		

	SPECIAL FISHING AREA — YOUGHIOGHENY RESERVOIR					
	SPECIES	MINIMUM SIZE LIMITS		SEASON	CREEL LIMIT	REMARKS
	AMERICAN EEL (as bait fish)	8 inche	es	Open Year Round	50 per day	
	BAIT FISH, FISH BAIT (except mud bugs)	None		Open Year Round	50 in aggregate per day	
		Open Season	15 inches	Jan. 1 through the day before opening day of regular trout season and Nov. 1–Dec. 31	4 in aggregate per day	
	BASS – largemouth, smallmouth & spotted	No Harvest S	Season	The opening day of regular trout season through the first Friday after June 11.	None	Catch and immediate release only, no tournaments permitted.
		Summer/ Early Fall Season	12 inches	The first Saturday after June 11–0ct. 31	6 in aggregate per day	
	GIZZARD SHAD	None		Open Year Round	50 in aggregate per day	
	MUD BUGS (dragonfly nymphs)	None		Open Year Round	Unlimited if taken from lakes, ponds, swamps and adjacent areas. 50 per day if taken from rivers and streams.	
	MUSKELLUNGE & TIGER MUSKIE	40 inch	es	Open Year Round	1 in aggregate per day	
	NORTHERN PIKE	24 inch	es	Open Year Round	2 per day	
	PADDLEFISH			Closed Year Round		
	PICKEREL	18 inch	es	Open Year Round	4 per day	
	SAUGER	12 inch	es	Jan. 1-March 14 and the first Saturday in May through Dec. 31.	6 per day	
	STRIPED BASS & HYBRID STRIPED BASS	20 inch	es	Open Year Round	2 in aggregate per day	
)	SUNFISH, YELLOW PERCH, WHITE PERCH, CRAPPIES, CATFISH, ROCK BASS, SUCKERS, CARP & WHITE BASS	None		Open Year Round	50 in aggregate per day	
	TROUT & SALMON	Regular Season	7 inches	8 a.m. the first Saturday after April 11 to midnight Labor Day.	5 in aggregate per day	
	(all species)	Extended Season	7 inches	Jan. 1 through the last day of February, and the day after Labor Day through Dec. 31.	3 in aggregate per day	
	WALLEYE	15 inch	es	Jan. 1-March 14 and the first Saturday in May through Dec. 31.	6 per day	





SEASONS, MINIMUM SIZES, DAILY CREEL & POSSESSION LIMITS

CHESAPEAKE BAY & ITS TIDAL TRIBUTARIES					
SPECIES	MINIMUM SIZE LIMITS	CLOSED SEASON	CREEL LIMIT	REMARKS	
BLACK DRUM	16 inches		Daily – 1 Daily boat limit – 6		
BLACK SEA BASS	Creel, minimum size and season to be announced — www.dnr.maryland.gov/fisheries				
BLUEFISH	8 inches		Daily - 10		
CATFISH	None				
CHAIN PICKEREL (pike)	14 inches	March 15 – April 30	Daily – 10		
CROAKER (hardhead)	9 inches		Daily – 25		
EELS	6 inches		Daily – 25		
SUMMER FLOUNDER (fluke)		Creel, minimum size and season www.dnr.maryland.go			
BASS (largemouth & smallmouth)	15 inches March 1–June 15				
	12 inches June 16 through last day in February		Daily – 5 in aggregate		
RED DRUM (channel bass or puppy drum)	18–27 inches		Daily – 1		
SPANISH MACKEREL	14 inches		Daily – 15	Must be landed with head and fins intact.	
SPOTTED SEATROUT	14 inches		Daily – 10		
STRIPED BASS				See Chesapeake Bay Striped Bass section — page 40	
WHITE PERCH	None if caught with hook & line; 8 inch minimum if caught with other gear				
WALLEYE	15 inches		Daily – 5		
WEAKFISH	13 inches		Daily – 1		
YELLOW PERCH	9 inches		Daily – 10		
The taking of American sha	ad. hickory shad. alewife herring, blueback	k herring, Atlantic sturgeon and shortnose	sturgeon is prohibited.		

The taking of American shad, hickory shad, alewife herring, blueback herring, Atlantic sturgeon and shortnose sturgeon is prohibited.

Areas Closed to Fishing — February, March and April:

- 1. Magothy River from Lake Waterford dam downstream for 3,300 feet.
- 2. Severn River and Severn Run from the Route 3 Bridge downstream for 2,400 feet.


HOW TO MEASURE A FISH


Size limits are generally based on the total length of a fish. The total length of a fish is the maximum length with the mouth closed and the tail pinched together measured from the snout to the tip of the tail. The best way to obtain this straight line measurement is to push the fish's snout against a vertical surface with the mouth closed and with the fish lying along a tape measure and then pinch the tail fin closed to determine the total length.

Fork length refers to the measured length from the snout of a fish to the end of the middle caudal fin rays. This is the measurement for determining the legal size of a shark.

The girth of a fish is best measured with a fabric ruler. Measuring the girth is helpful in trying to determine if you have a possible record fish, which is determined by total weight. By using the total length and girth of a fish in inches you can get a rough estimate of the weight in pounds with this formula —

((Girth in inches x Girth in inches) x Length in inches) / 800 = Approximate weight in pounds





COASTAL BAYS, COASTAL BAY TRIBUTARIES & ATLANTIC OCEAN				
SPECIES	MINIMUM SIZE LIMITS	CLOSED SEASON	CREEL LIMIT	REMARKS
AMERICAN EEL	6 inches		Daily – 25	
BLACK DRUM	16 inches		Daily – 1 Boat limit – 6	
BLACK SEA BASS	Creel, Minimum Size and Seasons to be announced.			
BLUEFISH	8 inches		Daily – 10	
CROAKER (hardhead)	9 inches		Daily – 25	
DOLPHIN (fish)	None		Daily – 10 Boat limit – 60	
SUMMER FLOUNDER (fluke)	Creel, Minimum Size and Seasons to be announced.			
GROUPER SPECIES	None		Daily – 1	
LOBSTER *Please see additional recreational lobster information below	3%–51⁄4 inches carapace length	Feb. 1–Mar. 31	100 lobster/person/day or 500 lobster/trip for a 5-day trip when using gear other than lobster traps.	Must be landed whole. Spearing is prohibited.
RED DRUM (channel bass or puppy drum)	18–27 inches		Daily – 1	
SCUP (porgy)	8 inches		Daily – 50	See www.dnr.state.md.us/fisheries/ regulations/regindex.asp for a list of species.
SNAPPER COMPLEX SPECIES	None		Daily – 20 in aggregate	Snapper complex species list — www.dnr.state.md.us/ fisheries/regulations/regindex.asp
SPANISH MACKEREL	14 inches		Daily – 15	
SPOTTED SEATROUT	14 inches		Daily – 10	
STRIPED BASS (rockfish)	28 inches		Daily – 2	Striped bass may not be caught, harassed or possessed in the Exclusive Economic Zone (EEZ), which stretches from three to 200 miles off the coast.
TAUTOG	16 inches	Nov. 27-Dec. 31	Jan. 1–May 15 and Nov. 1– Nov. 26, 4 per day May 16–Oct. 31, 2 per day	
TILEFISH SPECIES	None		Daily – 7 in aggregate	
WEAKFISH	13 inches		Daily – 1	
WAH00	None		Daily – 2	

The taking of American shad, hickory shad, alewife herring, blueback herring, Atlantic sturgeon and shortnose sturgeon is prohibited.

*Gear: A lobster trap shall have:

- A minimum of one rectangular escape vent which shall be a minimum of 2 inches by 5 ¾ inches; or
- A minimum of two circular escape vents which shall have a minimum diameter of 2 % inches

It is unlawful to catch, land, possess, sell, offer to sell, or transport any:

- · Lobster that is egg-bearing or from which eggs have been intentionally removed;
- Female lobster bearing a V-shaped notch which is:
 - A straight-sided triangular cut with or without setal hairs, at least 1/8 inch in depth and tapering to a sharp point
 in the flipper next to the right of the center flipper as viewed from the rear of the female lobster; or
 - Mutilated in a manner which could hide, obscure, or obliterate such a mark.

An individual who catches an egg bearing female lobster that measures 3% inches to 5% inches in length from the rear end of the eye socket along a line parallel to the center line of body shell (carapace) to the rear of the body shell shall:

- Mark the lobster to the right of the center flipper as viewed from the rear of the female lobster when the underside of the lobster is down with a v-shaped notch that:
 - Is made by means of a sharp bladed instrument;
 - Is at least 1/4 inch in length;
 - Is not greater than ½ inch in depth; and
 - Tapers to a sharp point; and
- Immediately release the lobster.



PRIVATE PROPERTY RIGHTS

We urge anglers to respect property rights and seek permission before attempting to park, fish or enter private property. The privilege of fishing and right of entry to private property is at the owner's discretion. Respect for landowners and their property helps to ensure continued fishing access. Poor behavior encourages landowners to post their property to prevent access. Remember that every angler pays for the improper actions of a few. Always be courteous and respectful.



PUT-AND-TAKE TROUT FISHING AREAS

The following restrictions apply to the areas listed:

- a) Season—areas are closed to all fishing from 10:00 p.m. of the first date, to 5:30 a.m. of the second date during the closure periods listed in the following schedule except as provided for by special regulation or where more restrictive fishing hours are posted.
- b) Creel Limit (all species of trout) in aggregate—5 Daily / 5 Possession.
- c) Minimum Size—no minimum size.

2013 Closure Schedule

- Closure 0—No Closure
- Closure 1—From the first Sunday after March 4 to the last Saturday in March.
- Closure 2—From Sunday to Saturday of the last full week of March.
- Closure 3—From the first Sunday after April 8 to the following Saturday.
- Closure 4—From the first Sunday after April 15 to the following Saturday.



Areas Subject to Provisions of this Section:

Allegany County
Battie Mixon Ponds0
Cotton Cove Pond in Glendening Recreational Complex at Frostburg2
Dans Mountain Pond0
Evitts Creek—mainstem upstream of Interstate Route 68
Evitts Creek Ponds0
Fifteen Mile Creek Watershed1, 4
Flintstone Creek Watershed1, 3
Georges Creek—mainstem from the upper extent of Town Park in Westernport upstream to Neff Run
Jennings Run—mainstem downstream of the confluence of North Jennings Run2, 3
Lake Habeeb (Rocky Gap Lake)0
Lions Park Pond, Frostburg (area subject to user restrictions by the City of Frostburg)0
North Branch Potomac River mainstem—from Allegany County line downstream to the upper Potomac River Commission Wastewater Treatment Plant discharge in Westernport0
North Jennings Run Watershed2, 3
Orchard Pond0
White Sulfur Pond0
Wills Creek—mainstem upstream of the US Army Corps of Engineers Flood Control Project at The Narrows above Cumberland
Anne Arundel County
Severn Run—mainstem upstream of Maryland Route 3
Baltimore County and Baltimore City

Avalon Pond (Lost Lake)0
Gunpowder Falls-mainstem from a red
post located 1.6 miles downstream of Corbett
Road downstream to the hiker/biker bridge
located approximately one mile downstream
of Phoenix Road; and from Cromwell Bridge
downstream to the Interstate Route 95
bridge 1, 4

Gwynn Oak Park Pond0
Gwynns Falls—mainstem below Maryland Route 140 0
Jones Falls—mainstem below Lake Roland0
Little Falls—mainstem from Wiseburg Road upstream to Valley Mill Road
Little Gunpowder Falls—mainstem from Jericho Road upstream to Route 165 1, 4
Patapsco River—mainstem from the B&C Viaduct upstream to Bloedes Dam 1, 3
Stansbury Park Pond0
Calvert
Calvert Cliffs Pond0

Hutchins Pond0

Caroline	
Tuckahoe	Creek0

Beaver Run-upstream of Maryland Route

Carroll County

91
Farm Museum Pond2
South Branch Patapsco River—mainstem from West Friendship Road (Howard County side) and Main Street (Carroll County side) at Sykesville downstream to its confluence with the North Branch Patapsco River
Piney Run—mainstem downstream from Arrington Road
Piney Run Reservoir0
Robert's Mill Pond0

Cecil County

Big Elk Creek—mainstem from the bridge
at Maryland Route 277 upstream to the
Pennsylvania state line1,4
Howards Pond
Principio Creek—mainstem upstream o
Maryland Route 7

Charles County

Hughesville Pond0
Myrtle Grove Wildlife Management area —
all ponds0
Wheatley Lake0

Frederick County

Cunningham Falls Lake0
Fishing Creek—mainstem upstream of Fishing Creek Reservoir including left fork (Steep Creek)
Frank Bentz Pond2
Friends Creek Watershed1, 4
Hamburg Pond2
Middle Creek—mainstem from the Maryland Route 17 bridge near the junction of Bittle Road upstream to the confluence of Spruce Run
Middletown Pond0
Owens Creek—mainstem from Raven Rock Road downstream to Roddy Road (catch & return only from June 1 through last day of February)1, 4

Rainbow Lake2 Urbana Lake0 Whiskey Springs Pond2 Woodsboro Community Pond0

Garrett County

Accident Pond
Bear Creek-Mainstem from the corner of
Fish Hatchery Road and Rabbit Hollow Road
downstream to the confluence with the
Youghiogheny River at Friendsville1, 3
Broadford Lake0
Deep Creek Lake0
$Herrington \ Creekmain stem1, 4$
Herrington Lake0
Jennings Randolph Lake0
Little Youghiogheny River—mainstem from
Maryland Route 219 downstream to the
Youghiogheny River

TROUT STOCKING **SCHEDULE AND MAPS**

Trout stocking schedule and maps are available at www.dnr.maryland. gov/fisheries/stocking



or by calling 800-688-3467, press 2.

Mill Run—mainstem downstream of uppermost bridge on Mill Run Road
North Branch Potomac River mainstem—from Jennings Randolph Lake upstream approximately 6 miles to the lower boundary of Potomac State Forest; from the uppermost boundary of Potomac State Forest at Wallman upstream approximately 8.5 miles to a bridge at Old Wilson Road; from a red post located approximately 100 yards above the upstream concrete abutments at Barnum, West Virginia, downstream to a red post located below a pool known as Blue Hole, approximately ½ mile upstream of Bench Mark 1110 on the Westernport U.S.G.S. Quadrangle, and from Piney Swamp Run downstream to the Allegany County line
Piney Reservoir
Savage River—mainstem from Savage Reservoir upstream to Poplar Lick
Harford County
Deer Creek—mainstem from 1 mile south of Rocks State Park upstream to the bridge at Maryland Route 23
Howard County
Centennial Lake0

Patuxent River—mainstem from base of Rocky Gorge Reservoir Dam in Laurel downstream to the B&O Railroad crossing 1, 3 South Branch Patapsco River—mainstem from West Friendship Road (Howard County side) and Main Street (Carroll County side) at Sykesville downstream to its confluence with the North Branch Patapsco River 1, 3
Montgomery County
Great Seneca Creek—from Maryland Route 28 upstream to Maryland Route 3551, 3 Izaak Walton Pond2
Lake Needwood0
Martin Luther King, Jr. Park Pond2
Northwest Branch Watershed – upstream of Maryland Route 410 to Norwood Road2
Pine Lake2
Prince George's County
Allen's Pond0
Cosca Lake0
Greenbelt Lake0
Lake Artemesia0
Laurel Lakes0
Melwood Pond0
Schoolhouse Pond0
Tucker Pond0
Washington County
Antietam Creek—mainstem from upstream boundary of Devil's Backbone Park to the mouth of Beaver Creek0
Beaver Creek—from the downstream side of the bridges on the private farm lane located below the Albert Powell State Trout Hatchery downstream to Black Rock Creek, and from Beaver Creek Road downstream to the confluence with Antietam Creek1, 3 Blairs Valley Lake

Foaming, Sticks to **Everything** GLUE GORILLA GLUE Bonds: Wood, Stone, Metal. Ceramic, Foam, Glass & More! Made in USA When nothing else works, Gorilla Glue does. Gorilla Glue's incredible foaming power expands 3-4 times

TOUGH

to penetrate the surface and create a strong, everlasting bond.



For the Toughest Jobs on Planet Earth®

> www.gorillatough.com ©2013 The Gorilla Glue Company

Dam downstream to the bridge crossing at Memorial Plaza Road0 **Worcester County**

Shad Landing Pond......0

Greenbrier Lake0 Indian Springs Pond2

Israel Creek0

Licking Creek Mainstem......1, 3

Sharpsburg Community Pond0

Beaverdam Creek—in Salisbury from Schumaker

Wicomico County

Lake Elkhorn0

SPECIAL MANAGEMENT AREAS — TROUT

Catch-and-Return Trout Fishing Areas — Limited to Artificial Fly Fishing

Areas:

- Big Hunting Creek, Frederick County —
 All waters of Big Hunting Creek and its tributaries within Cunningham Falls State Park
 and Catoctin Mountain Park except Owens
 Creek, Little Hunting Creek, Cunningham
 Falls Lake and Frank Bentz Pond.
- Beaver Creek, Washington County From the confluence with Black Rock Creek downstream approximately 1 mile to a red post located 0.1 mile above Beaver Creek Road.
- Patuxent River, Montgomery and Howard Counties — From red bank posts located on both sides of the river, approximately 400 yards below Brighton Dam downstream to Mink Hollow Road.

Restrictions:

- You may not possess trout while fishing in these areas.
- All caught trout must be immediately released and returned to the water.
- You may only fish with artificial flies and streamers constructed in a normal fashion using natural and/or synthetic materials, which may include feathers, fur, hair, tinsel, thread, fiber, plastic, cork, wire and rubber on a single hook with the components wound on or about the hook. Specifically prohibited are the use of molded replicas of insects, earthworms, fish eggs, fish or any invertebrate or vertebrate either singly or in combination with other materials, or other lures commonly described as spinners, spoons, or plugs made of metal, plastic, wood, rubber or similar substance or a combination of these.
- You may only use conventional fly fishing tackle, fly rods, fly reels, and fly line with a maximum of 18 feet of leader or monofilament line attached. Any method of angling when the fly is cast directly from the reel is prohibited. The use of spinning, spincast, and casting reels is prohibited.
- Except for artificial flies and streamers, you may not use or possess any natural bait, or live bait, or any device enhanced with a scent capable of catching fish in these areas.
- The open season is from January 1 through December 31.

Catch-and-Return Trout Fishing Areas — Limited to the Use of Artificial Lures

Areas:

- Patuxent River, Howard and Montgomery counties — The mainstem of the Patuxent River from the crossing of Maryland Route 97 upstream to the crossing of Maryland Route 27 and Cabin Branch from its confluence with the Patuxent River upstream to Hipsley Mill Road.
- Morgan Run, Carroll County—From bridge on London Bridges Road upstream to bridge on Maryland Route 97.
- Paint Branch and tributaries, Montgomery County—Upstream of Fairland Road.
- Gunpowder Falls, Baltimore County— Mainstem from Prettyboy Reservoir Dam downstream to Bluemount Road.
- North Branch Potomac River From an overhead cable and red bank post located approximately 510 yards below the Jennings Randolph Reservoir spillway downstream approximately one mile to a red post, located approximately 100 yards above the upstream concrete abutments at Barnum, West Virginia, and from a red post located below a pool known as Blue Hole, approximately ½ mile upstream of Bench Mark 1110 on the Westernport U.S.G.S. Quadrangle, downstream approximately 4 miles to the confluence of Piney Swamp Run.
- Youghiogheny River, Garrett County— Mainstem beginning at a red post approximately 100 yards upstream of the Deep Creek Lake tailrace and extending downstream 4 miles to the Sang Run Bridge.
- Little Hunting Creek, Frederick County —
 Mainstem from a red post located approximately 0.25 mile downstream of Route 806, upstream approximately 1 mile to the upper boundary of Cunningham Falls State Park Manor Area.

Restrictions:

- You may not possess trout while fishing in these areas.
- All caught trout must be immediately released and returned to the water.
- You may only use artificial lures, including artificial flies.
- The use or possession of any natural bait, live bait or any device enhanced with scent capable of catching fish is prohibited.
- The open season is from January 1 through December 31.

Trophy Trout Fishing Areas — Limited to the Use of Artificial Lures and Flies

Area: Savage River mainstem from the downstream side of the Rt.135 Bridge upstream for a distance of approximately 2.7 miles to the lower suspension bridge (Allegany Bridge).

Restrictions:

- You may fish only with artificial lures, including artificial flies.
- Treble hooks are prohibited.
- Artificial lures are restricted to single hooks with single hook points.
- Except for artificial lures and artificial flies, you may not possess or use any natural bait, live bait or any device enhanced with a scent capable of catching fish while fishing in this area.
- There is no closed season.
- Two fish creel limit for all species of trout combined.
- The possession limit is two fish.
- Minimum Sizes:
 - Brook trout 12 inches
 - Brown trout 18 inches
 - All other trout species no minimum size
- You may not have in possession any trout smaller than the minimum size limit in effect for this area.

Trophy Trout Fishing Areas — Limited to Use of Artificial Flies

Area: Savage River mainstem from the Savage River Reservoir Dam downstream to the lower suspension bridge (Allegany Bridge).

Restrictions:

- You may fish only with artificial flies and streamers.
- The use or possession of any natural bait, live bait, or any device enhanced with a scent capable of catching fish is prohibited in this area.
- You may fish only with conventional fly fishing tackle (fly rods, fly reels, and fly line with a maximum of 18 feet of leader or monofilament line attached). Any method of angling when the fly is cast directly from the reel is prohibited.
- The use of spinning, spincast, and casting reels is prohibited.
- There is no closed season.
- Two fish creel limit for all species of trout combined.
- The possession limit is two fish.
- Minimum Sizes:
- Brook trout 12 inches
- Brown trout —18 inches
- All other trout species no minimum size
- You may not possess any trout smaller than the minimum size limit in effect for this area.

Delayed Harvest Trout Fishing Areas

Group I Areas:

- Catoctin and Little Catoctin Creek, Frederick County —From U.S.Route 40 near its intersection with Maryland Route 17 within Doubs Meadow Park downstream to the lower park boundary near Myersville.
- Catoctin Creek, Frederick County Within the boundaries of Catoction Creek Park.
- Middle Patuxent River, Howard County From U.S.Route 29 downstream to Murray Hill Road.
- Town Creek mainstem, Allegany County — Within Green Ridge State Forest, from a red post located approximately ¾ mile downstream of the upper ford on Lower Town Creek Road, just south of the Wagner Road intersection, downstream to a red post located just upstream of the lower ford on Lower Town Creek Road (Mallory Place), and from a post located approximately ½ mile downstream of Maniford Road to a red post located approximately 1¾ miles downstream (Bull Ring Ranch).

Restrictions:

- From June 1 through September 30, the daily creel limit and possession limit is five trout (all species of trout combined), with no tackle restrictions.
- From October 1 through May 31, you:
 - May not have any trout in possession while fishing.
 - Must immediately release any trout caught to the water from which the trout was taken.
 - Anglers may not possess or use any natural bait, live bait, or any device enhanced with a scent capable of catching fish.

Group II Areas:

- Casselman River mainstem, Garrett County — From a boundary marked by two red posts on both stream banks located on the south side of the Interstate 68 eastbound bridge downstream to the Pennsylvania state line.
- North Branch Potomac River mainstem, Garrett County — From the lowermost boundary of the Potomac State Forest near Lostland Run to the uppermost boundary of the Potomac State Forest at Wallman.
- Youghiogheny River mainstem, Garrett County — Below Friendsville from a site located 50 yards downstream of Maple Street (at the confluence of Minnow Run) downstream 1.8 miles to the powerline crossing upstream of the Youghiogheny Reservoir.

Restrictions:

- From June 16 through September 30, the daily creel limit and possession limit is five trout (all species of trout combined), with no tackle restrictions.
- From October 1 through June 15 you:
 - May not have any trout in possession while fishing in these areas.
 - Must immediately release any trout caught to the water from which the trout was taken.
 - Anglers may not possess or use any natural bait, live bait, or any device enhanced with a scent capable of catching fish in these areas.

Put-and-Take / Catch-and-Return Trout Fishing Area

Area: Owens Creek, Frederick County — MainstemfromRavenRockRoaddownstream to Roddy Road.

Restrictions:

- From March 1 through May 31:
 - No bait, lure or tackle restrictions are in effect
 - Put-and-Take Trout Area regulations apply.
- From June 1 through the last day of February:
 - You may not possess trout in these areas, and
 - You may not possess or use any natural bait, live bait, or any device enhanced with a scent capable of catching fish in this area.

Zero Creel Limit Area — All Species of Trout

Area: North Branch of the Potomac River from the Upper Potomac River Commission Wastewater Treatment Plant discharge at Westernport downstream to the Route 956 bridge at Pinto.

Restrictions:

- No closed season.
- Zero creel and possession limits for all trout species.
- No tackle restrictions.

Zero Creel Limit Area — Brook Trout

Area: Savage River mainstem and tributaries upstream of the Savage River Reservoir dam, excluding the impoundments and Put-and-Take Trout Fishing Areas—Savage River Reservoir, Savage River from Savage River Reservoir upstream to Poplar Lick Run, and New Germany Lake.

Restrictions:

- No closed season.
- Zero creel and possession limits for brook trout.
- Two fish creel and possession limit for all other trout species combined.
- Fishing is restricted to the use of artificial flies and artificial lures.
- You may not use or possess natural or live bait, or any device enhanced with a scent capable of catching fish while fishing in these areas.



dnr.maryland.gov



Coastal Bays & Atlantic Ocean



Nontidal



Chesapeake Bay





14" minimum, creel 5 (nontidal); 10 (tidal)

Angler Award Size 24"

Chain Pickerel

Smallmouth Bass



12" minimum, creel 5** except 15" 3/1-6/15 Angler Award Tidal & Nontidal Size 20"



Black Crappie



No minimum size, creel 15 open year round Angler Award Size 15"

Channel Catfish No size limits. nontidal creel limit - 5; no tidal creel limit Angler Award Size 30"

Striped Bass (rockfish) See striped bass section for size, creel and season regulations Angler Award Nontidal Award Size 36" Angler Award Chesapeake & Coast Size 40"







Black Drum 16" minimum, creel 1 Angler Award Size 48'

Largemouth Bass 12" minimum*, creel 5** except 15" 3/1-6/15 Angler Award Size 21"

Walleye 15" minimum, (20" max from Jan. 1-April 15), creel 5 Angler Award Size 26"







Black Sea Bass Check website for updates Angler Award Size 20"

Muskellunge (36" minimum, creel 1 Angler Award Size 40"

No minimum size or limit if caught hook & line; 8" minimum if caught with any other gear Angler Award Size 13"







Brook Trout No minimum size*, creel 2* in aggregate Angler Award Size 12"

Northern Pike 30" minimum, creel 2 Angler Award Size 38"

Yellow Perch 9" minimum, creel 10 (tidal); no minimum size or creel in nontidal lakes except creel of 10 in Deep Ck. Lake. Angler Award Size 14'







Brown Trout No minimum size*, creel 2* in aggregate Angler Award Size 21"

Rainbow Trout No minimum size*; creel 2* in aggregate Angler Award Size 20"




For the most up-to-date Maryland fishing information: www.dnr.maryland.gov/fishinginmd

The Ultimate Sportsman's Knives "One cut and you're through" 9" Stiffie | 9" Flex | 7" Tapered Flex No Slip Grip Handles • 9" & 7" Teflon-Coated Razor Sharp Stainless Steel Blades · Blade Guard and Trigger Grip for Protection and Control

Go to www.bubbablade.com

for our online specials.



Areas:

Fishing Areas

- Jones Falls, Baltimore County Jones Falls and tributaries above Stevenson Road to their source.
- Laurel Run (Moscow), Allegany County.
- · Pangborn Pond, Washington County.
- Rising Sun Pond, Cecil County—Restrictions in effect from March 1 through May 15. On May 16, the area returns to limited harvest with no age restriction.
- Boonsboro Pond, Washington County —
 Behind Boonsboro Free Library off of
 MD Route 34.

Restrictions:

- Fishing is limited to anglers who are under 16 years old, 65 years and older, or blind.
- Put-and-Take Trout Fishing Area regulations apply in these areas.





Youth and Blind Fishing Areas

Areas:

- Carroll Creek, Frederick County—From a red post located 300 yards upstream of Baughmans Lane, downstream to the dam at College Avenue.
- George's Creek, Allegany County Within Town Park in Westernport.
- Glades Park Pond, Garrett County On Liberty Street in Oakland.
- Little Tonoloway Creek, Washington County — within Weidmeyer Park in Hancock.
- Little Antietam Creek, Washington County

 At Keedysville, from Coffman Farms

 Road downstream to Maryland Route 34.
- Parkview Pond, Garrett County Off Hershberger Lane in Grantsville

Restrictions:

- Limited to anglers who are under 16 years old or blind.
- Put-and-Take Trout Fishing Area regulations apply in these areas.

Limited Harvest Fishing Areas

Areas:

- Allens Pond, Prince George's County
- Bowie Town Center Pond, Prince George's County
- Cosca Lake, Prince George's County.
- Farm Museum Pond, Carroll County.
- Governor's Bridge Natural Area Pond, Prince George's County
- Greenbelt Lake, Prince George's County.
- Hughesville Pond, Charles County.
- Hutchins Pond, Calvert County.
- Lake Artemesia, Prince George's County.
- Merkle Wildlife Management Area, Prince George's County — All ponds located within the area boundaries
- Milltown Landing Pond, Prince George's County.
- Myrtle Grove Pond, Charles County.
- Pemberton Pond, Wicomico County.
- Rising Sun Pond, Cecil County Age restricted March 1 through May 15
- Roberts Field Pond, Carroll County.
- Robert's Mill Pond, Carroll County.
- South Germantown Park Pond, Montgomery County, in South Germantown Park.

- Tucker Pond, Prince George's County.
- Westminster Community Pond, Carroll County.

Restrictions:

- You may not possess more than 10 fish, only one of which can be a largemouth bass.
- If these areas are also on the put-and-take trout fishing list, as many as 5 fish of the 10 fish limit may be trout species.
- You may possess one largemouth bass per day not to exceed 15 inches in length.
- There is no minimum size for largemouth bass in these areas.

Impoundments Limited to Catch-and-Return Fishing

You may not possess any fish in these areas:

- Lake Hashawa, Carroll County.
- Upper John Owings Pond, Carroll County.
- Waterworks Park, Anne Arundel County
 City of Annapolis





Trophy Largemouth Bass and Smallmouth Bass Fishing Areas

Areas:

- Blairs Valley Lake, Washington County.
- Centennial Lake, Howard County.
- Chesapeake Ranch Estates, Calvert County
 All ponds
- Johnson Pond, Wicomico County.
- Leonard Mill Pond, Wicomico County.
- Little Seneca Lake, Montgomery County.
- Patuxent Naval Air Test Center, St. Mary's County — All ponds
- St. Mary's Lake, St. Mary's County Located on Maryland Route 5

HOW YOU CAN HELP

Please Be Responsible and Careful When Handling Fish That You Intend to Release.

BASIC FISH HANDLING TIPS

- 1. Don't hold your fish out of the water for more than 30 seconds.
- 2. When air temperature is greater than 85° F, reduce the time out of water.
- 3. Don't let your fish hit the ground or the boat deck. Hold them over the water in case they are dropped.
- 4. Use a soft landing net (rubber or small nylon mesh) or firmly hold the fish with a wet rag or glove while removing the hook.
- 5. Try reviving fish that do not appear lively by opening its mouth and pulling it forward to force water over the gills.

FISHING TECHNIQUES TO IMPROVE SURVIVAL

- 1. Use a non-offset circle hook when using bait to reduce the potential for injury to the fish.
- Use barbless hooks with artificial bait. Barbs can be pinched down with pliers or filed off.
- 3. Always have pliers, dehookers or hemostats handy for deeply hooked fish.
- 4. Leave hooks in fish that have swallowed them and cut the line as close to the mouth as possible.

Additional information is available at dnr.maryland.gov/fisheries/articles/catch_release.html.

Restrictions:

- You may possess no more than 5 bass (large-mouth and smallmouth bass combined) per day while fishing in these areas.
- None of these fish in possession can measure between 11 and 15 inches long.
- Only one of these fish in possession may be 15 inches or longer.

Catch-and-Return Bass Fishing Areas

Areas:

- Potomac River From Dam No. 2 (Seneca Breaks) upstream to the mouth of the Monocacy River.
- Monocacy River From the Potomac River upstream to Buckeystown Dam.
- North Branch Potomac River From the spillway in Cumberland upstream approximately 25 miles to U.S. Route 220 Bridge at Keyser, West Virginia.
- Patapsco River From Interstate 70 downstream to Maryland Route 144 (Frederick Road).
- Wheatley Lake, Charles County.

Restrictions:

- Possession of largemouth or smallmouth bass in these areas is illegal.
- You must immediately release any largemouth or smallmouth bass into the water where it was caught.

BLACK BASS TOURNAMENT PERMITS

A black bass tournament permit is required if all of the following conditions apply:

- The tournament has 10 or more boats participating.
- The tournament has a specific location where fish are weighed, measured, counted or otherwise entered.
- The tournament provides anglers an offer, reward or incentive for catching black bass.

Tournament catch data from these tournaments will be used to assess catch trends, estimate resource usage, and evaluate the value of black bass fishing to state and local economies. Detailed summaries of these data will be provided to registered tournament directors each year.

For tidal bass information and tournament registration, go to www.dnr.maryland.gov/fisheries/bass. The application deadline is either 15 days prior to the tournament if the contest will have between 10 and 50 boats. The deadline is 30 days prior for tournaments with 50 or more boats.



SPECIAL TIPS FOR BLACK BASS AND OTHER LIVE RELEASE TOURNAMENTS

- 1. Use an effective culling strategy that minimizes wounding the fish.
- 2. Wipe down live wells and transport tanks thoroughly before using them.
- 3. Remove dead fish from live wells and store in an ice chest.
- 4. Use ice and water exchanges to keep live well water temperatures within 5–7° F of ambient water temperature.
- 5. Perform partial water exchanges every 30 minutes for 3 to 5 minutes using good quality water.
- 6. Use an aerator and continuous recirculation to provide enough dissolved oxygen.
- 7. When transporting black bass by bag, be sure enough water is in the bag to cover the fish.

POTOMAC RIVER REGULATIONS & SAFETY TIPS



Regulations

A person aboard a vessel, raft or tube shall wear a U.S. Coast Guard Approved Type I, II, III or V personal flotation device (PFD) at all times while on the upper Potomac River and its tributaries, during the period beginning at 12:01 a.m. each November 15, and ending at 12 midnight each succeeding May 15. This regulation is in addition to class III, IV, and VI White Water Stream segment regulations which require PFDs to be worn.

Class III rapids (hazardous)

Dam # 3 to Knoxville Falls.

Class IV rapids (significant hazard to life)Great Falls (foot of falls) to Chain Bridge

Class VI rapids (extreme risk to life)

Great Falls area from the base of the aqueduct dam to a line from the foot of the main falls on the Virginia shoreline to the Maryland shoreline below Olmstead Island.

Safety Tips

ALWAYS wear an approved personal flotation device while on the Potomac.

Leave a float plan with someone at home describing where you are going, who you're with and when you expect to return. Know the weather predictions for the area.


REMEMBER the river currents are strong and unpredictable, especially after heavy rains. Wading should NOT be attempted when the river levels exceed the normal level.

River Flow Information

- Jennings Randolph Lake (North Branch Potomac) and Savage River Dam projected releases — 410-962-7687 or online: www. nab-wc.usace.army.mil/mapserver/index.html
- Potomac River flow at Hagerstown 301-223-6377
- Youghiogheny River white water release schedule—315-413-2823 or online: www.deepcreekhydro.com
- Susquehanna riverflow at Conowingo 888-457-4076
- Conowingo Dam spill hotline 877-457-2525
- U.S. Geological Survey flow information for all Maryland waters—http://md.water.usgs.gov







Embraced by miles of scenic Chesapeake Bay waterways, and graced with acres of pastoral rural landscape, Queen Anne's County offers a relaxing environment in which to find peace of mind. An ideal habitat for wildlife and waterfowl, this setting is the perfect spot for birdwatchers and sportsman alike.

Queen Anne's County invites you to the tranquility of Maryland's Eastern Shore. A great place to locate your business or just get away for the weekend!

Queen Anne's County Department of Economic Development & Tourism 425 Piney Narrows Road, Chester, MD p(410)604-2100 • f(410)604-2101 www.visitqueenannes.com



PUBLIC LAKES & PONDS

The use of boats or motors on ponds and lakes is subject to local restrictions. Consult with local authorities before making your trip. * Designates locations with boat ramp facilities.

ALLEGANY COUNTY			
PROPERTY	LOCATION	ACREAGE	
BATTIE MIXON FISHING HOLE	MD Route 51 at Oldtown	33	
COTTON COVE POND	Lion's Park Glendening Recreational Complex in Frostburg	1	
DAN'S MOUNTAIN POND	MD Route 36 two miles east of Lonaconing	1	
EVITTS CREEK COMMUNITY PONDS	I-68, Exit 46 four miles east of Cumberland	4	
LIONS PARK POND	Frostburg (subject to user restrictions by the city of Frostburg)	1	
ORCHARD POND	MD Route 51 Green Ridge State Forest	2	
* ROCKY GAP LAKE (LAKE HABEEB)	I-68, Exit 50 five miles northwest of Flintstone	243	
WHITE SULPHUR COMMUNITY POND	I-68, Exit 62 Green Ridge State Forest, 12 miles east of Flintstone	1	
ANNE ARU	NDEL COUNTY		
FRIENDSHIP PARK POND	Route 778, Friendship	1	
FRIENDSHIP POND	MD Route 170	1	
LAKE WATERFORD	Route 648 near Severna Park	11	
PATUXENT PONDS	Patuxent Road near Conoways	3.2	
WATERWORKS PARK	by permit only	1.5	
BALTIMORE COUNTY			
AVALON POND (LOST LAKE) GLEN ARTNEY AREA	within Patapsco Valley State Park, entrance on South St. off MD Rt.1	1	
GWYNBROOK COMMUNITY POND	off U.S. Route 140 near Owings Mills	1.3	
HILLCREST POND	MD Route 144 at Lansdowne	4	
LAKE ROLAND	MD Route 139 Baltimore	98.2	
* LIBERTY RESERVOIR	MD Route 26 near Ward's Chapel	3100	
* LOCH RAVEN RESERVOIR	MD Route 146; Dulaney Valley Road	2400	
* PRETTYBOY RESERVOIR	off MD Route 25 and U.S. Route 111, Beckleysville Road	1500	
CALVEI	RT COUNTY		
CALVERT CLIFFS PARK POND	Route 4, near Lusby	1	
HUTCHINS POND	off Mt. Harmony Road, off Route 2, near Sunderland	2.3	
CAROLI	NE COUNTY		
CHAMBERS LAKE	MD Route 306 in Federalsburg	6	
+ 01070000 1 7 1 4 1/7	U.O.D. I. 404 N. / D		

U.S. Route 404 east to Noble Road

CARROLL COUNTY			
PROPERTY	LOCATION off MD Route 27 within Random	ACREAGE	
BENNETT CERF POND	House Industrial Park	1	
FARM MUSEUM POND	west of MD Route 32 near Westminster	4.7	
LAKE HASHAWHA	off Rinehart Road	1	
* LIBERTY RESERVOIR	Route 26 near Wards Chapel	3100	
NORTH CARROLL COMMUNITY POND	MD Route 30 at Manchester	1.2	
* PINEY RUN RESERVOIR	MD Route 32 near Eldersburg	300	
ROBERT'S MILL POND	east of Taneytown, north of Route 140	2	
UPPER JOHN OWINGS	John Owings Road	0.5	
WESTMINSTER COMMUNITY POND	U.S. Route 140 at Westminster	1.3	
CECIL	COUNTY		
* CONOWINGO RESERVOIR	U.S. Route 1 at Conowingo	4000	
ELKTON COMMUNITY POND	MD Route 281 east of MD Route 213	1.3	
RISING SUN COMMUNITY POND	MD Route 273 in Rising Sun	1	
* STEMMERS LAKE	Stemmers Run Road at MD Route 282 — telephone 410-356-9272 for permission	90	
CHARLES COUNTY			
* GILBERT RUN PARK (WHEATLEY LAKE)	MD Route 6; east of Oliver's Shop	75	
HUGHESVILLE COMMUNITY POND	MD Route 5 at Hughesville	1	
* MYRTLE GROVE LAKE	MD Route 225 near Ripley	23	
DORCHES	STER COUNTY		
GALESTOWN LAKE	Galestown Road east of MD Route 313	15	
FREDER	ICK COUNTY		
BRUNSWICK COMMUNITY POND	U.S. Route 79 at Brunswick House Industrial Park	1	
* CUNNINGHAM FALLS LAKE	MD Route 77 west of Thurmont	42	
EMMITSBURG RESERVOIR (RAINBOW LAKE)	Hampton Valley Road near Emmitsburg	8	
FRANK BENTZ MEMORIAL POND	MD Route 77 west of Thurmont	2	
GAMBRILL'S COMMUNITY POND	U.S. Route 40 near Frederick	1	
LIBERTYTOWN COMMUNITY POND	MD Route 75 at Libertytown	1	
URBANA COMMUNITY POND	Dixon Road off Route 80 at Urbana	5	

* SMITHVILLE LAKE

GARRE	TT COUNTY	
PROPERTY	LOCATION	ACREAGE
ACCIDENT COMMUNITY POND	U.S. Route 219; Accident	1
* BROADFORD LAKE	MD Route 135 at Mt. Lake Park	230
* DEEP CREEK LAKE	U.S. Route 219, McHenry	3900
* HERRINGTON MANOR LAKE	U.S. Route 219 five miles north of Oakland	44
* NEW GERMANY LAKE	I-68, Exit 22 six miles south of Grantsville	10
PINEY RESERVOIR	U.S. Route 40 Alt. north on Piney Run Road east of Grantsville	18
PLEASANT VALLEY LAKE	MD Route 495 twelve miles south of Grantsville	18
* JENNINGS RANDOLPH LAKE	MD Route 135 south on Mt. Zion Road five miles from Kitzmiller on West Virginia Route 46	952
* SAVAGE RESERVOIR	MD Route 135 on Savage River Road	350
* YOUGHIOGHENY RESERVOIR	MD Route 42 two miles north of Friendsville	800
HARFO	RD COUNTY	
BYNUM RUN COMMUNITY POND	MD Route 22 at Bel Air	1.1
* CONOWINGO RESERVOIR	Broad Creek Landing and Glen Cove Marina — Darlington, MD	4000
CHURCHVILLE COMMUNITY POND	MD Route 155 at Glenville Road	1.5
DUBLIN DELL COMMUNITY POND	MD Route 136 in Dublin	1
FOREST BRANCH PARK	Joppatowne, Foster Branch Road	1
FOREST HILL COMMUNITY POND	MD Route 23 at Forest Hill	1.3
HOWAF	RD COUNTY	
* CENTENNIAL LAKE	Columbia	50
LAKE ELKHORN	Columbia	37
GUILFORD PARK POND	MD Route 32 off Interstate 95	0.5
LAKE KITTAMAQUNDI	Columbia	31
WILDE LAKE	Columbia	22
KENT	COUNTY	
MILLINGTON WILDLIFE MANAGEMENT PONDS (4)	Massey Delaware Line Road, east of Massey—telephone 410-928-3650 for permission	3.7
SASSAFRAS NRMA POND	Kennedyville	2
* URIEVILLE COMMUNITY LAKE	MD Route 213 north of Chestertown	35
MONTGON	MERY COUNTY	
CLOPPER LAKE	within Seneca State Park	90
* DUCKETT RESERVOIR	MD Route 198 and U.S. Route 29 Burtonsville	800
KINGS COMMUNITY POND	U.S. Route 355 and MD Route 121 Clarksburg	1
LAKE FRANK	MD Route 115 near Norbeck	54
LAKE NEEDWOOD	MD Route 115 near Norbeck	74
* LITTLE SENECA LAKE	near Boyds	505
MARTIN LUTHER KING, JR. PARK POND	1120 Jackson Road, Silver Spring	5
PINE LAKE	MD Route 97 near Wheaton	5
* TRIADELPHIA RESERVOIR	off MD Route 650 near Brighton	800

PRINCE GEO	DRGE'S COUNTY	
PROPERTY	LOCATION	ACREAGE
ALLENS POND	MD Route 197 near Bowie	10
BOWIE TOWN CENTER POND	off Mitchellville Road, Bowie	8
CEDARVILLE POND	off Cedarville Road in Cedarville State Forest	4
COSCA LAKE	Thrift Road south of Clinton	11
DUCK POND	U.S. Route 193 and Adelphi Road in University Hills Park	1
GREENBELT LAKE	off Crescent Road in Greenbelt Park	21
LAKE ARTEMESIA	Branchville Road, Berwyn Heights	38
LAUREL LAKE	Route 1 and Cherry Lane, Laurel	11
MELWOOD COMMUNITY POND	MD Route 223, Woodyard Road between MD Routes 4 and 5	1.3
MERKLE PONDS	Merkle Wildlife Sanctuary, off Fenno Road	2
MILLTOWN LANDING POND	Patuxent River Park, off Milltown Landing Road	1
SCHOOLHOUSE POND	across from County Administration Building in Upper Marlboro	4
TUCKER POND	Tucker Road near Oxon Hill	1.4
QUEEN AN	INE'S COUNTY	
* TUCKAHOE LAKE	Rt.404 east to Rt. 480 to Eveland Rd to Crouse Mill Rd.	43
* UNICORN LAKE	MD Route 313 south of Millington	45
* WYE MILLS COMMUNITY LAKE	MD Route 662 south of U.S. Route 50	50
ST. MAR	Y'S COUNTY	
* ST. MARY'S LAKE	MD Route 5, Calloway	250
WASHING	TON COUNTY	
* BIG POOL	I-70, exit 12 MD Route 56 east of Fort Frederick State Park	88
* BLAIRS VALLEY LAKE	Blairs Valley Road north from Clearspring	35
BROWNSVILLE COMMUNITY POND	MD Route 67 at Brownsville	1.2
* GREENBRIER LAKE	Greenbrier State Park, U.S. Route 40 near Hagerstown	42
INDIAN SPRINGS COMMUNITY POND	Mooresville Road eight miles west of Clear Spring	1.3
LITTLE POOL	off MD Route 615 east of Hancock	18
WICOMI	CO COUNTY	
* JOHNSONS LAKE	Isabella Street at U.S. Route 50 to Lake Street	108
* LEONARDS MILL LAKE	U.S Route 13 north of Salisbury	30
POWELLVILLE POND	MD Route 354 in Powellville	4
SHUMAKER LAKE	MD Route 12 in Salisbury	35
WORCES	TER COUNTY	
BIG MILLS LAKE	Big Mills Road west of MD Route 12	10
MOORE'S POND	U.S. Route 13 near Pocomoke City	2



TIDAL / NONTIDAL DIVIDING LINES

The following boundaries are designated as dividing lines for tidal and nontidal waters. These boundary lines are for the purpose of delineating those areas in which the nontidal fishing license or the Chesapeake Bay and Coastal Sport Fishing license is required. If you are fishing upstream of the location listed, nontidal fishing regulations apply. If you are fishing downstream of the location listed, tidal regulations apply.

Anne Arundel and Prince George's Counties

- Anacostia River
 - a) Northeast Branch Bridge at northbound lane of Alternate Route 1 Bladensburg Road
 - b) Northwest Branch Bridge at southbound lane of Rhode Island Avenue
- Furnace Branch Maryland Route 2
- Patuxent River
 - a) Mainstem: bridge on Maryland Route 214
 - b) Lyons Creek: Maryland Route 4
 - c) Stocketts Run: confluence with the river
 - d) Rock Run: confluence with the river e) Ferry Branch: confluence with the river
- Magothy River Catherine Avenue
- Marley Creek Maryland Route 10
- Severn River bridge on Maryland Route 3
- South River and its tributaries:
 - a) North River: Rutland Road
 - b) Bacon Ridge Branch: Chesterfield Road
 - c) Beards Creek: Maryland Route 214
 - d) Broad Creek: Harry S. Truman Parkway

Baltimore County

- Big Gunpowder Falls three-fourths of a mile south of Maryland Route 7, the Old Philadelphia Road at the B&O Railroad Bridge
- Little Gunpowder Falls three-fourths of a mile south of Maryland Route 7, the Old Philadelphia Road at the B&O Railroad Bridge
- Stansbury Park Pond Base of dam
- Stemmers Run Golden Ring Road Bridge

Baltimore and Howard Counties

• Patapsco River — B&O viaduct at Relay

Calvert County

- Battle Creek bridge about two miles east of Bowens (Sixes Road)
- Fishing Creek one and one-half miles upstream from the mouth of the creek at Chesapeake Beach
- Hall's Creek bridge on Maryland Route 4
- Hellen Creek Mill Branch Road, near Solomons
- Hunting Creek bridge on Maryland Route 263 about 100 yards west of Maryland Route 4
- Island Creek Ross Road, near Brooms Island
- Lyon's Creek bridge on Maryland Route 4

- Mills Creek Maryland Route 760
- Parkers Creek Maryland Route 765
- Plum Point Creek bridge on Maryland Route 263
- Quaker Swamp Maryland Routes 2/4
- St. Johns Creek Maryland Route 4
- St. Leonard's Creek Parran Road

Caroline County

- Chapel Branch Maryland Route 313 near Piney Grove Church
- Choptank River bypass on Maryland Route 313 on the outskirts of Greensboro
- Fowling Creek wooden bridge on Stratum Road about one mile below Maryland Route 16
- Hunting Creek Maryland Route 331
- Marshyhope Creek at its confluence with Faulkner Branch
- Mill Creek Maryland Route 16
- Tuckahoe Creek abandoned stone railroad bridge upstream of Maryland Route 404
- Watt's Creek bridge on American Legion Road

Cecil County

- Big Elk Creek Maryland Route 213
- Bohemia River Telegraph Road
- Happy Valley Branch confluence with Susquehanna River
- Little Elk Creek U.S. Route 40
- Mill Creek Old Elk Neck Road
- North East River Maryland Route 7
- Octoraro Creek bridge on U.S. Route 222
- Principio Creek Amtrak crossing below Maryland Route 7
- Rock Run confluence with the Susquehanna River

Charles, Montgomery and Prince George's Counties

- Henson Run bridge on Old Broad Creek Road
- Hoghole Run Maryland Route 6
- Mattawoman Creek bridge on Maryland Route 225
- Nanjemoy Creek and its tributaries:
 a) Mainstem: Maryland Route 6
 - b) Mill Run (Burgess Creek): Maryland Route 6
- c) Hill Top Fork: Maryland Route 6 d) Wards Run: Maryland Route 6
- Oxon Creek (Run) Maryland Route 210
- Patuxent River and its tributaries:

- a) Swanson Creek: Maryland Route 381
- b) Mataponi Creek: St. Thomas Church
- c) Spice Creek: Maryland Route 382, Croom Road
- d)Full Mill Branch: Maryland Route 382, Croom Road
- e) Black Swamp Creek: Maryland Route 382, Croom Road
- Piscataway Creek bridge on Maryland Route 224 (Livingston Road)
- Pomonkey Creek Fenwick Road
- Port Tobacco Creek bridge on Maryland
 Route 6
- Potomac River Little Falls at man-made dam
- Western Branch bridge on Maryland Route 4
- Wicomico River Allens Fresh, bridge on Maryland Route 234

Dorchester County

- Chicamicomico River U.S. Route 50
- Transquaking River dam at Higgins Mill Pond

Harford County

- Bynum Run Old Philadelphia Road Bridge on Maryland Route 7
- Deer Creek railroad bridge located at the mouth of Deer Creek
- Gray's Run CSX Railroad crossing upstream of U.S. Route 40
- James Run Old Philadelphia Road Bridge on Maryland Route 7
- Winter's Run dam located one half mile south of Maryland Route 7, the Old Philadelphia Road.

Kent and Queen Anne's Counties

- Chester River 500 yards upstream from the Pennsylvania Railroad Bridge at Millington at the point where the Cypress Branch empties into the Chester River
- Herring Branch Maryland Route 299
- Morgan Creek Wallis Road
- Red Lion Branch at its confluence with the Chester River
- Sassafras River Maryland Route 299
- Unicorn Branch U.S. Geological Survey weir just east of Maryland Route 313
- Wye East River Wye Mills Lake dam

St. Mary's County

- Budds Creek Maryland Route 234
- Chaptico Run Chaptico Bridge on Maryland Route 234
- Dynard Run Maryland Route 242
- Eastern Branch Maryland Route 5
- Gilbert Swamp Run Maryland Route 234
- Great Mills Run bridge on Maryland Route 5
- McIntosh Run Maryland Route 5
- Park Hall Run Maryland Route 5
- St. Clements Creek Maryland Route 234 bridge at town of Clements
- Tomakokin Creek Maryland Route 470
- Town Run bridge on Maryland Route 5

Susquehanna River

Conowingo Dam — at U.S. Route 1

Wicomico and Worcester Counties

- Beaverdam Creek dam just upstream of U.S. Route 13 (Business)
- Nassawango Creek Furnace Road
- Pocomoke River bridge on Whiton Crossing, three miles south of Powellville
- Wicomico River Isabella Street in Salisbury

MARYLAND VOLUNTEER ANGLER SURVEY

Help DNR characterize recreational catch and harvest by submitting data from your fishing trips through the Volunteer Angler Survey. You can help by providing data for:



Participation is easy! Visit our website: www.dnr.maryland.gov/fisheries/survey/





INVASIVE SPECIES

The introduction of invasive and non-native species can cause irreversible changes in the food web. They are typically long-lived, fast growing, opportunistic feeders. Invasive species can be a serious threat to our native and naturalized species. For information on invasive and non-native species and to see a list of species prohibited from transport, visit dnr.maryland.gov/invasives.

Snakehead



Please Catch and Kill Northern Snakeheads

The northern snakehead population is thriving in the Potomac River and its tributaries after being illegally introduced several years ago. It is against Maryland, Virginia, and Federal laws to possess, import, or transport live northern snakehead.

If you catch a snakehead and want to keep it, you must immediately kill the fish by removing its head, gutting it or removing its gill arches. The capture and possession of dead and dismembered snakeheads is not subject to any season, creel limit or size limit.

DNR asks anglers to report snakeheads caught outside of the Potomac River and its tributaries or upstream of Great Falls. Send catch information to fishingreports@dnr.state.md.us or call 410-260-8325 to help DNR track the range of the species.

Federal law prohibits the importation of live snakeheads to the U.S. or transport of live snakeheads across state lines without a permit from the U.S. Fish & Wildlife Service.


If you catch a northern snakehead with a blue tag, please report the tag number and the location, date and time of day where and when the fish was caught to the U.S. Fish & Wildlife Service at 800-448-8322.

Blue & Flathead Catfish

DNR asks anglers to remove and kill any blue and flathead catfish that they catch. Catch and release of these fish is discouraged, as they are invasive top predators and pose a serious long-term threat to our native species. In Maryland, it is illegal to transport live blue and flathead catfish for the purpose of introduction into another body of water. Violators can be fined up to \$1,000.

In January 2012, the Chesapeake Bay Program's Sustainable Fisheries Goal Implementation Team adopted a Chesapeake Bay Invasive Catfish Policy to reduce blue and flathead catfish populations, stem their spread, and mitigate impacts on native fish populations and ecosystems. MD DNR policy and regulations regarding blue and flathead catfish may change in 2013. For the latest information relating to blue and flathead catfish policy or regulatory changes, please visit www.dnr.state.md.us/invasives/index.asp.

To report illegal transport or unauthorized introductions of invasive species please contact the Natural Resources Police at 800-635-8124.



Chinese Mitten Crab



The first Chinese mitten crab documented in Chesapeake Bay was found in 2006 at the mouth of the Patapsco River. It migrates from nontidal rivers and tributaries to reproduce in salt water. Young crabs spend 2–5 years in nontidal tributaries and can extend up to 50 miles inland.

How to identify a mitten crab:

- Claws equal in size with white tips and hair. A crab without hair on the claws is likely not a mitten crab.
- Light brown to olive carapace up to four inches wide.
- This crab has eight sharp-tipped walking legs, but no swimming legs.

If you find a mitten crab, freeze or keep it on ice and call the Smithsonian Environmental Research Center (SERC) mitten crab hotline at 443-482-2222 or contact SERCMittenCrab@si.edu.

FISH IMPORTATION

It is illegal to introduce any fish species into Maryland waters except bait fish on a hook for angling.

This is to prevent the introduction of disease and the spread of fish that could compete with native species.

To import or stock fish in Maryland, suppliers must register with the Department and comply with Maryland fish health requirements to ensure that stocked fish do not impact resident fish.

A permit is required to stock fish into any Maryland waters, including private ponds. Contact customerservice@dnr. state.md.us or call 410-260-8325 for more information on registering and obtaining a permit.

Do not release aquarium fish to the wild, and never transfer fish from one area to another.



Non-native species can invasively colonize our waters and push out native species leading to negative impacts on water quality, fish habitat, and recreation.

Prevent the spread of harmful species:

REMOVE and dispose of aquatic plants, mud, and debris from your boat, motor, trailer and gear

before launching and after haul out.

DRAIN all water from live wells, bilge, bait buckets, coolers, and motor immediately after use.

DISPOSE of all unused bait far away from the water. Immediately remove the heads of crayfish

in the Upper and Middle Potomac and Susquehanna River Basin.

boat, motor, trailer, tackle, buckets and all gear, including SCUBA gear, with hot or high-pressure water.

DON'T STOCK fish in any waters. The importation, introduction and transport of aquatic

species are prohibited by law.

DON'T TRANSFER live fish from one area to another.

DON'T RELEASE aquarium fish into the wild

RINSE







BLUE CRABS — CHESAPEAKE BAY & ITS TIDAL TRIBUTARIES

Season

April 1 to December 15.

Harvest Restrictions

The recreational harvest of female hard crabs or peeler crabs is not permitted.

Time of Day

- Time restrictions in rivers, creeks and tributaries are:
 - April and October through Dec. 15— One half hour after sunrise to sunset.
 - May through September—One half hour before sunrise to sunset.
- Time of day restrictions in Chesapeake Bay are:
 - April and October through Dec. 15— One half hour after sunrise to 5:00 p.m.
 - May through September One half hour before sunrise to 5:00 p.m.
 - On private property, crabbing using crab pots, dip nets and handlines is permitted 24 hours a day, 7 days a week.
- It is illegal to set, place or fish crabbing gear prior to or after the prescribed time restrictions.

Day of Week

Day of week restrictions – no recreational crabbing is allowed on Wednesdays except:

- when using crab pots from private piers;
- when using handlines or dip nets; or
- during a week when a state or federal holiday falls on a Wednesday or Thursday.

Minimum Size Limits (measured from tip to tip of spikes)

- Male Hard Crab
 - April 1 to July 14 5 inches
 - July 15 to December 15 5¼ inches
- Male Peeler Crab
 - April 1 to July 14 31/4 inches
 - July 15 to December 15 3½ inches
- Soft Crab
 - April 1 to December 15 3½ inches

It is Illegal for a Recreational Crabber:

- To sell crabs.
- To possess an egg-bearing (sponge) crab or any female hard or peeler crab.
- To set or fish a trotline, collapsible trap or crab net ring within 100 feet of another individual's trotline.
- To fish crab pots which belong to another person.
- To set a trap or ring without a buoy bearing the name of the owner unless attached to a pier, wharf or boat.
- To harvest crabs while SCUBA diving.

Daily Creel/Possession Limits

HOENOE	DAILY CREEL / POSSESSION LIMIT			
LICENSE	HARD CRABS	PEELER OR SOFT CRABS <u>or</u> A combination of Peeler & Soft Crabs		
LICENSED INDIVIDUAL OR LICENSED BOAT	1 bushel	2 dozen		
UNLICENSED INDIVIDUAL	2 dozen	1 dozen		
LICENSED BOAT WITH ONE LICENSEE ON BOARD	1 bushel	2 dozen		
LICENSED BOAT WITH 2 OR MORE LICENSEES ON BOARD	2 bushels	2 dozen		
UNLICENSED BOAT WITH 2 OR MORE LICENSEES ON BOARD	2 bushels	2 dozen		
UNLICENSED BOAT WITH NO LICENSEES ON BOARD	4 dozen	1 dozen		

License = 1 Recreational Crabbing License; OR 1 Recreational Crab Boat License; OR 1 Consolidated Chesapeake Bay Sport & Coastal Boat License.

While using a seine, regardless of the number of individuals, the daily catch and possession limit is: 2 dozen hard crabs and 1 dozen peelers, soft crabs, or combination of peelers and soft crabs.

It is Legal for a Recreational Crabber without a License:

- To use any number of seines, dip nets, and handlines.
- To use no more than 10 or a combination of 10 collapsible crab traps and crab net rings per person.
- Regardless of the number of owners or lessees, to set a maximum of two crab pots at their property that:
 - Are marked with the owner's name and address: and
 - Are set in front of the person's property, within 100 yards of the shore; and either:
 - » attached by a line to the property or a privately owned dock or pier; or
 - » marked by a buoy or pole and sign; and
 - Have two cull rings: one measuring at least 23/16 inches and one at least 25/16 inches, located in the exterior side panel or the top panel of the pot; and
 - Have a turtle excluder device attached to each entrance or funnel in the lower chamber constructed of wire or plastic, rectangular in shape with dimensions not larger than 1¾ inches high by 4¾ inches long.

It is Legal for a Recreational Crabber with a License to Use:

- All of the gear that an unlicensed recreational crabber may use.
- Up to 1200 feet of trotline with floats of the same color, size and shape attached to each end regardless of the number of licensees on board.
- Up to 30 or a combination of 30 collapsible crab traps and crab net rings per licensee or per boat regardless of the number of licensees on board. If your traps or rings are unattended, they must be labeled with your name.
- Up to 10 eel pots for catching your own crabbing bait. Your pots must be labeled with your name and may not be set in a buoy-free channel.

COLLAPSIBLE CRAB TRAPS

Collapsible crab traps must have a flat bottom measuring no more than 20 inches by 15 inches and have no more than four articulated sides.

Crab net rings must have a rim less than or equal to 30 inches in diameter.

BLUE CRAB IDENTIFICATION



SALLY — CANNOT HARVEST An immature (adolescent) female blue crab, known as a Sally or She-Crab, is easily identified as having an inverted "V" or triangular shaped apron and red-tipped claws.



SOOK — CANNOT HARVEST A mature (adult) female blue crab, known as a Sook is identified as having an inverted "U" or bell-shaped apron and red-tipped claws.



JIMMY — CAN HARVEST
A mature male blue crab, known as a
Jimmy, has a long, narrow, inverted "T"
shaped apron and blue-tipped claws.

Steven C. Zinski (www.bluecrab.info) (3)





BLUE CRABS — COASTAL BAYS, TRIBUTARIES & ATLANTIC OCEAN

Season

Recreational crabbing is allowed from April 1 to December 31.

Harvest Restrictions

There are no license requirements or time of day restrictions.

Minimum Size Limits (measured from tip to tip of spikes)

- Male Hard Crabs 5 inches
- Male Soft Crabs 3½ inches
- Peeler Crabs
 - April 1 to July 14 31/4 inches
 - July 15 to December 31 3½ inches
- Mature Female Crabs no minimum size.
 The taking of sponge crabs is prohibited.

Recreational Crabbing Daily Catch Limits

The daily catch limit in the waters of the Coastal Bays of the Atlantic Ocean and their tidal tributaries is:

- One bushel per person.
- Two bushels per boat if two or more individuals are on the boat.

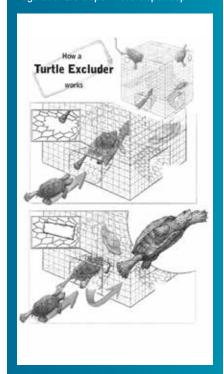


It is Legal

- To crab in the Coastal Bays of Maryland's Atlantic Ocean and coastal tributaries using:
 - No more than 600 feet of baited trotline, with floats of the same color, size and shape attached to each end; or
 - Not more than two 600-foot trotlines if two or more persons are in the boat; or
 - two or more persons are in the boat; or
 Dip nets and any number of handlines; or
 - Not more than 10 or a combination of 10 collapsible crab traps or crab net rings per person from docks, piers, bridges, boats or shoreline; or
 - No more than 25, or a combination of 25, collapsible crab traps or crab net rings, if two or more persons are in a boat.
- For waterfront property owners to set a maximum of two crab pots at their property that:
 - Are marked with the owner's name and address; and
 - Are set in front of the person's property, within 100 yards of the shore; and either
 - » Are attached by a line to the property or a privately owned pier or dock; or
 - » Are marked by a buoy or pole and sign; and
 - Have a turtle excluder device attached to each entrance or funnel in the lower chamber constructed of wire or plastic, rectangular in shape with dimensions not larger than 1¾ inches high by 4¾ inches long; and
 - Have one unobstructed 25% inch cull ring on a side panel of the upper compartment and one 25% inch cull ring on the lower compartment; and
 - The cull ring must be closed from April 23 May 31.

TURTLE EXCLUDERS ARE REQUIRED

Turtle excluders are required in recreational crab pots in Maryland. These devices prevent terrapins from entering a crab pot without hindering blue crab entry. Without turtle excluders, terrapins can enter crab pots and drown. To get instructions to make your own turtle excluder visit www.dnr.maryland.gov/fisheries/regulations/crabpot-trd/crabpot.asp



TAKE A CHILD FISHING

To "catch a fish" is one of the Maryland Children's Outdoor Bill of Rights, issued by Governor Martin O'Malley in April 2009 as part of the Maryland Partnership for Children in Nature, an initiative to ensure all Maryland young people have the opportunity to connect with their natural world and grow to become informed and responsible stewards.

The Maryland My First Fish Program recognizes an angler that catches his or her first fish in Maryland. A special certificate will be awarded to the angler for this first fish. My first fish anglers under the age of 16 will automatically be enrolled in the Maryland Youth Fishing Club, sponsored by Maryland DNR — www.dnr.maryland.gov/fisheries/keepfishing.



Youth fishing rodeos are a great way to introduce a child to fishing – even if you have never been fishing yourself. Fishing rodeos are typically held at small ponds or lakes and are aimed at helping beginners successfully catch a fish. For information on youth rodeos in your area go to www.dnr.maryland.gov/fisheries/keepfishing.

It is Illegal:

- For an angler to use any gear other than handlines or rod & reel. Spear guns, spears, and bows and arrows are specifically prohibited for shark fishing.
- For an angler to sell, barter, or trade sharks or shark parts.
- For an angler to engage in shark finning.
 All sharks caught by an angler must have
 heads, tails and fins attached naturally to
 the carcass through landing.
- To fillet sharks at sea.
- To harvest any shark species not listed on the table.

It is Illegal:

For a Highly migratory species (HMS) Angling, Charter/headboat, and General Category (if participating in a registered Atlantic HMS tournament) permit holder to possess hammerhead sharks (great, smooth, or scalloped) or oceanic whitetip sharks simultaneously with billfish, tunas, or swordfish.

Gear Restrictions

Anglers may use only handlines or rod & reel.

SEASON, HARVEST RESTRICTIONS, MINIMUM SIZE & DAILY CREEL/POSSESSION LIMITS

SHARK SPECIES APPROVED FOR RECREATIONAL HARVEST	CLOSED SEASON	MINIMUM FORK LENGTH	DAILY CREEL SHORE* (PER ANGLER)	DAILY CREEL VESSEL* (PER TRIP)
ATLANTIC SHARPNOSE SHARK BLACKNOSE SHARK BONNETHEAD SHARK FINETOOTH SHARK SMOOTH DOGFISH SPINY DOGFISH	None	None	Each recreational shore angler is allowed a maximum of 1 shark per calendar day from	Each recreational vessel is allowed a maximum of 1 shark per trip from
BLUE SHARK COMMON THRESHER SHARK OCEANIC WHITETIP SHARK PORBEAGLE SHARK SHORTFIN MAKO SHARK	None	54 inches	this list of approved species. In addition, each recreational shore angler may harvest	this list of approved species. In addition, each recreational vessel may harvest 1 of each of the
BLACKTIP SHARK BULL SHARK HAMMERHEAD SHARK, GREAT HAMMERHEAD SHARK, SCALLOPED HAMMERHEAD SHARK, SMOOTH LEMON SHARK NURSE SHARK SPINNER SHARK TIGER SHARK	May 15–July 15	54 inches	of each of the following species per calendar day: Bonnethead Atlantic sharpnose shark Smooth dogfish	following species per trip: 1. Bonnethead 2. Atlantic sharpnose shark 3. Smooth dogfish
*Sharks that are transported by a vess			d regulated under the mo	re restrictive vessel-

*Sharks that are transported by a vessel are considered boat assisted, and regulated under the more restrictive vessel fishing possession limits regardless of where they were caught.

Prohibited Species: All species not listed in the above table are prohibited.

Shark Identification —

www.flmnh.ufl.edu/fish/education/sharkkey/sharkkeynew.htm



Fork Length



STRIPED BASS

It is Illegal:

- To possess any cut up or filleted striped bass at any time aboard any boat on the tidal waters of Maryland. Striped bass must be landed whole.
- To use more than 2 hooks or 2 sets of hooks for each rod or line. Artificial lures or plugs with multiple hooks are considered 1 set of hooks.
- To use eels as bait while fishing for striped bass with hook and line from Dec. 16 through May 15, inclusive, in the Chesapeake Bay and its tidal tributaries.
- To cull striped bass.
- To possess striped bass while fishing from 12 a.m. to 5 a.m.
- To use a gaff to land striped bass.
- To take or shoot striped bass with a spear gun and spear in the tidal waters of the state.
- To fish for striped bass by any means or practice catch-and-release of striped bass in designated spawning areas from March 1 through May 31.
- To intentionally snag a striped bass.

To view maps of open catch-and-release and spring trophy season areas go to www.dnr.maryland.gov/fisheries/sbmaps.

WHY EELS FOR BAIT ARE PROHIBITED IN THE SPRING

The use of eels as bait is prohibited during the Pre-season Catch & Release and Spring Trophy seasons because striped bass engulf eels and swallow the hooks. Deep hooked fish experience about 50% mortality. Shallow hooked fish have about 3.5% mortality over the course of the year and about 0.8% mortality in March and April.



The following tables summarize striped bass fishing, harvest and possession regulations.

This is an abridged summary. Full information and updates are available at: www.dnr.state.md.us/fisheries/regulations.

CHESAPEAKE BAY & TIDAL TRIBUTARIES (excluding the Susquehanna Flats, Lower Susquehanna River & Northeast River)					
SEASON	FISHING LOCATIONS ALLOWED	CREEL & SIZE LIMITS	REGULATIONS	RESTRICTIONS & REMARKS	
JAN. 1 – FEB. 28	All MD portions of Bay and Potomac are open to catch and release fishing only	No harvest	Catch and release only	Directed catch and release of striped bass in the Potomac requires barbless hooks. Eels may not be used as bait.	
SPRING CATCH & RELEASE SEASON MARCH 1 – APRIL 19	Chesapeake Bay from the Brewerton Channel to the Virginia line including Tangier and Pocomoke Sounds.	No harvest	Stinger (trailing) hooks are prohibited. Barbless hooks are required when trolling. Non-offset circle hooks or J hooks with a gap of less than 1/2 inch are required when using natural bait. No more than 6 lines may be employed while trolling regardless of the number of anglers on board.	These restrictions apply in all open catch and release areas from March 1 until 5:00 a.m., April 19 Spawning rivers and the Upper Bay spawning area are off limits until June 1 to striped bass fishing. Eels may not be used as bait See maps at: www.dnr.maryland. gov/fisheries/sbmaps.	
SPRING TROPHY SEASON APRIL 20 – MAY 15	Chesapeake Bay from Brewerton Channel to the MD-VA Line, excluding all bays, sounds, tributaries, creeks and rivers, except Tangier Sound and Pocomoke Sound	One fish per person per day 28 inches or longer.		Eels may not be used as bait See maps at: www.dnr.maryland. gov/fisheries/sbmaps.	
MAY 16 – MAY 31	Chesapeake Bay downstream from a line drawn from the south corner of Hart-Miller Island Dike to the end of MD Route 21 at Tolchester and south to the MD/VA line, excluding all bays, sounds, tributaries, creeks and rivers. EXCEPT: Tangier Sound and Pocomoke Sound; Chester River and its tributaries downstream of a line drawn from Hail Point to Long Point to Ferry Point; Patuxent River and its tributaries downstream of a line drawn from Point Patience to the west point of land at the entrance of Little Kingston Creek; and Choptank River and its tributaries downstream of a line drawn from Holland Point to a point of land at the west entrance of Chapel Creek are open.	2 fish per person per day between 18–28 inches OR 1 fish between 18–28 inches and 1 fish over 28 inches		Angler CANNOT have 2 fish longer than 28 inches in possession. See maps at:	
SUMMER/FALL SEASON JUNE 1 – DEC. 15	All Maryland Chesapeake Bay waters and tributaries open to fishing	2 fish per person per day between 18–28 inches OR 1 fish between 18–28 inches, and 1 fish over 28 inches per person per day		Angler CANNOT have 2 fish longer than 28 inches in possession. See maps at: www.dnr.maryland. gov/fisheries/sbmaps.	
DEC. 16 – DEC. 31	All MD portions of Bay and Potomac are open to catch and release fishing only				
Striped bass tournaments in tidal waters require a free permit. For more information or to request a permit, contact the Fisheries Service at customerservice@dnr.state.md.us or 410-260-8325.					

SUSQUEHANNA FLATS, LOWER SUSQUEHANNA RIVER & NORTHEAST RIVER					
SEASON	FISHING LOCATIONS ALLOWED	CREEL & SIZE LIMITS	REGULATIONS	RESTRICTIONS & REMARKS	
DEC. 16 – MAY 3	Susquehanna Flats, upstream of a line from Sandy Point to Turkey Point and the Susquehanna River downstream from a line connecting the Susquehanna State Park boat ramp at Lapidum to Twin Rocks to Tomes Wharf in Port Deposit; and the Northeast River	No harvest	Catch and release only	Stinger hooks are prohibited. Barbless hooks are required when trolling. Non-offset circle or J hooks with less than ½ inch gap are required when using bait. No more than six lines per boat are allowed when trolling.	
MAY 4 – MAY 15	Susq. Flats closed to striped bass fishing	Closed	Closed	No catch and release fishing	
MAY 16 – MAY 31	Susq. Flats reopen to striped bass fishing	1 striped bass 18–26 inches per person per day inclusive		Eels may not be used as bait	
JUNE 1 – DEC. 15	Susquehanna Flats and all Bay waters including tributaries open to striped bass fishing.	2 striped bass per person per day between 18–28 inches OR 1 fish between 18–28 inches and 1 fish over 28 inches inclusive			

ATLANTIC COAST, COASTAL BAYS & THEIR TIDAL TRIBUTARIES				
SEASON	FISHING LOCATIONS ALLOWED	CREEL & SIZE LIMITS	REGULATIONS	RESTRICTIONS & REMARKS
JAN. 1 – DEC. 31	No area restrictions	28 inches or larger; 2 per person per day		

		RESERVOIRS		
SEASON	FISHING LOCATIONS ALLOWED	CREEL & SIZE LIMITS	REGULATIONS	RESTRICTIONS & REMARKS
RESERVOIRS— NO CLOSED SEASON	Liberty Reservoir, Piney Run Reservoir, Tridelphia Reservoir, Conowingo Reservoir, Broadford Lake, Jennings Randolph Reservoir, and Rocky Gorge Reservoir	18 inch minimum size; 2 fish per person per day — only 1 of those fish may be larger than 30 inches		No closed season



Kentmorr Marina Stevensville, MD www.fishingsouthpaw.com



Primarily fishing for Striped Bass Method depends on the time of year. We also fish for Bluefish, Mackerel, Norfolk Spot, Croaker, Perch, Trout and Drum. We also offer scenic and lighthouse tours!



Captain Jeff Eichler ~ 50 ton Master 410-490-1485 • 410-827-6676



46 CENTS A DAY

From fuel drops to discounts at the pump, a Sea Tow $^{\!\oplus}$ membership saves you money where it matters the most.

Sea Tow Southern Maryland 301-737-1611 Sea Tow Northern Chesapeake 410-885-5044

Sea Tow Delmarva 302-258-2568 Sea Tow Central Chesapeake 410-267-7650

M Join now. 800-4-SEATOW seatow.com

SEA TOW



HIGHLY MIGRATORY SPECIES

Federal Highly Migratory Species (HMS) Permits

Waters three to 200 miles offshore of state coastlines constitute the Exclusive Economic Zone (EEZ) and fall under the jurisdiction of the Federal Government. If you are fishing in these waters for species such as sharks, tuna, marlin, swordfish or sailfish, someone on your vessel must hold a HMS permit from NOAA Fisheries. To obtain a permit, call 888-872-8862 or go to hmspermits.noaa.gov.

Passengers fishing on the vessel who do not possess an HMS permit or have a state saltwater fishing license must register with NOAA's National Saltwater Angler registry. Anglers holding state saltwater licenses from Hawaii, Puerto Rico, or U.S. Virgin Islands are also required to register.

To register, call 888-MRIP-411 (4 a.m. – midnight) or go to www.countmyfish.noaa. gov/register/.

Tagging Program

All recreationally landed Atlantic bluefin tuna (ABT) and billfish (marlin, sailfish, swordfish and roundscale spearfish) landed in Maryland must be tagged before being removed from the boat and reported by vessel owners to a reporting station. Nine marinas in the Ocean City area qualify as ABT/billfish reporting stations. Anglers are responsible for completing a catch card for each ABT and billfish on board the vessel when they return to port. A tag is provided for each completed catch card and the angler is required to place this tag around the tail of the fish before removing it from the vessel. Boats cannot be pulled from the water until the tag is in place. For information on obtaining tags, call Maryland DNR at 410-213-1531.

Note: Roundscale spearfish look very similar to white marlin. For more information on identification of swordfish and billfish, please go to: www.nmfs.noaa.gov/sfa/hms/Billfish/hms_swo_billfish_id_guide_aug_2012.pdf





3 inches

HOW TO MEASURE

OYSTERS

Maryland residents may harvest oysters and clams for recreational purposes. No license is required.

Refer to maps of Maryland Shellfish Harvesting Areas for information on areas of restricted waters, closures, and coordinates of sanctuaries online via the DNR Shellfish Program webpage under related links: dnr.state.md.us/fisheries/oysters/index.asp

You may also call the Maryland Department of the Environment hotline 800-541-1210 to obtain information on conditional closures due to water quality or other environmental issues.

Recreational shellfish regulations for the Potomac River can be found at www.prfc.state.va.us.

It is Illegal

- To take oysters or clams for recreational purposes while aboard a vessel where any person is engaged in commercial oystering or clamming.
- To recreationally harvest oysters or clams within a leased area, harvest reserve area, sanctuary or any other area closed by the state.
- To harvest oysters or clams if you are not a resident of Maryland.

100% MADE ***INTHE *** USA





www.iceholecoolers.com

OYSTERS

Season

October 1-March 31

Daily Harvest Restrictions

1 bushel/person/day

Time of Day

Harvest is only permitted:

- Monday-Friday: Sunrise to 3 p.m.
- Saturday: Sunrise until 12 p.m.

Gear Restrictions

A person may catch oysters ONLY by:

- Hand
- Shaft tongs
- Rakes
- Diving (includes SCUBA)

Minimum Size Limits

Three inches measured from hinge to bill along the longest part of the shell.

HARD CLAMS

Daily Harvest Restrictions

250 clams/person/day

Minimum Size Limits

One inch transverse measurement





GEAR	LOCATION ALLOWED	OPEN Eason	HARVEST TIME	CLOSED DAYS	ADDITIONAL RESTRICTIONS
HAND DREDGE	Pocomoke & Tangier Sounds	9/15-5/31	Sunrise-Sunset	Sunday	
PATENT TONGS	Somerset County	10/1-3/31	Sunrise-Sunset	Sunday	
HAND SCRAPE & SHINNECOCK RAKE	Worcester County	9/16-5/31	Any	None	May not clam within 300 feet of any shore or wharf without owner's permission
HAND, SHAFT TONGS, DIVING	All Locations	No closed season	Any	None	



ARTIFICIAL REEFS

Maryland has artificial reef sites located in both Bay and ocean waters. These are collaborative projects with the Maryland Department of Natural Resources, the partner organizations of the Maryland Artificial Reef Initiative (MARI) and the Ocean City Reef Foundation (OCRF).

MARI is a volunteer organization including more than 60 private, state, and federal partners dedicated to preserving, restoring and creating fish habitat in tidewater Maryland. MARI acts as a 501-C-3 funding mechanism under an agreement with CCA-MD using private and corporate donations for reef development. If you would like to donate to MARI, go to www.ccamd.org.

OCRF works to build the reefs off Ocean City and, in partnership with MARI, accepts donations as a non-profit 501-C-3 at www.ocreeffoundation.com.

For more general information on artificial reef projects and to view the MARI and OCRF reef coordinates, go to the DNR Artificial Reef Program website at dnr.maryland.gov/fisheries/reefs/.



MARYLAND'S SEA TURTLE & MARINE MAMMAL STRANDING 24-HOUR HOTLINE: 800-628-9944

- Call the hotline to report all (live or dead) stranded sea turtles or marine mammals including manatees, dolphins, whales, porpoise, seals, etc.)
- Do not touch, harass, feed or handle live or dead marine animals. Marine mammals and sea turtles are protected by federal and state laws that specify fines of up to \$50,000, imprisonment, and/or vessel confiscation.
- Record your location using latitude/longitude, a street address, and a detailed description of your location including landmarks.
- Estimate and record the length, size, color, noticeable body parts, and any movement of the animal.

Sea turtles in Maryland include: Kemp's Ridley, Loggerhead, Green and Leatherback



Photo courtesy of the National Aquarium Marine Animal Rescue Program, Baltimore, MD.

- Take photos of the animal.
- If possible, after reporting a stranding, stand by until a staff person contacts you.
- If calling from outside Maryland, please use:
 - Live animals: 410-373-0083 (National Aguarium Marine Mammal Rescue Program)
 - Dead animals: 443-758-6607 (Maryland Department of Natural Resources Sea Turtle and Marine Animal Program).
 - For more information, visit www.dnr.maryland.gov/fisheries/oxford/stranding.asp or aqua.org/care/marine-animal-rescue-program

THE WORLD WITH WITH



ONE TV CHANNEL WITH ONE FOCUS. FISHING!

GetWFN.com

SUBSCRIBE TODAY!

MARYLAND FISHING CHALLENGE

2013 Maryland Fishing Challenge

The Maryland Fishing Challenge is a free, year-round contest sponsored by the Maryland DNR Fisheries Service to highlight the state's excellent fishing opportunities. Every angler who fishes legally in Maryland is eligible to participate. The contest runs from September 4, 2012 to September 2, 2013. It is funded by revenue from fishing licenses, gasoline sales surcharges, and a federal excise tax on sport fishing tackle and related equipment. The contest is also supported by generous recreational fishing organizations, individuals and businesses who donate prizes and fishing trips.

All public Maryland waters including freshwater ponds, lakes, impoundments, reservoirs, streams, Chesapeake Bay tributaries, Chesapeake Bay, Atlantic Ocean, Chincoteague Bay, Sinepuxent Bay, Isle of Wight Bay, and Assawoman Bay and their tributaries bounded by the Maryland-Delaware line and the Maryland-Virginia line are included in the Maryland Fishing Challenge. Additionally, fish caught while aboard a sport fishing vessel leaving and returning to a Maryland port will be eligible if they meet the other Angler Award criteria.

For information about the Maryland Fishing Challenge or Angler Award program, go to www.dnr.maryland.gov/fisheries/challenge/index.asp or contact customerservice@dnr.state.md.us.

Contest components:

Angler Award Program — Participating is easy — all you need to do is catch and register a fish which meets or exceeds the minimum Angler Award size. There are 60 eligible species in three divisions. Simply check your catch in at an official Angler Award center to receive your entry ticket. Most tackle shops are registered Angler Award Centers. Catch and Release anglers may participate by submitting a clear photograph of the fish and the signature of a witness at an Angler Award center. Fish should be photographed on a tape measure so that the size can be verified. Once you have your entry ticket, complete the online registration at: www.dnr.maryland.gov/fisheries/challenge/index.asp?p=register.

After registering, you will receive your Angler Award certificate and information on the Grand Awards Celebration. Prize winners will be randomly selected from attendees at the celebration, which will be held during the Annual Maryland Seafood Festival on September 7, 2013 at Sandy Point State Park. Fishing Challenge Angler Award holders will receive free admission to the Maryland Seafood Festival for the day of the Grand Awards Celebration.

Diamond Jim — In June, July and August, DNR Fisheries biologists and teams of young anglers catch, tag and release striped bass in Chesapeake Bay. Every tag has a unique number designating the striper as a potential Diamond Jim. All tagged fish are worth cash to the lucky angler who catches it. Each month between June and September, one fish will be designated as an official Diamond Jim worth thousands of dollars. Go to www.dnr.state.md.us/fisheries/challenge/index.asp for the most current information on the values of tagged fish.

Youth Component — At selected youth rodeo events sponsored by local community and fishing organizations, one youth

angler under the age of 16 is chosen to advance to the Grand Awards Celebration. Not all youth rodeos are included in the Maryland Fishing Challenge. Check with the organizer of the rodeo to find out if the winner will advance to the grand awards event. For information on youth rodeos in your area go to www.dnr.maryland.gov/fisheries/keepfishing.

Maryland Fishing Challenge Rules:

General rules

- 1. DNR staff and their immediate families are ineligible.
- **2.** Professional guides, charter boat captains, crew on for-hire fishing boats, or anyone who offers his fish for sale are ineligible.
- 3. All fish must be caught on rod and reel. From the time that a fish strikes or takes bait or lure, the angler must hook and fight the fish without the aid of any other person. The reel must be operated manually. Once the leader is brought to the rod tip, more than one person is permitted to help land the fish.
- **4.** Fish that have been snagged, shot, gaffed, speared, scaled, or mutilated are not eligible.
- 5. The catch must be legal. Anglers should be aware of the fishing rules, eligible fish species and sizes.
- **6.** Award certificates for sharks, billfish and red drum will only be issued for fish that are caught and released. When registering online, please select the catch and release option under the Catch Summary heading. Exceptions for these species will be made in the case of a state record catch, which requires a weight for the fish.
- **7.** DNR reserves the right to refuse any Maryland Fishing Challenge application that is not complete or legible.
- 8. DNR decisions regarding the Maryland Fishing Challenge will be final.
- **9.** DNR may approve special Angler Awards in the case of unusual catches or extenuating circumstances.
- **10.** Submission of photographs authorizes DNR to use them for promotion in all media including the Internet.

Catch and Release Angler Award Program rules

The Maryland Catch and Release Program rewards anglers who release alive an Angler Award-sized fish, if the species is in season.

- **1.** Fish must be caught in Maryland waters by rod and reel and released alive.
- 2. Fish must be of legal size as measured from tip of jaw to tip
- **3.** Fish must meet or exceed the minimum Angler Award length. Lay the fish on a tape measure or ruler to photograph so that the species and size can be verified.
- **4.** Only one Angler Award per species per day is allowed.
- **5.** Register the catch including a clear photo and the signature of a witness at an Angler Award center. Digital photos are acceptable.
- **6.** To advance to the Grand Awards Celebration, catch and release entries must include a clear photograph of the fish and the signature and contact information of a witness.



ANGLER AWARD MINIMUM SIZES

NONTIDAL DIVISION		
Bluegill	11 inches	
Brook Trout	12 inches	
Brown Trout	21 inches	
Bullhead Catfish	15 inches	
Carp	36 inches	
Chain Pickerel	24 inches	
Channel Catfish	30 inches	
Crappie	15 inches	
Cutthroat Trout	20 inches	
Largemouth Bass	21 inches	
Muskellunge	40 inches	
Northern Pike	38 inches	
Rainbow Trout	20 inches	
Redbreast Sunfish	8 inches	
Redear Sunfish	11 inches	
Rock Bass	10 inches	
Smallmouth Bass	20 inches	
Striped Bass	36 inches	
Tiger Muskie	40 inches	
Walleye	26 inches	
White Catfish	20 inches	
White Perch	13 inches	
Yellow Perch	14 inches	

CHESAPEAKE BAY DIVISION		
Black Drum	48 inches	
Blue Catfish	40 inches	
Blue Crab	9 inches	
Bluefish	34 inches	
Carp	30 inches	
Chain Pickerel	24 inches	
Channel Catfish	30 inches	
Cobia	44 inches	
Crappie	15 inches	
Croaker	18 inches	
Gar	36 inches	
Largemouth Bass	21 inches	
Red Drum*	36 inches	
Rock Bass	10 inches	
Sheepshead	24 inches	
Smallmouth Bass	20 inches	
Spanish Mackerel	22 inches	
Spot	12 inches	
Spotted Seatrout	24 inches	
Striped Bass	40 inches	
Summer Flounder	24 inches	
Walleye	26 inches	
Weakfish	24 inches	
White Catfish	20 inches	
White Perch	13 inches	
Yellow Perch	14 inches	

ATLANTIC COAST DIVISION			
Albacore (Longfin)	36 inches		
Amberjack	45 inches		
Atlantic Spadefish	24 inches		
Black Drum	48 inches		
Black Sea Bass	20 inches		
Bluefish	34 inches		
Blueline Tilefish	25 inches		
Blue Marlin*	any size		
Cobia	44 inches		
Croaker	18 inches		
Dolphin	45 inches		
False Albacore	24 inches		
Golden Tilefish	35 inches		
King Mackerel	40 inches		
Northern Whiting Kingfish	14 inches		
Red Drum*	36 inches		
Sailfish*	any size		
Shark, Blue*	any size		
Shark, Hammerhead*	any size		
Shark, Mako*	any size		
Shark, Sand Tiger*	any size		
Shark, Thresher*	any size		
Shark, Tiger*	any size		
Sheepshead	20 inches		
Snowy Grouper	31 inches		
Spanish Mackerel	22 inches		

ANGLER AWARD MINIMUM SIZES

Spot	12 inches
Spotted Seatrout	24 inches
Striped Bass	40 inches
Summer Flounder	24 inches
Swordfish*	any size
Tautog	24 inches
Tuna, Bigeye**	60 inches
Tuna, Blackfin**	30 inches
Tuna, Bluefin**	55 inches
Tuna, Yellowfin**	50 inches
Wahoo	60 inches
Weakfish	24 inches
White Marlin*	any size

^{*} Only released fish are eligible.

^{**} Use curved fork length measurements.



THANK YOU!

The Maryland Fishing Challenge would not be possible without the sponsors, individuals, and fishing organizations who donate prizes and fishing trips. The contest is funded via revenue from fishing licenses, gasoline sales surcharges and a federal excise tax on sport fishing tackle and related equipment; and therefore it also depends on contributions from anglers like you. Thanks to all for your generous support!

ANGLER AWARD CENTERS

Α	LL	EG	AΝ	ΙY

Bassin Box. Lavale

Orleans Grocery, Little Orleans ANNE ARUNDEL

All Tackle, Annapolis

Angler's Sport Center, Annapolis

Bass Pro Shops, Hanover

Cobe Sport & Marine Center, Pasadena

Fishbone's Bait & Tackle, Inc.,Pasadena

Marty's Sporting Goods, Edgewater

Tri-State Marine, Deale BALTIMORE

Bluefin's Bait & Tackle, Dundalk Bowley's Bait & Tackle, Baltimore Clark's Sports Shop, Baltimore

Clyde's Sport Shop, Baltimore Fearls Bait and Tackle, Baltimore

Set's Sport Shop, Towson

Tochterman's, Baltimore

Trophy Bait & Tackle, Baltimore

Deer Park Garden Center

CALVERT

Bay Pro Shop, Dunkirk Breezy Point, Chesapeake Beach

Bunky's Charter Boats, Solomons

Rod n' Reel Dock, Chesapeake Beach

Tyler's Tackle Shop, Chesapeake Beach

Tiki Bar, Solomons

CAROLINE

Tuckahoe Sportsman, Denton

Piney Run Park, Sykesville

Herb's Tackle Shop, North East Sarge's Market, Elkton

CHARLES

Shymansky's Marina, Cobb Island

DORCHESTER

Taylor's Island Campground, Taylor's Island

Chesapeake Classics, Cambridge Taylor's Island Campground @ Slaughter Creek,

Taylor's Island

FREDERICK

Catfish Nation Bait & Tackle, Thurmont Fox's Sport and Bait Shop, Frederick

GARRETT

Bill's Outdoor Center, Deep Creek Lake Deep Creek Outfitters, Deep Creek Lake

ANGLER AWARD CENTERS

Millington Hardware, Millington

River Rock Outdoors, Rock Hall Shore Country Outdoors, Worton

MONTGOMERY

WSSC Watershed Police, Brookeville

QUEEN ANNE'S

Chesapeake Outdoors, Chester Kentmoor Harbour, Stevensville

SOMERSET

Dave's RV, Crisfield

L.E.Hitch & Sons, Eden

ST. MARY'S

Kellum's Seafood, Ridge The Tackle Box, Lexington Park

Bob's Sunoco, That Fishing Place, Calloway

TALBOT

Gateway Marina, Trappe

Harrison's Chesapeake House, Tilghman

Shore Sportsman, Easton

WASHINGTON

Battleview Market, Sharpsburg

Dugan's Sporting Goods, Hancock

WORCESTER

All Tackle, Ocean City AKE Marine, Ocean City

Assateague Market, Berlin

Bahia Marina, Ocean City

Lucky Angler Bait & Tackle

Ocean City Fishing Center, Ocean City

Ocean City Fishing Pier, Ocean City

Ocean Pines Provisions, Ocean Pines

Oceanic Pier, Ocean City

Oyster Bay Tackle, Ocean City Sea Hawk Sport Center, Pocomoke City

Talbot Street Bait& Tackle, Ocean City

Sunset Marina, Ocean City

White Marlin Marina, Ocean City

DELAWARE

Capt. Mac's Bait and Tackle, Selbyville VIRGINIA

R.W.'s Sport Shop, Callao

Smith Point Marina, Reedville

Complete addresses and phone numbers for Angler Award Centers are available at: www.dnr.maryland.gov/fisheries/challenge



MARYLAND STATE RECORDS



Bob Purcell's 56-pound snowy grouper

STATE RECORDS

To check current state records visit www.dnr.state.md.us/fisheries/records/index.asp.



BE ON THE LOOKOUT FOR TAGGED FISH!

The success of tagging studies relies on anglers like you. If you catch a tagged fish, please follow the instructions printed on the tag, or call Fisheries Service at 800-688-3467. Please record the tag number, capture date, fishing location, and total length.



Rules and Procedures

Maryland DNR maintains state records for sport fish and awards a plaque to anglers whose catch exceeds the current state record or establishes a new species category. Positive identification of the species of fish is mandatory for consideration of state record applications. The catch must be inspected in person by a fisheries biologist from the Maryland Department of Natural Resources. Immerse the fish in ice water until it can be weighed in order to preserve the weight.


Call 443-569-1381 or 410-260-8325 to report a potential state record catch.

- State record fish are determined by weight. Make every effort to quickly obtain an accurate certified weight, since dead fish lose weight. If you take your catch to an Angler Award center that does not have a Maryland Department of Agriculture-certified scale, a grocery store, mailing and shipping store, or other establishment that sells products by weight may have a certified scale and be willing to help.
- A Maryland State Record application form (www.dnr.state.md.us/fisheries/records/ srapplication.pdf) listing the species, the certified weight, the date the fish was weighed, the witnessing scale operator's

- signature, and the name of establishment must be submitted to DNR within two weeks of when the catch was made.
- Fish must be a species commonly fished for with rod and reel and caught by legal methods during an open season.
- From the time that a fish strikes or takes a bait or lure, the angler must hook and fight the fish without the aid of any other person. The reel must be operated manually. Once the leader is brought to the rod tip, more than one person is permitted to help land the fish.
- Fish caught from privately-owned feefishing waters are not eligible for record consideration.
- The fish must be considered trophy sized for DNR to consider opening a new species category for recognition. Thresholds for weight are established by DNR using the best data available to create a benchmark.
- It is the angler's responsibility to provide all of the information and a clear photograph.
- The Maryland Department of Natural Resources reserves the right to investigate the methods used in catching the fish and the accuracy of measuring and weighing. It also reserves the right to reject any application based on the results of the investigation.

ANGLER'S SHOWPLACE

BOATING PRODUCTS



CHARITY ORGANIZATIONS





🐧 J.F. GRIFFIN



OUTFITTING MARYLAND ANGLERS SINCE 1997

Shop Over 20,000 Items at: www.TackleDirect.com

SHIMANO®

CALCUTTA D BAITCASTING REELS

Starting at \$33999

SHM-2363 -SHM-2368

- New X-Drag for ultimate leverage
- X-Ship for better free spool
- S-Compact Body
- Palming side is 15% smaller
- Ideal reel choice for most anglers



for extra corrosion resistance



■ WATCH VIDEO ON THIS PRODUCT



Scan QR Code to view product video. tdire.co/SHCD



TECHNICAL SOFTSHELL HOODED JACKET

Priced at \$11999

SHM-2488 Black SHM-2489 Blue

- Thumb holes at cuff for hand protection
- Wicks moisture
- Anti-microbial
- Stretch material for added comfort
- · Hooded soft shell



LONG SLEEVE TECHNICAL SHIRTS

Priced at \$5499

SHM-2481 White SHM-2482 Gray

- Tagless neck construction
- UPF Protection
- Wicks moisture
- · Anti-microbial
- · Mock neck for added protection



SHIMANO EVAIR CASUAL BOAT SHOE

Starting at \$5999

SHM-2494 Khaki SHM-2495 Navy

- · Built in EVA material
- · High quality canvas for breathability
- Ergonomic arch with built in EVA insole
- · Bottom is non marking yet high traction
- · Available in 2 unique colors

SHOP WITH US:

Online: TackleDirect.com Mobile: tdire.co

Toll-Free: 888.354.7335 Int'l: 609.788.3819

Store: Egg Harbor Twp, NJ

WHY SHOP WITH TACKLEDIRECT?

- · Award Winning Service & Expertise
- Frequent Promotions & Daily Deals

High Quality

Customer Service

- · Huge Selection of In-Stock Inventory
- · Hassle-Free Returns & Exchanges
- · Loyalty Rewards Program
- · Product Videos with The Pros









Announcing the TackleDirect

Rewards Program!

Earn points for purchases, referrals and product reviews!

REWARDS PROGRAM:

Visit TackleDirect.com for complete details.













Interested in a fun and rewarding business in the Marine Industry? Looking for an additional revenue stream for your marina?



At Freedom Boat Club, we do both!

ATTENTION MARINA OWNERS!!

Increase activity at your marina. Freedom Boat Club members use the boats 5 to 10 times more than boat owners.

Boost revenue and sales in your shipstore, fuel, rentals, restaurants and boat repairs.

Get additional exposure from Freedom Boat Club's activity in the community and charity events.

WHY A FREEDOM BOAT CLUB FRANCHISE?

Boating Industry Magazine quotes, "Boat Clubs Defy The Recession"

Largest Boat Club in the United States of America- 65 locations and growing

Leave your office, be on the waterfront

High Potential Income



"Having a Freedom Boat Club at your marina is a great way to introduce boating to families, who may not have become boaters, it fills a void." I also have seen an increase in my ship store sales due to ice, and misc. items, even rentals of my inner tubes. Freedom Boat Club members are active, so it gives you more traffic".......

~ Keith Davidson, Julington Creek Marina, Jacksonville Florida

