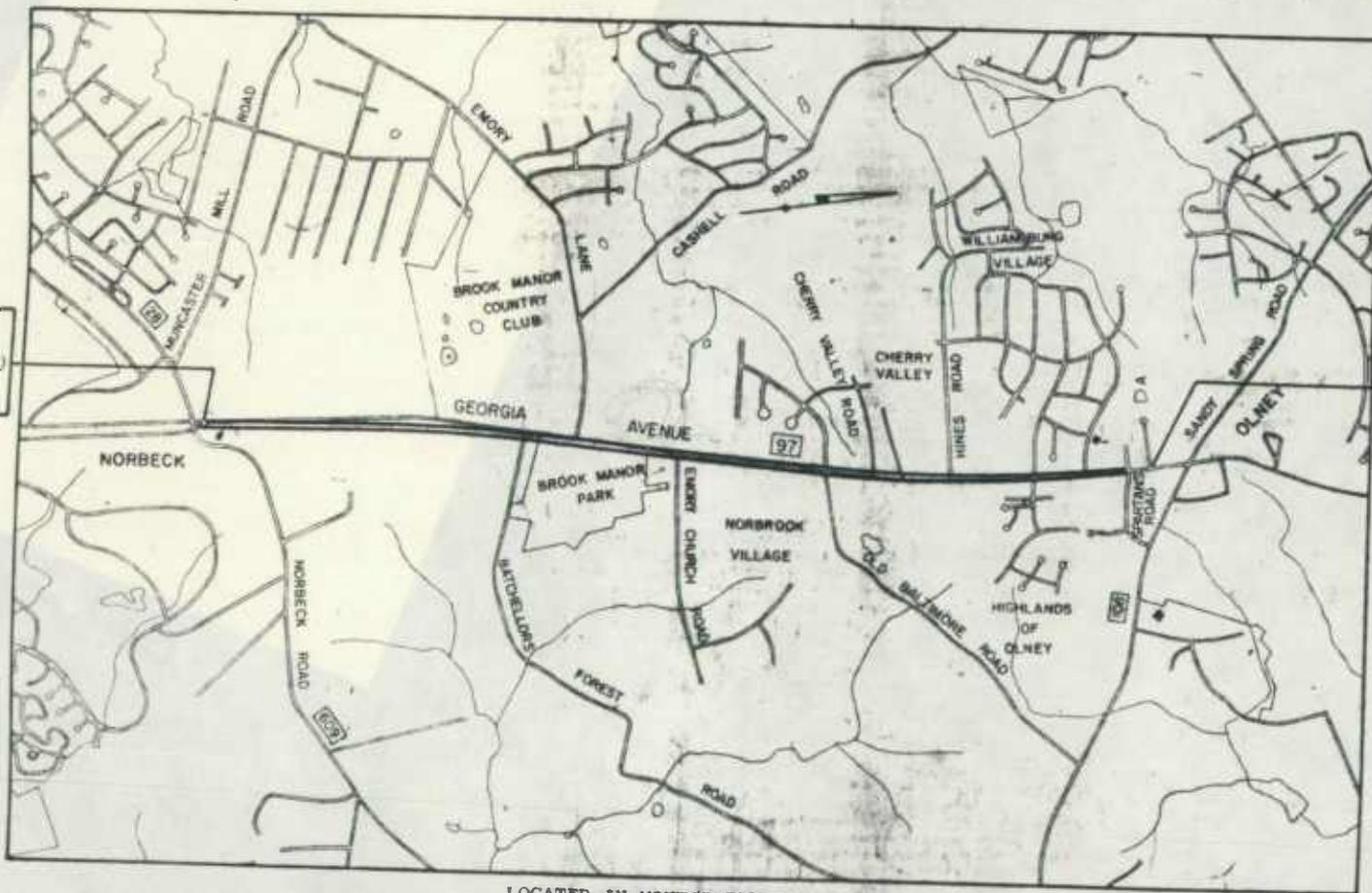


S.H.A. CONTRACT NO. M 376-509-371

# MARYLAND ROUTE 97 (GEORGIA AVE.)

## MARYLAND RTE. 28 TO MARYLAND RTE. 108



Limit Of Work  
Sta. 506+50  
MD. Rte. 97 (Georgia Ave.)  
M376-509-371  
F.A.P. No.

Limit Of Work  
Sta. 342+50  
MD. Rte. 97 (Georgia Ave.)  
M376-509-371  
F.A.P. No.

ADDENDUM NO. 1, N  
I REVISION NO. 1, J

LOCATED IN MONTGOMERY COUNTY  
LOCATION PLAN


97A

ED -


1. WOULD YOU PLEASE ASSIGN A ROUTE NUMBER TO FORMER MD 97.
2. OLD MD 124 ALSO NEEDS A ROUTE NUMBER ASSIGNED.

NO! MUN ST.  
THANK YOU!  
*[Signature]*











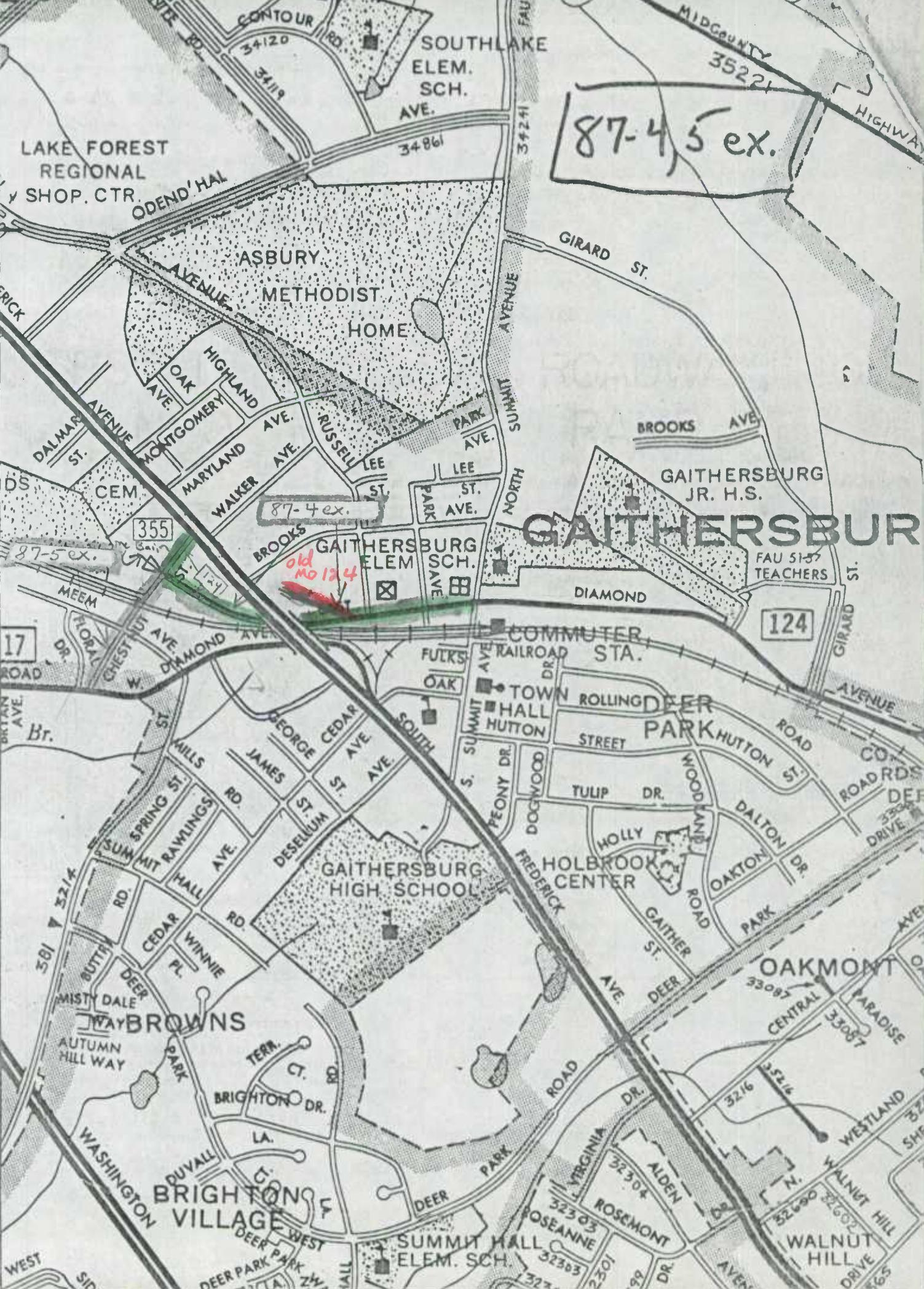


480

87-4, 5 ex.

87-4 ex.

old Mo 124



LAKE FOREST REGIONAL SHOP. CTR.

SOUTHLAKE ELEM. SCH. AVE.

MIDCOUNTY 35221

ODEND'HALL

ASBURY METHODIST HOME

GIRARD ST.

HIGHLAND AVE. OAK AVE. MONTGOMERY AVE. DALMAR AVE. ST.

BROOKS AVE.

GAITHERSBURG JR. H.S.

GAITHERSBURG

FAU 5137 TEACHERS

GAITHERSBURG ELEM. SCH.

DIAMOND

124

COMMUTER RAILROAD STA.

17 ROAD

FULKS OAK AVE. HUTTON

ROLLINGDEER PARK

GAITHERSBURG HIGH SCHOOL

HOLBROOK CENTER


OAKMONT

WAYBROWNS


BRIGHTON VILLAGE

SUMMIT HALL ELEM. SCH.

WALNUT HILL DRIVE






























ROAD INVENTORY SHEET

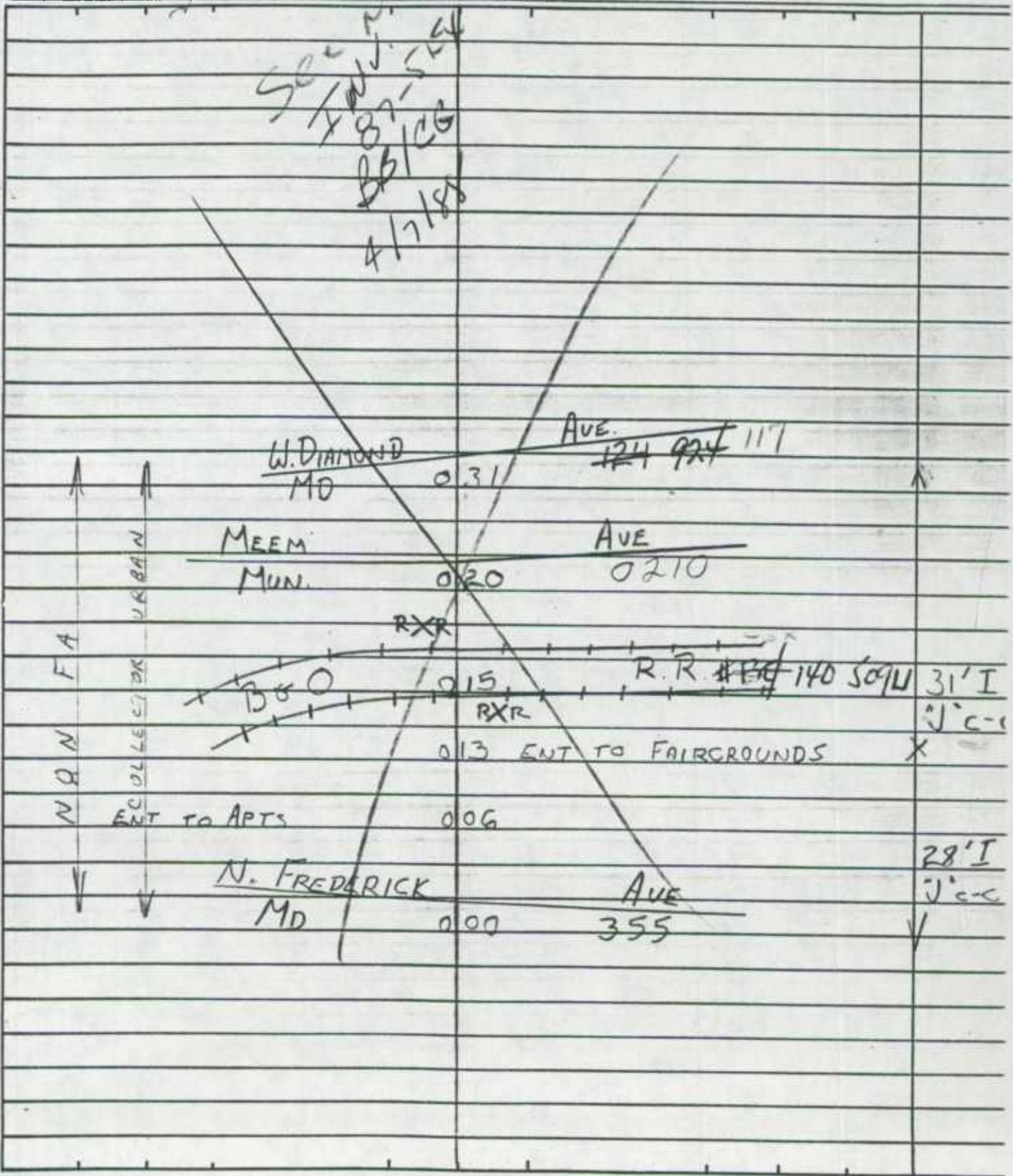
Party Chief T. Landon  
Recorder M. ZALENSKI  
Helper T. Abbott

Road No. MUN 0040  
Road Name CHESTNUT ST  
Sheet No. 1 of 1  
Date 10-25-73  
County Mont.  
State Coordinates 743-477

Map No. 2CB

Gaithersburg

Sec New  
T 87 S 4 W  
B B / C G  
4/7/88



S ↑

↑  
FA  
N  
R  
N  
↓  
V

↑  
URBAN  
COLLECTOR  
↓

W. DIAMOND  
MD

MEEM  
MUN.

N. FREDERICK  
MD

AVE.  
124 924 117

AVE  
0210

AVE  
355

0.31

0.20

0.15

0.06

0.00

RXR

RXR


ENT TO FAIRGROUNDS

R.R. #140 50' U 31' I

28' I

J'c-c

V ↓




Desellum Ave <sup>mun</sup> 0070

Cedar Ave <sup>mun</sup> 0030

Brookes Ave <sup>mun</sup> 0020

- these roads were supposed to have some widening done as a result of Md 35st reconstruction, but the field crew didn't re inventory them. They will be sent out next year.

KP.





SYSTEM					TRAFFIC					TRAFFIC					PAVEMENT DATA	
FED. AID.	FUNCT. CLASS.	HWY. SYS.	HPMS SAMPLE	PKG. REST.	COM/7HD	ACCESS	CONTROL	COM/7HD	ACCESS	PKG. REST.						
FAU 5-113 URBAN OTHER PRINCIPAL ARTERIAL					GS E					LINE DIAGRAM R.R. 14 50 2 TRACKS DIVISION AVE MD 117A 14 49 ZTI J.C.C. 14 48 MD 117A 14 44 14 39 37 CEDAR AVE. 14 32 MUN. DESHELLUM AVE 14 22 MUN. S. SUMMIT AVE 14 14 MUN. PEONY DR 14 04 MUN. ENT. GAITHERSBURG HS 13 96 13 92 13 90					2-24 I	
															4.5 MED	
															4 ML	
															X 27E	
															J.C.C.	
															4.5 2-24 I	
															NLS BT J.C.C.	
															4.5 15' J MED.	
															2.0 ML 4 ML	
															X	
															2.5 (2.5)	
															NLS BT 5' MED.	
															NLS BT 2.0 ML	
															X	
															3.5 LT	
															1.5 CAT	
															J.C.C.	
															4.5 MED.	
															S.M.L.	
															38' E LT	
X 12' E RT																
J.C.C.																
15' GRS MED.																
4 ML																
X																



