December 28, 1978

### MEMORANDUM

TO:

Mr. James M. Wright District Engineer

District #2

FROM:

T.W. Beaulieu, Chief

Bureau of Highway Statistics

SUBJECT:

Highway Mileage - County

We are forwarding for your information approved copies of HPS-39 Forms for the county roads listed below. These roads will be included in the improvement listings for the calendar year 1978.

Kent County - Co. 256

250 Citesa

Co. 257

Chesapeake Ave. Bayview Drive

By: Clyde P. Hyatt, Chief

Clyde P. Hyatt, Chief Records Statistics Section

Attachments CPH:ELD:gc

THE PERSON LAND TO SERVER TOTAL TRANSPORT STREETH The transfer of the state of th The state of the s

Thought a Country October 16, 1978 Mrs. Eileen Staub Bureau of Highways County Office Building Towson, Maryland 21204 Dear Mrs. Staub: As requested, we are enclosing two copies of our State Highway Milepost Maps and one copy of our Highway Location Reference File for Baltimore County. Should you require additional information please do not hesitate to call this office. Very Truly Yours T.W. Beaulieu, Chief Bureau of Highway Statistics Clyde P. Hyatt, Chief Records Statistics Section (301) 383-4436

Tourse licertum

2-175 2-16 2-154 4-216 2-154 4-216 5-55 3-99 3-100 8-102

September 22, 1978

### MEMORANDUM

TO: Mr. Edward H. Meehan

Acting District Engineer

District #5

FROM: T. W. Beaulieu, Chief

Bureau of Highway Statistics

SUBJECT: Highway Mileage-County

We are forwarding, for your information, approved copies of HPS-39 Forms for the county roads listed below. These roads will be included in the improvement listings for the calendar year 1978.

## Calvert County -

Co. 361 Ben Oak Drive

Co. 362 Past Oak Drive

Co. 363 Live Oak Drive

Co. 364 Black Oak Drive

Co. 365 Gregg Drive

Co. Sos Gregg Direc

Co. 366 Forest Lane

Co. 367 Long Cove Lane

Co. 368 Long Cove Court

Co. 369 Birch Drive

Co. 370 Estate Drive

Co. 371 Timber Court

Co. 372 Ridgeview Drive

Co. 373 Apple Way

Co. 374 Jonathan Drive

Co. 375 Winesap Court

Co. 376 Golden Russett Drive

Co. 377 Horace Ward Road

Co. 378 Skipjack Road

Co. 379 Bugeye Square

Co. 380 Ketch Road

Co. 381 Lord Baltimore Drive

Co. 382 Lord Cecil Drive

Co. 134 Pushaw Road (Name change only)

Co. 16 Boyd's Turn Road (Milegge

Adjustment)

THE WAST WAST WAST were the none to be THE RESERVE OF STREET CO. JAN WELLSTONE AND THE The Land Control of the State o MANUFACTURE OF THE PARTY OF THE

Mr. Edward H. Meehan September 22, 1978 Page 2 Co. 604 Shelton Drive Charles County -Co. 605 Luftschloss Drive Co. 606 James Court Co. 607 Williams Court ORIGINAL SIGNED BY CLYDE P. HYATT By: Clyde P. Hyatt, Chief Records Statistics Section CPH:ELD:dah Enclosures

to be the transfer of the same AND THE REAL PROPERTY AND THE PARTY AND THE DESCRIPTION OF THE PROPERTY OF CLYGE P. HYATTS AND HANDER OF THE PARTY.

2-625 2-785

September 18, 1978

### MEMORANDUM

TO:

Mr. Edward H. Meehan Acting District Engineer

District 5

FROM:

T. W. Beaulieu, Chief

Bureau of Highway Statistics

SUBJECT: Highway Mileage - County

We are forwarding for your information the approved copies of HPS-39 Forms for the county roads listed below. These roads will be included in the improvement listings for the calendar year 1978.

Saint Mary's County - Co 462 Port Place (extension)

Co 674 Elmbrook Drive

Co 675 Wildewood Parkway

Co 676 Rolling Oak Lane

Co 677 Split Oak Place Co 678 Greenacre Lane

Co 679 Pine Needle Court

Co 680 Missouri Avenue Co 681 Flower Drive

Co 682 Monterey Place

Co 683 White Oak Road

Co 684 Magee Drive

Co 685 Enoch Road

Clyde P. Hyatt, Chief Records Statistics Section

TWB:CPH:d

Attachments

THE ROLL OF THE PARTY OF THE PARTY.

ORIGINAL SIGNED BY: CLYDE P. HYATT

By:

Clyde P. Hyatt, Chief Records Statistics Section

CPH:dah

Enclosures

Manual Control of the Park real by the section of the sec Carte Control Control CHICHAL SHARD HAD

T. W. Beaulieu, Chief Bureau of Highway Statistics

Original signed by Clyde P. Hyatt

By:

Clyde P. Hyatt, Chief Records Statistics Section

CPH: jb

Enclosures

emiliant offerteanth . west to the rest of the rest of the property of the rest of . author a lot use men among , no terminole) - Ethnit ship on taker upy blook it Safat auschmon in Alle THE WARREN COMINGE Clyds P. Ryatt

to, Figher's Tork
The control of recipies and the Cost and Ser. The street was a feet and the street of the Clyde F Byett

July 20, 1978

Carroll County Commissioner
225 North Center Street
Westminster, Maryland 21157
Attention: Mr. Larry R. Brown,
Accountant

Re: Highway Mileage - County

Dear Mr. Brown:

In response to your telephone request of July 19, 1978, I am enclosing a copy of Forms SHA-BHS-4, HPS 60 and HPS 60-A.

Should any further assistance be necessary, please do not hesitate to contact this Bureau.

Very truly yours,

T. W. Beaulieu, Chief Bureau of Highway Statistics

Original signed by: Clyde P. Hyatt

By:

Clyde P. Hyatt, Chief Records Statistics Section

CPH:DAB: 1b

Enclosures

THE PERSON NAMED IN COLUMN TWO IS NOT THE OWNER. the man of administration of sometimes of state of state of the state to benefit it will be THERE & SONET

State Highway Administration of Maryland
Office of Planning and Preliminary Englneering


Recopitulation of Urban and Rural Mileoge in Carroll County
as Of December 31, 1977

Farm HPS-60

Town or Special Taxing Area		UR		GE TABULATE	D .	Mileage Excepted	Date of Letter	Tawn mileage an which distribution will be based		
			Munic	ipality	Co	unty	by . Certificate	Requesting Payment*		
	Tatal (2)	State (3)	Earth (4)	Paved (5)	Earth (6)	Paved (7)	(8)	(9)	Parcent (10)	Miles (11)
lampstead	4.46	2.07	00	2.39	.00	.00	.00		.27	2.39
Manchester	7.83	.94	.00	6.89	.00	.00	.00		77	6.89
Hount Airy	9.89	4.20	.00	5.69	.00	.00	.00		.64	5.69
les Windsor	4.98	1.31	.00	3.11	.00	.56	.56		. 35	3.11
Symesville	8.09	1.89	.00	5.85	.00	.35	.35		.65	5.85
Fineytown	11.92	2.01	.00	9.91	.00	.00	.00		1.11	9.91
Union Bridge	7.28	.84	.00	6.44	.00	.00	.00		.72	6.44
Westminster	33.57	6.09	.00	27.04	.00	.44	.44		3.02	27.04
TOTAL	88.02	19.35	.00	67.32	.00	1.35	1.35		7.53	67.32

Tatal Urban hard-surfaced streets maintained by municipalities (Cal. 5)	Percent 7.53	٠	Miles 67.32
Tatal Urban hard-surfaced streets maintained by county (Col. 7)	. 15		1.35
Tatal Rural roads regardless of surface type			825.89
Tatal Urban hard-surfaced streets and county rural mileage			894.56

<sup>\*</sup> Original certificates, revision reports, and capies of letters requesting payment, on file in office of the Bureau of Highway Statistics.




As of January 1, 19 78

## State Highway Administration of Maryland ffice of Planning and Preliminary Engineering Bureau of Highway Statistic

## HIGHWAY MILEAGE ON STATE, STATE TOLL, COUNTY, AND MUNICIPAL SYSTEMS

(1) COUNTY & DISTRICT	(2) TOTAL STATE MILEAGE (5 + 6)	(3) INTERSTATE MILEAGE	(4) PRIMARY MILEAGE	(5) TOTAL PRIMARY MILEAGE (3 + 4)	(6) TOTAL SECONDARY MILEAGE	(7) TOTAL COUNTY MILEAGE	(8) TOTAL MUNICIPAL MILEAGE	(9) TOTAL ALL SYSTEMS (2 + 7 + 8)
Dorchester	138.21		16.95	16.95	121.26	562.32	58.77	759.30
Somerset	102.08		20.28	20.28	81.80	334.82	20.54	457.44
Wicomico	159.66		42.60	42.60	117.06	648.43	116.66	924.75
Worcester	202.39		70.46	70.46	131.93	483.21	86.82	772.42
DISTRICT #1	602.34		150.29	150.29	452.05	2,028.78	282.79	2,913.91
Caroline	155.20		16.47	16.47	138.73	464.70	41.28	661.18
Cecll	228.52	18.56	56.62	75.18	153.34	492.47	46.86	767.85
Kent	173.81		13.07	13.07	160.74	236.41	18.17	428.39
Queen Annes	209.13		52.57	52.57	156.56	451.72	12.27	673.12
Talbot	134.16	1-81	30.47	30.47	103.69	339.89	51.22	525.27
DISTRICT #2	900.82	18.56	169.20	187.76	713.06	1,985.19	169.80	3,055.81
Montgomery	362.69	39.25	12.38	51.63	311.06	1,618.49	226.16	2,207.34
Prince Georges	343.67	48.28	56.60	104.88	238.79	1,278.90	434.00	2,056.5
DISTRICT #3	706.36	87.53	68.98	156.51	549.85	2,897.39	660.16	4,263.9
Baltimore	393.26	78.86	44.26	123.12	270.14	2,181.59		2,574.8
Horford	286.96	18.34	26.39	44.73	242.23	769.82	105.21	1,161.9
DISTRICT #4	680.22	97.20	70:65	167.85	512.37	2,951.41	105.21	3,736.8
Anne Arundel	341.05	35.84	60.75	96.59	244.46	1,288.48	77.58	1,707.1
Calvert	114.09		41.81	41.81	72.28	246.55	15.81	376.4
Chorles	237.82		38.94	38.94	198.88	402.84	14.83	655.4
Saint Marys	198.02		26.77	26.77	171.25	425.79	4.41	628.2
DISTRICT \$	890.98	35.84	168.27	204.11	686.87	2,363.66	112.63	3,367.2
Allegany	185.88		40.54	40.54	145.34	541.92	183.42	911.2
Garrett	198.31		63.98	63.98	134.33	698.02	53.24	949.5
Washington	299.40	50.96	6.41	57.37	242.03	716.54	176.82	1,192.7
DISTRICT 6	683.59	50.96	110.93	161.89	521.70	1,956.48	413.48	3,053.5
Carroll	221.91	1.63	32.01	33.64	188.27	827.24	67.32	1,116.4
Frederick	367.09	35.99	49.00	84.99	282.10	1,039.52	146.27	1,552.8
Howard	188.83	31.11	22.64	53.75	135.08	527.41		716.2
DISTRICT #7	777.83	68.73	103.65	172.38	605.45	2,394.17	213.59	3,385.5
Baltimore City	11.74	8.51	3.23	11.74			1,887.20	1,898.9
GRAND TOTAL	5,253.88	367.33	85 20	1,212.53	4,041.35	16,577	3,844.86	25,675.8



# State Highway Administration of Maryland Office of Planning and Preliminary Engineering Bureau of Highway Statistic

## Summary of Urban Mileage by Systems


bno

County Rural Mileage by Counties as of December 31, 1977

June, 1978

			Total Urban Mi	leage and County	Rural Mileage				
			Rurai	Total mileage on which distribution					
	·	Mu	nicipal	Co	unty		County	will be	based *
County (1)	State (2)	Earth (3)	Paved (4)	Earth (5)	Paved (6)	Total (7)	Турез. (8)	Miles (9)	Percent (10)
Allegany	15.70	.63	182.79	.00	2.50	201.62	539.42	724.71	3.41
Anne Arundel	10.11	.00	77.58	.00	.41	88.10	1,284.07	1,356.06	7.27
Baltimore	.00	.00	.00	.00	.00	.00	2,181.59	2,181.59	11.77
Calvert	4.88	.23	15.58	.00	1.18	21.87	245.37	262.13	1.4!
Caroline	13.81	. 05	41.23	.00	3.71	58.80	460.59	505.93	2 73
Corroll	19.35	.00	67.32	.00	1.35	88.02	825.89	894.56	4.83
Cecii	25.06	.25	46.61	.00	1.09	73.01	491.38	539.08	2.01
Charles	5.62	.00	14.83	.00	3.36	23.81	399.48	417.67	2.05
Dorchester	12.22	.62	5R.15	.00	5,28	76.27	557.04	(20.47	9.20
Frederick	32.54	. 62	145.65	.00	1.72	180.53	1,037.80	1,185.17	1,211
Garrett	10.97	. 98	52.26	.00	9.12	73.33	688.90	750.28	iq ,
Harford	18.58	.03	105.18	.00	1.37	125.16	768.45	875.00	14 - i -
Howard	.00	.00	.00	.00	.00	.00	527.41	527.41	2.95
Kent	10.28	.00	18.17	.00	4.20	32.65	232.21	254.58	1.37
Montgomery	37.90	.00	226.16	.00	8.87	272.93	1,609.62	1,844.65	9.95
Prince Georges	58.28	.43	433.57	.00	16.08	508.36	1,262.82	1,712.47	9.24
Queen Annes	8.84		12.27	.00	.72	21.83	451.00	463.99	2.10
Saint Mary's	3.43	.00	4.41	.00	1.06	8.90	424.73	430.20	2.32
Somerset	4.43	.15	20.39	.00	.15	25.12	334.67	355.21	1.92
Tolbot	20.00	.00	51.22	.00	4.13	75.35	335.76	391.11	2.11
Washington	18.00	.59	176.23	.00	5.05	199.87	711.49	892.77	4.62
Wicomico	17.35	.20	116.46	.00	27.43	161.44	621.00 ,	764.89	4.13
Worcester	24.49	.00	86.82	.00	.02	111.33	483.19	570.0 <b>3</b>	3.09
Iotal	371.84	4.78	1,952.88	.00	98.80	2,428.30	16,478.28	18,529.96	100.00

Form HPS 60-A



6-1665 June 22, 1978 Mr. Donald R. Dunker, Jr. Director, Public Works and Re: HIGHWAY MUCKETER Transportation County Administration Building Room 3090 Upper Marlboro, Maryland 20870 Dear Mr. Dunker: On June 16, 1978 our field inventory party completed the inventory of all roads within the confines of Prince George's County. As a result of this inventory we have found that a number of roads are not being credited to the county by this office. The roads in question appear in your Road District Listing of county maintained roads as of June 6, 1977. In order for us to credit the additional mileage to the county it will be necessary for you to affix your signature on the attached HPS-20 Road Improvement Report and return it to this office. You will note that individual road mileages are the result of the field verification recently completed by our field personnel. In the event you find any discrepancies or have any questions regarding this report, please feel free to contact this office at any time. Very truly yours. T. W. Beaulieu, Chief Bureau of Highway Statistics Original signed by: Clyde P. Hyatt By: Clyde P. Hyatt, Chief Records Statistics Section CPH: 1b Attachment

LIL Prompt to Simon Vill from the charge to the local of their famous even by whenever a little ac to be expensed. the transmission of the state of the selection of the sel and if Social princip and consequently injustificate and returns as any not return of consequenced and the TSS temparate also my community open within all year and proposition or meat to have laufely fluid mant some first only addition of the constitution of the con after information the department of the communication of the first that the state of the communication of the comm bons to Isnter' STAVE S SAME

### ROAD IMPROVEMENT REPORT

SHA 51.3-23 Rev. 9/74 HPS - 20

Page 1 of 2

.H.A. District No.		City or Town
County	Prince George's	For Colendar Year Ending


ROAD	1000	LOC	ATION	DESIG-			CHANGE	MADE IN	1	WILL	AGE	
NUMBER	ROAD NAME	FROM	10	ON MAP	MILES	TYPE	WIDTH	SYS'	SYSTEM TO		ABAN- DONED	REMARKS
(1)	(2)	(	3)	(4)	(5)	(6)	(7)	(8)	(9)	(10)	(11)	(12)
5-0340	Rees La.	Lisborough R	dRd. End N.		0.11	I	26	O.P.	Co.	0.11		
5-0341	Castle Ct.	Lisborough R	dC/D/S		0.04	I	26	O.P.	Co.	0.04		
1-0746	Julie Pl.	Julie LaBrooklyn Br. Rd			0.06	F	20	O.P.	Co.	0.06		
2-0330	Jennifer St.	59th AveRd	. End E.		0.02	I	30	0. P.	Co.	0.02		
1-0591	Caroline Ave.	C/D/S-Rd. En	d E.		0.10	I	26	O.P.	Co.	0.10		
3-0946	Fanwood Ct.	Waterford Dr	C/D/S		0.04	I	26	O.P.	Co.	0.04		
2-0151	Daimler Dr.	Md. 214-C/D/	S		0.14	I	36	O.P.	Co.	0.14		
2-0642	Willow Hill Dr.	Rd. End WH	ill Rd.		0.06	I	36	O.P.	Co.	0.06		
3-0620	Virginia Ct.	Woodland Blv	dC/D/S		0.11	I	26	O.P.	Co.	0.11		
3-0608	Woodland Ct.	Woodland Blv	dC/D/S	4	0.10	I	26	O.P.	Co.	0.10		
3-0228	Sutler Dr.	Iverson St	Rd. End S.		0.01	I	26	O.P.	Co.	0.01		
4-0052	Loch Caron Cir.	Swan Harbour	RdC/D/S		0.07	I	26	0.P.	Co.	0.07		
3-0104	Glenn St. *	Navy Day Dr.	-Navy Day Pl.		0.21	F	18	O.P.	Co.	0.21		*Listed as Glenn D
3-0005 *	24th Av. Ct.?	24th Ave. (3-	0005)-C/D/S		0.02	I	26	0.P.	Co.	0.02		*Not listed as in-
												cluding Ct. but
												shown on map as Co
3-0103-B	Gaither St. Ct.	Gaither St.	- C/D/S		0.02	I	26	O.P.	Co.	0.02		
2-0535	Elder St.	Yolanda Ave.	-Rd. End W.		0.06	I	16	0.P.	Co.	0.06		
5-0333	Carroll Way	Osborne Rd	Rd. End S.		0.07	I	24	O.P.	Co.	0.07		
5-0334	Carroll Ct.	Carroll Way-	C/D/S		0.18	I	24	0.P.	Co.	0.18		
			TOTALS									

It is hereby certified by the undersigned that the additions and revisions reported each year perrain to roads legally a pan of the country and or municipal road system and title to some is vested in the constituted authorities of the political subdivision for which the report is filed. It is further certified that all roads reported herein shall be at least 30 feet wide at as specified in Section 145 of Article 25 of the Annotated Code of Maryland (1473 Replacement Volume)

Prepared By:	
Official Tirle:	
Approved By:	
Official Title:	

Date: _	 	

Date: \_



### ROAD IMPROVEMENT REPORT

SHA 51.3-23 Rev. 9/74

HPS - 20

Proge 2 of 2

S.H.A. Distric	I No.	

City or Town

County Prince George's

For Calendar Year Ending

	ROAD NAME	LOCATION		DESIG-		CHANGES MADE IN				MILE	AGE	
ROAD NUMBER		FROM	10	NATIONS ON MAP	MILES	TYPE	WIDTH	SYST		ADDI-	ABAN-	REMARKS
				(4)				FROM	10	TIONS	DONED	
(1)	(2)	(3)	(3)		(5)	(6)	(7)	(8)	(9)	(10)	(11)	(12)
5-0365	Rose Dr.	Gadsen RdRd.	. End E.		0.08	I	24	O.P.	Co.	0.08		
5-0026	Bradley La.	Old Branch Ave	eRd. End W.		0.17	G	14	0.P.	Co.	0.17		
3-0482	Beech P1.	Beech RdRd.	End S.		0.30	I	46	0.P.	Co.	0.30		
3-0378	Delmar Ave.	Leisure DrDa	anville Dr.		0.21	I	26	O.P.	Co.	0.21		
2-0521	Wynnleigh Rd.	Quarry AveRo	d. End W.		0.06	I	26	0.P.	Co.	0.06		
3-0633	Blacksnake Dr.	Rocky Mount. 1	Dr19th Ave.		0.21	I	26	O.P.	Co.	0.21		
3-0635-B	Callaway St.	Beaman PlRd	. End N.		0.13	I	26	O.P.	Co.	0.13		
5-0404	Oscar Ct.	Kingston Dr	C/D/S		0.03	I	26	O.P.	Co.	0.03		
3-0429	Oakland Way	Auth RdRd. I	End		0.20	F	20	O.P.	Co.	0.20		
5-0309	Antioch St	Rd. End SRd.	. End N.		0.06	I	26	O.P.	Co.	0.06		
5-0313	Tyre St.	Tiberias Dr	Antioch St.	1	0.22	I	26	0.P.	Co.	0.22		
5-0310	Assisi St.	Tiberias Dr1	Rd. End W.		0.06	I	26	0.P.	Co.	0.06		
5-0311	Assyria St.	Tiberias DrI	Rd. End W.		0.03	I	26	0.P.	Co.	0.03		
5-0312	Tiberias Dr.	Fairhaven Ave.	Rd. End		0.24	I	26	0.P.	Co.	0.24		
		T	OTALS		3.42					3.42		

It is hereby certified by the undersigned that the additions and revisions reported each year pertain to roads legally a part of the county and or municipal road system and title to some is vested in the constituted authorities of the political subdivision for which the report is filed. It is further certified that all roads reported herein shall be at least 30 feet wide or as specified in Section 145 of Article 25 of the Annotated Code of Maryland (1273 Reprocement Valume).


Prepored By: \_\_\_\_\_

Approved By:

Official Title:

Date:

Date:



June 9, 1978

#### MEMORANDUM

TO:

Mr. John D. Raley, Jr.

Resident Maintenance Engineer

Calvert County

FROM:

Mr. T. W. Beaulieu, Chief Bureau of Highway Statistics

SUBJECT: Highway Mileage - County

Enclosed is the County and OP mileage tabulations for Saint Mary's County that you requested.

Should you desire additional information, do not hesitate to contact this office.

Original signed by: Clyde P. Hyatt

By:

Clyde P. Hyatt, Chief Records Statistics Section

CPN:ELD: jb

Enclosures

and Semite Landatro Clyde P Hystr

May 24, 1978 MEMORANDUM Mr. James M. Wright TO: District Engineer - District #2 FROM: Mr. T. W. Beaulieu, Chief Bureau of Highway Statistics SUBJECT: Highway Mileage - County We are forwarding, for your information, approved copies of HPS-39 Forms for the county roads listed below. These roads will be included in the improvement listings for calendar year 1978. Talbot County -Co. 173 Trippe Road (Extension) Co. 311 Grasswell Road Co. 312 Graves Road Co. 313 Dogwood Harbor Road Co. 314 Tuckahoe River Road Co. 315 Belmont Drive Co. 316 Development Road Co. 317 County Wharf Road Co. 318 Summit Street Co. 319 River Road Co. 320 Parsonage Lane Co. 321 Poplar Lane Co. 322 Arcadia Shores Ext. Co. 323 Balls Creek Road Co. 324 Boat Landing Road Co. 325 Public Landing Road Co. 326 King Road Co. 327 Nelson Point Road Co. 328 Saulsbury Road Co. 329 Sanger Road Co. 330 Mount Pleasant Ext. Original signed by: Clyde P. Hyatt By: Clyde P. Hyatt, Chief Records Statistics Section CPH:ELD: 1b Enclosures

THE PARTY OF THE P HE SES and Domes Landy in

11-835, 11-955, 4-975 € 3-1025 May 3, 1978 MEMORANDUM TO: Mr. Edward H. Meehan Acting District Engineer District #5 FROM: Mr. T. W. Beaulieu, Chief Bureau of Highway Statistics SUBJECT: Highway Mileage - County We are forwarding, for your information, the approved copy of HPS-39 Form deleting "Old Hermansville Road", Co. 587, from the maintenance system of St. Mary's County. The deleted mileage will be reflected in the new mileage tabulations for calendar year 1978. Also enclosed is the approved copy of HPS-39 Form for "Country Lane", Co. 603, in Charles County. This road mileage will be included in the tabulations for calendar year 1978. Original signed by: Clyde P. Hyatt By: Clyde P. Hyatt, Chief Records Statistics Section CPH: ELD: 1b Enclosures

terior profitment of a way : mo bemais Usnighm) Clyde F Ayatt Company of the State of the Sta

April 4, 1978

MEMORANDUM

TO: Mr. James M. Wright
 District Engineer - District #2

FROM: Mr. T. W. Beaulieu, Chief
 Bureau of Highway Statistics

SUBJECT: Highway Mileage - County

We are forwarding, for your information, approved copies of HPS-39 Forms for the county roads listed below. These roads will be included in the improvement listings for calendar year 1978.

Cecil County - Co. 368 Arbutus Street (Extension)

Co. 398 Peppermint Drive W. (Extension)

Co. 476 Avalon Avenue (Extension)

Co. 480 Ballantrae Drive (Extension)

Co. 481 Kirkcaldy Drive (Extension)

Co. 524 Fox Chase Manor WALLAC

Co. 525 Andora Drive

Co. 526 Kennedy Avenue Blod.

Co. 527 Terry Avenue

Co. 528 Kimberly Road Will

Co. 529 Middlecroft Road

Co. 530 Springfield Drive

Co. 531 Woodview Lane

Co. 532 Downing Drive

Co. 533 James Court

Co. 534 Jenkins Road

Co. 535 Lochcarron Drive

Co. 536 Megan Circle

Co. 537 Clover Road

Co. 538 Greenwood Street

Please note that we are holding the HPS-39 Form for Vanderlyn Drive. Our field personnel report that this road was not built as indicated. We will check this road next year, and if constructed by then, will be included in next year's improvement report.

QRIGINAL SIGNED 84:

By:

Clyde P. Hyatt, Chief Records Statistics Section

CPH: ELD: jb

Enclosures

STOP HERV SERVER PROPERTY NEWSCALE TAMES OF REAL PROPERTY.

April 4, 1978

### MEMORANDUM

TO:

Mr. Edward H. Meehan Acting District Engineer

District #5

FROM:

Mr. T. W. Beaulieu, Chief Bureau of Highway Statistics

SUBJECT:

Highway Mileage - County

We are forwarding for your information approved copies of HPS-39 Forms for the county roads listed below. These roads will be included in the improvement listings for calendar year 1978.

> Charles County - Co. 372 Garner Avenue (Extension) Co. 375 Clark Avenue (Extension) Co. 582 Fairbanks Court Co. 583 Filmore Road Co. 584 Hamlin Lane Co. 585 Hamlin Road Co. 586 Tompkins Lane Co. 587 Tyler Court Co. 588 Van Buren Court Co. 589 Cambridge Road Co. 590 Harvard Court Co. 591 Harvard Road Co. 592 University Drive Co. 593 University Place Co. 594 Princeton Lane Co. 595 Pembroke Court Co. 596 Holyoke Court Co. 597 Cornell Court Co. 598 Cornell Lane Co. 599 Stone Court Co. 600 Deborah Drive Co. 601 Denise Lane Cp. 602 Lowell Road

> > ORIGINAL SIGNED BY!

By:

Clyde P. Hyatt, Chief Records Statistics Section

CPH:ELD: 1b

Enclosures

the best of the street of PRO Mer's treet best best in any other age. ONE CHANGE DANIES IN TRAVE A SULED

Authority II. Marketta All the death of the company of the property from the first the contract of the first term of the contract of the Timely, bent to the the the time of the time to the bigging of the times, the time to the THE WINDOW ASSESSED.



## Maryland Department of Transportation

State Highway Administration

Hermann K Internann Secretary

NOOLENEKANIK

Admin's Caltrider

M. S. Caltrider

March9, 1978

PLEASE REPLY TO:
OFFICE OF DISTRICT ENGINEER
P.O. BOX 160
PRINCE FREDERICK, MARYLAND 20678

### MEMORANDUM

TO:

Mr. Frederick J. Gottemoeller, Director

Office of Planning & Preliminary Engineering

FROM:

E. H. Meehan

Acting Highway District Engineer

SUBJECT:

Country Lane

Charles County

Enclosed is a request from the County Commissioners of Charles County to accept the subject road into the County System. Also enclosed are Road Condition Survey Report and plat.

It is recommended that the above named road be accepted into the County Roads System.

EHM: lh

Encls.

cc: Mr. Wallace Beaulieu


County Commissioners of Charles County

Mr. T. W. Hall



MAR 13 1978

PLANTON & PRELIMINARY ENGINEERING



RAYMOND T. TILGHMAN, PRESIDENT ELEANOR F. CARRICO JAMES F. DENT



# Charles County Department of Jublic Morks

P. O. BOX B LA PLATA, MARYLAND 20646 (301) 934-8141 OR D.C. 870-3000

February 23, 1978

Mr. E.H. Meehan
District Engineer
State Highway Administration
P.O. Box 160
Prince Frederick, Maryland 20678

RE: Country Lane File #321

Dear Mr. Meehan:

This is to inform you that deeds, for acceptance of the referred road, have been executed and recorded in the land records of Charles County at Liber 556 Pages 252, 254, and 256, February 3, 1978.

Accordingly, we are requesting that the road be accepted into the County system of highways for maintenance by the State Highway Administration.

Country Lane

Feet 4385'

Miles 0.83 R.O.W. Variable

We are forwarding three (3) copies of the plats by copy of this letter to Mr. Thom Hall, Resident Maintenance Engineer, State Highway Administration, Charles County, Maryland.


Very truly yours,

County Commissioners Charles County, Maryland

Raymond T. Tilghman, President

RCL: mcw

Enclosure



ALL AND THE WAY TO SHARE THE PARTY OF THE PA THE RESIDENCE

February 16, 1978

### MEMORANDUM

TO:

Mr. James M. Wright District Engineer

District #2

FROM:

Mr. T. W. Beaulieu, Chief Bureau of Highway Statistics

SUBJECT: Highway Mileage - County

We are forwarding, for your information, approved copies of HPS-39 Forms for the county roads listed below. These roads will be included in the improvement listings for calendar year 1978.

Talbot County - Co. 303

Co. 303 Discovery Drive
Co. 304 High Banks Drive
Co. 305 High Banks Terrace
Co. 306 Love Days Lane

Co. 307 Oyster Bank Terrace

Co. 308 Dover Acres

If additional information is required please contact this office.

ORIGINAL SIGNE

By:

Clyde P. Hyatt, Chief Records Statistics Section

CPH:ELD:jb

Enclosures

THE RESIDENCE SEEK .

IN UP 18 . The second state of the second se The same same same as a THE SHOP IN THE

WARE TENNISH COMPANY AND STREET

### County Roads - 1977

1) Fox Chase Manor - Section I, Fourth District Plat Book WAS 2/56

Fox Chase Drive - .26 mile - from Md. Route 213 to second intersection of Andora Drive 50' R/W - 20' blacktop parking with 5' shoulders

Andora Drive - .28 mile - loop road off of Fox Chase Drive 50' R/W - .20' blacktop paving with 5' shoulders

2) Manchester Park - Section VII-A, Third District Plat Book WAS 5/22

Kennedy Blvd- .06 mile - from intersection with Avalon Ave.

(to connect in future with existing County Road
3373) 60' R/W - 24' blacktop paving with
7' shoulders

Avalon Avenue - .09 mile - extension of existing County Road 3476. 60' R/W - 24' blacktop paving with 7' shoulders

Terry Avenue - .04 mile - from intersection with Avalon Avenue. 50' R/W - 20' blacktop paving with 5' shoulders.

3) Woodcrest Shores - Section I - Fifth District Plat Book WAS 5/27F


Kimberly Circle - .19 mile - from intersection with Plum Point Road to end of cul-de-sac. 50' R/W - 20' blacktop paving with 5' shoulders

4) Middlecroft - Sections I & II - Fourth District Plat Book WAS 5/14 & 5/15

Middlecroft road - .47 mile from intersection with Middle Road 60' R/W - 24' blacktop paving with 7' shoulder:

5) Calvert Acres - Section I - Fourth District Plat Book WAS 4/62

Springfield Drive - .14 mile from intersection with Md.
Route 273. 60' R/W - 24' blacktop
paving with 7' shoulders.



County Road - 1977 (continued) 6) Farmcrest - Section I - Ninth District Plat Book WAS 5/48 Woodview Lane - .12 mile from intersection with Dr. Miller Road to end of cul-de-sac. 50' R/W - 20' blacktop paving with 5' shoulders

7) Crestwell Forest - Sections I & II - Second District

Downing Drive - .37 mile from intersection with Towne Point Road to end of cul-de-sac. 60' R/W - 20' blacktop paving with 5' shoulders

James Court - .09 mile from-intersection with Downing Drive to end of cul-de-sac. 50' R/W - 20' blacktop paving with 5' shoulders.

Jenkins Road - .25 mile from intersection with Downing Drive 50' R/W - 20' blacktop paving with 5' shoulders.

Vanderlyn Drive - . 04 mile from intersection with Jenkins Road. 50' R/W - 20' blacktop paving with 5' shoulders.

8) Highlands - Section II - Fourth District - Plat Book WAS 5/12

Kirkcaldy Drive - .31 mile - extension of existing county road #3481. 60' R/W - 30' blacktop paving with curb and gutters.

Ballantrae Drive - . 19 mile - extension of existing County Road #3480 to intersection with Kirkcaldy Drive. 50' R/W - 24' blacktop paving with curb and gutters.


Lockcarron Drive - .22 mile from intersection with Kirkcaldy Drive. 50' R/W - 24' blacktop paving with curb and gutters.

Megan Circle - .05 mile-from intersection with Kirkcaldy Drive. 50' R/W - 24' blacktop paving with curb and gutter.

9) Greenfield Acres - Section I - Sixth District - Plat Book WAS 2/6 West

Peppermint Drive/- .05 mile - extension of existing County Road #3398 50! R/W - 20! surface treated road

Clover Road - .10 mile from intersection with Peppermint West 50! R/W - 20! surface treated road



Provide a problem of the property of the party of the property of the party of the ALL NOTE AND ADDRESS OF THE PARTY OF THE PAR THE PURPLE AND ADDRESS OF 71 1079 4

## MARYLAND STATE POLICE Pikesville, Maryland 21208


TO Mr. Clyde Hyatt	DATE January 25,1978		
FROM Dolores T. Mays - Fatality Analyst	- Maryland State Police		
XX For your information  As requested  Approve and return  Note and return  See me	Take charge of  For additional information  For comment/recommendation  Give me facts so I can answer  Prepare reply for my signature		

I have received the first list of TA-1 classifications and I am very grateful. Please find enclosed another list. I will be submitting one more list with approximately thirty requests and that will finish 1977.

Thank you again,


Tolores!

Form 17




cc .	COUNTY	ROUTE #	REFERENCE RT	LOG MILE
81	24	2100 blk of Patapsco Ave	2200 HollinsferryE	/B from Patapsaco hen 4 ft w/Hollins.
82	15	IS 0495	MD 0097	10.54
83	16	Balto/Wash Pkwy		Vehicle, N/B
85	02	Rt 648	Goodluck Rd. Henson Rd.	200 ft N. of Henson Rd.
86	16	IS 0495	co 0087	17.96
87	02	OP 0689	CO 2449	00.00
88	16	MD 0556	CO 0064	00.39
92	21	US 0040	co 0011	04.98
93	03	MD 0700	CO 4500	01.21
94	13	IS 0095	MD 0032	04.22
95	21	MD 0066	Blackrock Rd.	Intersection
97	1 2	MD 0755	CO 0522	00.56
98	15	MU 2110 %	MU 3150 (Rockville	2) 00.20
99	16	CO 0599	co 1030	05.04
00	24	100 blk Cross	Light St.	S/B on Light, making Left on Cross
01	16	MD 0214	co 0076	03.47
02	16	Balto/Wash Pkwy	N/of Md. Rt 193	Vehicle N/B
03	06	MD 0032	CO 0547	10.67
04	24	700 E. Coldspri	ng S/E corner of	
05	17	MD 0290	Wrenwood Ave MD 0544	03.72
06	08	MD 0225	CO 0477	07.44
07	06	MD 0027	MD 0482	22.09
09 .	12	CO 047.6	B&O RR	01.58
513	09	us 0050	MD 0016	02.48
5 <b>15</b>	03	MD 0150	co 4597	00.36


.




vcc	COUNTY	ROUTE #	REFERENCE RT	LOG MILE
5 6 7	01	MD 0051	W. Va. State Line	25.79
5 = 3	20	US 0050	CO 0101	14.82
5 - 9	11	US 0048	CO 0187	
570	15	. CO 0141	MD 0118	1
571	- 18	MD 0246	CO 0275	00.98
573	04	CO 0036	CO 0200	00.72
574	21	MD 0057	CO 0078	03.17
575	13	US 0001	MD 0477	10.56
576	10	MD 0077	CO 0081	09.32
577	02	CO 2420	MD 0002	00.00
573	02	MD 0002	CO 0414	41.51
581	23	US 0113	CO 0032	06.19
583	08	MD 0257	CO 0243	04.88
585	03	IS 0070	CO 2000	02.34
585	02	CO 3634	CO 4000	01,28
587	24	Unit blk of E. Lombard XXXXXXXXXXX	S. Charles	Intersection
28 <b>x</b> X			CO 0024	13.35
589	16	MD 0197		, all of
590	06	MD 0194	CO 0022	02.48
591	13	MD 0175	CO 0991	00.00
593	15	CO 4241	(Gaithersburg)	00.15
594	24 ~	6400 Pulaski	North Point	39 ft west of North Point
595	06	US 0140		14.86
596	18	MD 0005		47.30
598	16	Balto/Wash Pl	cwy Ramp to MD 202	
599	24	2500 Gwynns I	Falls Tioga Pkwy	eastbound on Gynns Falls when 350 ft east of Tioga
600	02	MD 0002	CO 0164	40.43
601	17	US 0301	CO 0150	17.04
		augustinik		22.15



603	16	US 0050	Anacost River Bridge	Started in Md., ended in D.C.
604	10	MD 0180	MD 0478	00.43
605	02	MD 0258	on on on on on a	00.31
606	03	CO 2400	CO 2501	01.37
607	15	CO 0505	CO 0508	00.00
608	16	MD 0214	MD 0978	11.28
609	03	IS 0695	MD 0129	13.76
610	16	IS-0695 IS-495	IS 0295	26.00
612	16	MD 0414		00.62
614	16	Ç0 0232	CO 0252	01.45
615	07	MD 0279	MD 0316	01.81
616	03	CO 4158	CO 4157	00.55
617	03	CO 3807	co 3600	00.88
619	24	200 blk North	Calvert	W/B on North, when 201 ft eas
			4	of Calvert
620	21	US 0040	MD 0063	33.63
621	10	US 0015	MD 0550	.2 mi N. of 550
623	15	MD 0355	MU 0010 (Bethesda)	00.20
624	07	MD 0213	CO 0183	24.81
625	10	CO 0213	CO 0208	00.96
626	23	CO 0304	MD 0311 37/	03.71
627	12	US 0001	MD 0152	01.35
628	06	MD 0026	MD 0850	12.04
629	10	US 0015	CO 0071	31.30
630	16	US 0301	MD 0408	14.80
631	02	MD 0175	CO 1020	03.81
632	06	US 0140	CO 0775	15-65
633	02	US 0050	Bridge over Severn River	11.21
63.5	03	MD 0041	CO 3482	01.73
636	06	MD 0088	MD 0030	00.00
HE IS				n with the square




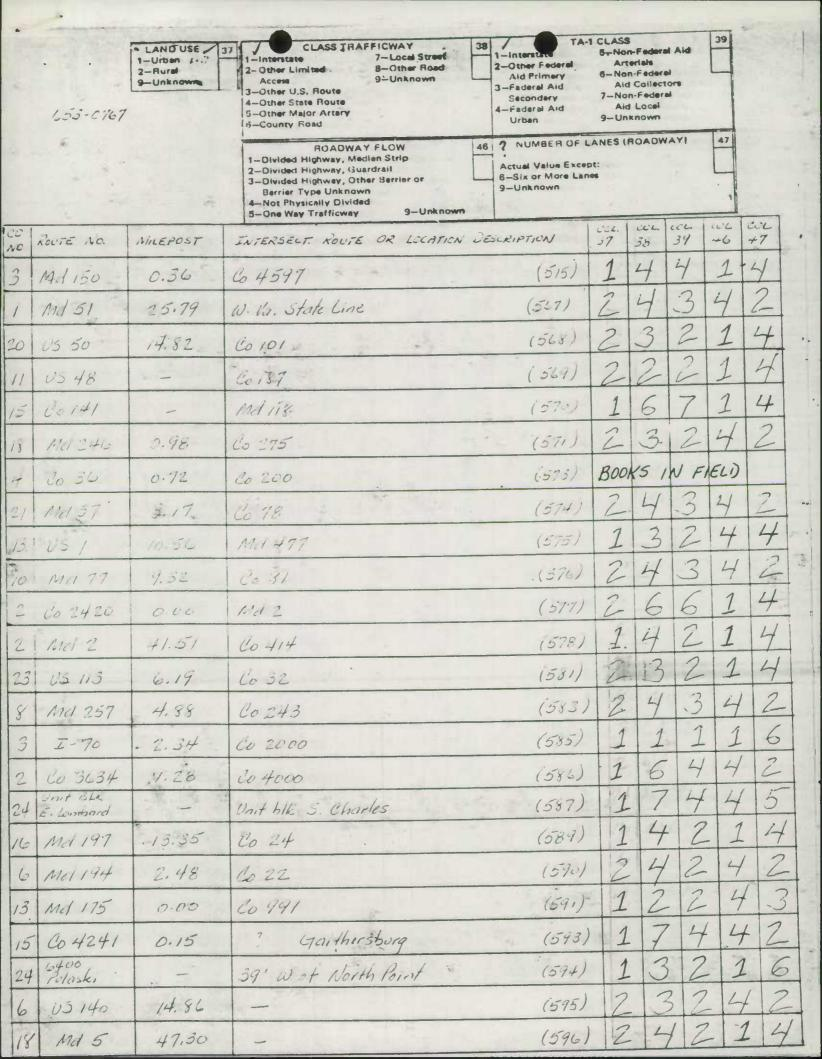
-					
637		5	MD 0396	CO 1854	01.03
638		6	MD 0210	CO 0121	01.06
639	1	6	_ IS 0495	CO 0123	02.97
640	2	4	600 blk Radnor	York Rd.	E/B on Radnor when 82 ft from
				- 10	York
641	1	16	MD 0501	MD 0500	01.69
642	2 1	17	US 0050	CO 0161	10.68
643		16	MD 0495	MD 0202	11.11
KXX		KX			10
645		03	CO <del>1912</del> 1922	CO 1917	00.45
646		15	US 0029	CO 0701	02.87
64		06	US 0140	MD 0879	01.17
64		21	CO <del>0176</del> -0178	CO 0684	01.39
64		16	IS 0495,	MD 0202	11.11
65	0	16	MD 0223	OP 0508(Melwood)	11.63
65	1	15	co 0097	CO 2724	01.68
		The second secon			
65	2	24	4000 blk Erdm	an Bonview	Intersection
65		10	US 0015	an Bonview CO 0074	Intersection 34.22
	3				
65	3	10	US 0015	co 0074	34.22
65	3 4 5	10	us 0015 -	co 0006	34.22
65	3 4 5	10 16 22	US 0015 ** US 0001 MD 0346	co 0074 co 0006 co 0327	34.22 11.72 06.43 11.11
65	3 4 5 6 6 6 7	10 16 22 16	US 0015 - US 0001 MD 0346 IS 0495	CO 0074 CO 0006 CO 0327 MD 0202	34.22 11.72 06.43 11.11
65 65 65 65	3 4 5 6 6 6 7	10 16 22 16 15	US 0015 US 0001 MD 0346 IS 0495 IS 0270	CO 0074  CO 0006  CO 0327  MD 0202  Ramp from MD 10	34.22 11.72 06.43 11.11 9 00.37
65 65 65 65	3 4 5 6 6 6 7 5 8	10 16 22 16 15	US 0015 - US 0001  MD 0346  IS 0495  IS 0270  MD 0286	CO 0074  CO 0006  CO 0327  MD 0202  Ramp from MD 10  CO 0317	34.22 11.72 06.43 11.11 9 00.37 01.88
65 65 65 65	3 4 5 6 6 6 7 6 8 8 8 8	10 16 22 16 15 07 XK	US 0015  US 0001  MD 0346  IS 0495  IS 0270  MD 0286  WEXEENE	CO 0074  CO 0006  CO 0327  MD 0202  Ramp from MD 10  CO 0317	34.22 11.72 06.43 11.11 9 00.37 01.88
65 65 65 65 65	3 4 5 6 6 6 7 6 8 8 8 8	10 16 22 16 15 07 XK 16 10 08	US 0015  US 0001  MD 0346  IS 0495  IS 0270  MD 0286  MMXNEXE  US 0301	CO 0074  CO 0006  CO 0327  MD 0202  Ramp from MD 10  CO 0317  CO. Rt # unknow (Pointer Ridge	34.22 11.72 06.43 11.11 9 00.37 01.88
65 65 65 65 65 66 66	3 4 5 5 6 6 6 7 5 8 8 8 8 8 8 9 6 0	10 16 22 16 15 07 XK- 16 10	US 0015  US 0001  MD 0346  IS 0495  IS 0270  MD 0286  MEXERNE  US 0301  US 0015	CO 0074  CO 0006  CO 0327  MD 0202  Ramp from MD 10  CO 0317  CO. Rt # unknow (Pointer Ridge MD 0028	34.22 11.72 06.43 11.11 9 00.37 01.88 n 20.82 Dr) 00.37 03.71 33.30
65 65 65 65 65 66 66 66	3 4 5 6 6 6 7 5 8 8 8 8 8 8 8 6 6 6 6 6 6 6 6 6 6 6 6	10 16 22 16 15 07 XK 16 10 08	US 0015  US 0001  MD 0346  IS 0495  IS 0270  MD 0286  MMXNEXE  US 0301  US 0015  CO 0133	CO 0074  CO 0006  CO 0327  MD 0202  Ramp from MD 10  CO 0317  CO. Rt # unknow (Pointer Ridge MD 0028  CO 0141  MD 0589	34.22 11.72 06.43 11.11 9 00.37 01.88 n 20.82 Dr) 00.37 03.71 33.30 S/B Dundalk
65 65 65 65 66 66 66	3 4 5 6 6 6 7 6 8 8 8 8 8 6 6 6 6 6 6 6 6 6 6	10 16 22 16 15 07 XK- 16 10 08 23 24	US 0015  US 0001  MD 0346  IS 0495  IS 0270  MD 0286  MEXERNE  US 0301  US 0015  CO 0133  US 0113  1000 blk Dund	CO 0074  CO 0006  CO 0327  MD 0202  Ramp from MD 10  CO 0317  CO. Rt # unknow (Pointer Ridge MD 0028  CO 0141  MD 0589  lalk Odonnell St.	34.22 11.72 06.43 11.11 9 00.37 01.88  n 20.82 Dr) 00.37 03.71 33.30  S/B Dundalk when 18 ft. N/Odox
65 65 65 65 66 66 66	3 4 5 6 6 7 6 8 8 8 8 8 8 6 6 6 6 7 6 6 6 6 6	10 16 22 16 15 07 <b>XK</b> 16 10 08 23	US 0015  US 0001  MD 0346  IS 0495  IS 0270  MD 0286  MEXERNE  US 0301  US 0015  CO 0133  US 0113	CO 0074  CO 0006  CO 0327  MD 0202  Ramp from MD 10  CO 0317  CO. Rt # unknow (Pointer Ridge MD 0028  CO 0141  MD 0589	34.22 11.72 06.43 11.11 9 00.37 01.88  n 20.82 Dr) 00.37 03.71 33.30  S/B Dundalk when 18 ft. N/Odox
65 65 65 65 66 66 66	3 4 5 6 6 6 7 6 8 8 8 8 8 6 6 6 6 6 6 6 6 6 6	10 16 22 16 15 07 XK- 16 10 08 23 24	US 0015  US 0001  MD 0346  IS 0495  IS 0270  MD 0286  MEXERNE  US 0301  US 0015  CO 0133  US 0113  1000 blk Dund	CO 0074  CO 0006  CO 0327  MD 0202  Ramp from MD 10  CO 0317  CO. Rt # unknow (Pointer Ridge MD 0028  CO 0141  MD 0589  lalk Odonnell St.	34.22 11.72 06.43 11.11 9 00.37 01.88  n 20.82 Dr) 00.37 03.71 33.30  S/B Dundalk when 18 ft. N/Odox




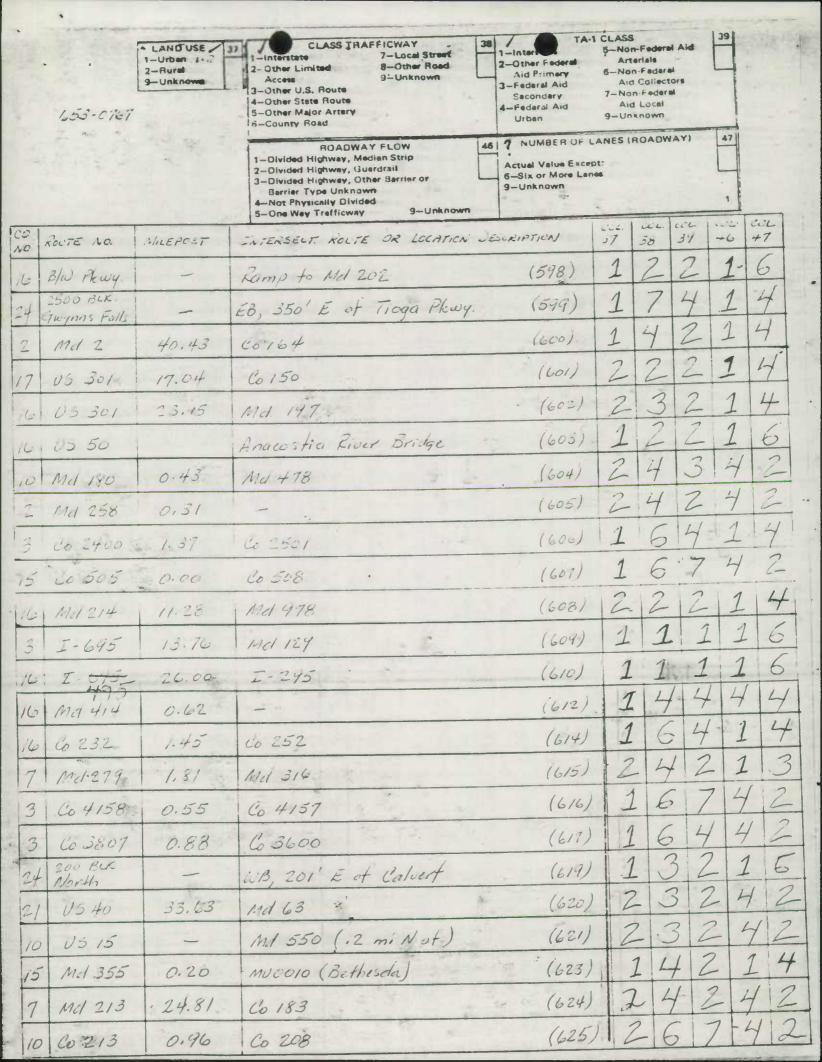
icc .	COUNTY	ROUTE	REFERENCE RT .	LOG MILE
67	24	1600 Laurens St	Gilmore	W/Bound Laurens when 40 ft. W/Gilmo
68	13	US 0029	CO 0109	02.52
569	24 -	4000 blk Frederick Ave	Collins Ave	W/B on Fred. when 50 ft E/Collin
570	09	MD 0016	CO 0073	14.19
571	03	MD 0026	CO 1898	10.02
*****		*******	9	
517	03	MD 0026	CO 0532	02.16
518	1 4	US 0301	MD 0313	04.18
519	03	IS 0083	CO 0070	21.00
520	17	US 0050	CO 0162	10.25
521	15	MD. 0193	CO 0699	04.15
522-24	14	-MD-0229-M7299	Herring Bridge	04.72
525	13	MD 0032	MD 0986	06.53
528	15	MD 0185	MU 0080 ( Bethesd	a) 00.90
529	01	US 0040	£	27.53
530	02	MD 0002	MD 0648	Intersection
531	10	co 0361	CO 0362	,01.06
532	23	MD 0528	MU 9460( Ocean C	ity) 01.40
533	16	us 0001	CO 0006	11.72
534	03 •	CO 4036	US 0001	01.07
535	03	CO 0665	CO 0632	00.00
			4 2 2 4	
	- AT			4


1 4

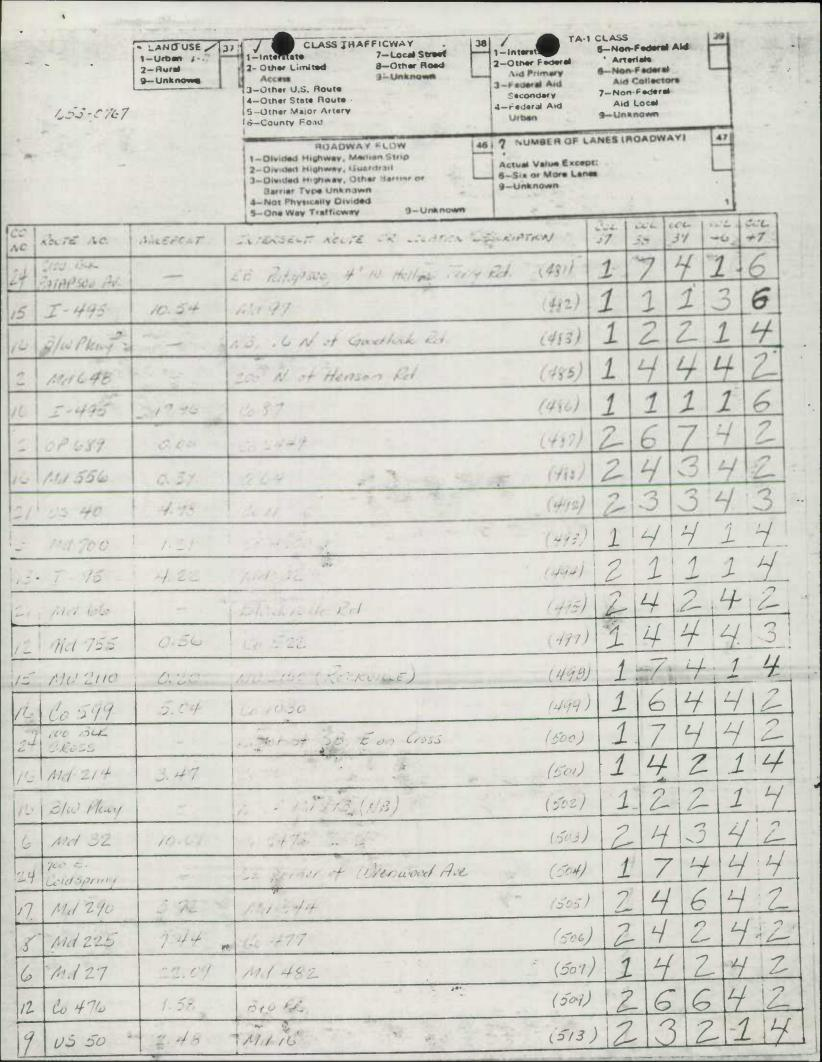





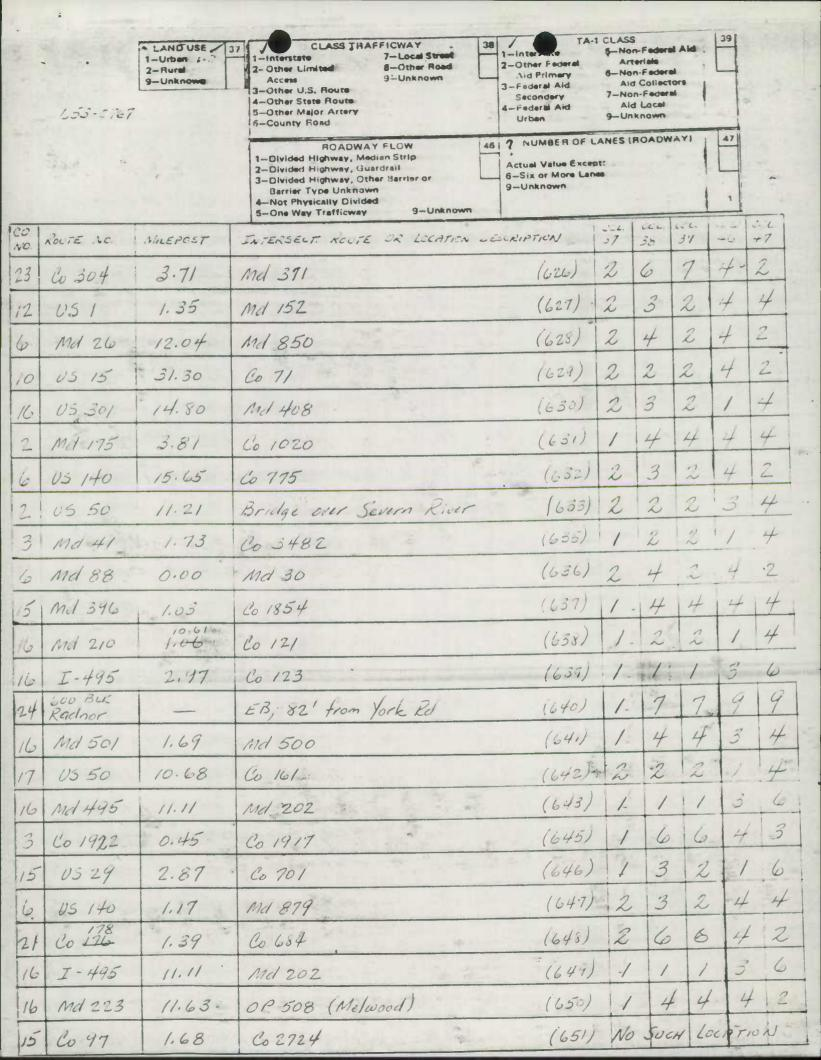





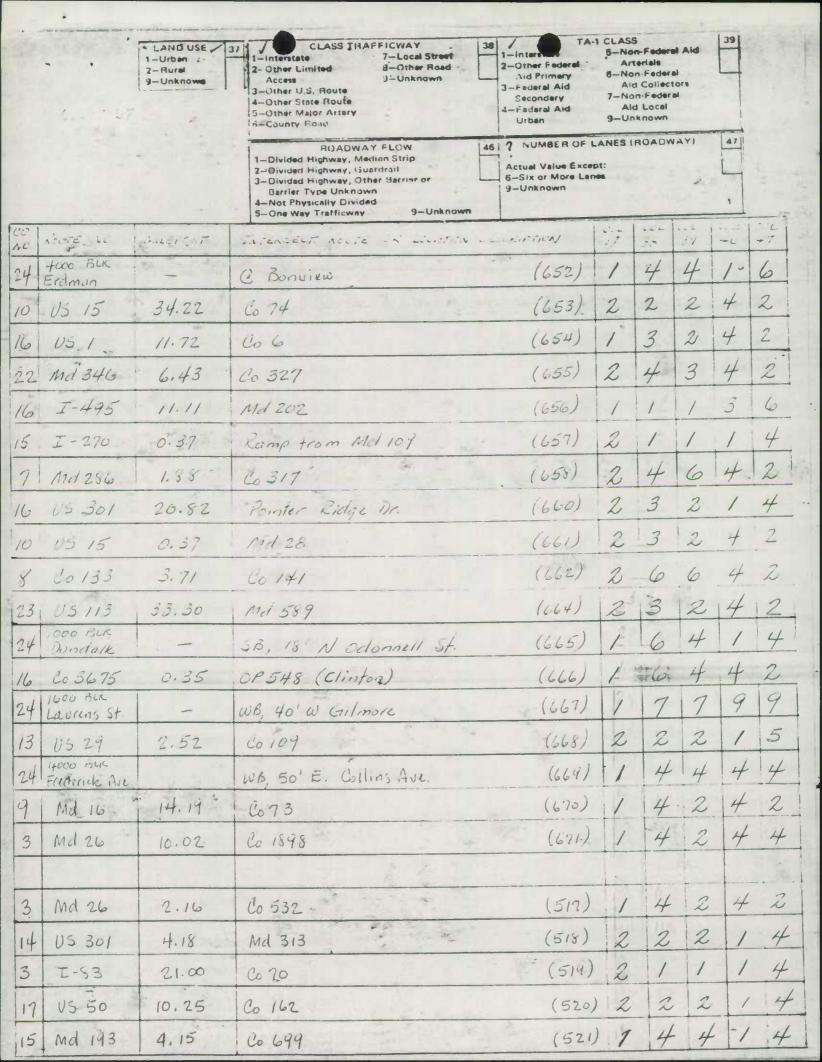





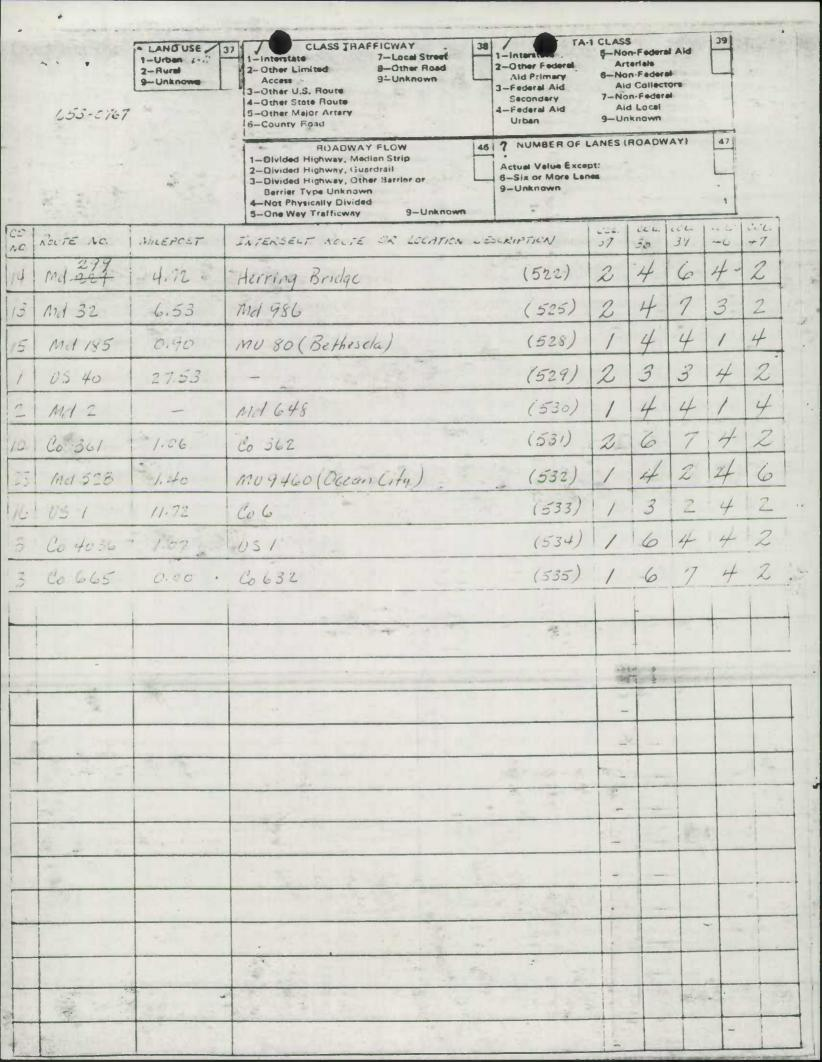















January 25, 1978

#### MEMORANDUM

TO:

Mr. Edward H. Meehan

Acting District Engineer

District #5

FROM:

Mr. T.W. Beaulieu, Chief

Bureau of Highway Statistics

SUBJECT: Highway Mileage - County

We are forwarding for your information, approved copies of HPS-39 Forms for the county roads listed below. These roads will be included in the improvement listing for the calendar year 1978.

Ch	arl	es	Cou	ınt	y

0	co.	548	Dennis Court	Co.	564	Lisa Way
C	o.	549	Dennis Road	Co.	565	Brewster Circle
C	o.	550	Pinewood Drive	Co.	566	Brewster Court
C	0.	551	Debra Drive	Co.	567	Brewster Lane
0	0.	552	Falmouth Road	Co.	568	Brewster Road
C	0.	553	Nicholas Road	Co.	569	Brewster Way
0	0.	554	Wellfleet Drive	Co.	570	Harwich Way
C	o.	555	Cotuit Circle	Co.	571	Harwich Drive
C	0.	556	Pinefield Court	Co.	572	Harwich Circle
0	o.	557	Pinefield Way	Co.	573	Sandwich Drive
C	0.	558	Pinefield Circle	Co.	574	Sandwich Court
C	0.	559	Pinefield Lane	Co.	575	Sandwich Circle
C	o.	560	Pinefield Road	Co.	576	Orleans Court
C	0.	561	Lisa Drive	Co.	577	Orleans Circle
C	0.	562	Lisa Lane	Co.	578	Orleans Lane
C	o.	563	Lisa Circle	Co.	579	Truro Lane
	1			Co.	580	Truro Court

ORIGINAL SIGNED BY:

By:

Clyde P. Hyatt, Chief Records Statistics Section

CPH:DAB:jb

Enclosures

The sale sales are to the THE CHARGE PARTIES INT. THEN IS ADDRESS.

January 25, 1978

### MEMORANDUM

TO:

Mr. James M. Wright District Engineer District #2

FROM:

Mr. T.W. Beaulieu, Chief Bureau of Highway Statistics

SUBJECT: Highway Mileage - County

We are forwarding for your information, approved copies of HPS-39 Forms for the county roads listed below. These roads will be included in the improvement listing for calendar year 1978.

Kent County - Co. 057 Coopers Lane Road - Extension

Co. 247 University Drive

Co. 248 Walnut Valley Court

Co. 249 Drayton Landing Drive

Co. 250 Kinnaird's Point Drive East

Co. 251 Cliff Drive

Co. 252 Indian Field Court

Co. 253 Deer Run Court

Co. 254 Kinnaird's Point Drive West

Co. 255 Pyles Drive

ORIGINAL SIGNED BY:

By:

Clyde P. Hyatt, Chief Records Statistics Section

CPH:DAB:jb

Enclosures

AND PROPERTY AND PARTY. 7,55- 9-707-20

1-1245

January 12, 1978

# MEMORANDUM

TO:

Mr. Edward H. Meehan Acting District Engineer

FROM:

T. W. Beaulieu, Chief

Bureau of Highway Statistics

SUBJECT: Highway Mileage - County

This Bureau has recently been checking past approved HPS-39 Forms used to accept new roads into the County Maintenance System. We have noted several roads having less than the required 30-foot right-of-way have been accepted by error. The roads in question will remain in the County Maintenance System. However, effective immediately, roads having less than 30' R/W will no longer be acceptable.

Your attention is directed to Section 145 of Article 25 of the Annotated Code of Maryland, a copy of which is attached. This provision of the State Law states the criteria new roads must meet in order to be accepted into the maintenance system.

It is recommended that future HPS-39 Forms submitted for approval be restricted to roads meeting the requirements of Article 25, Section 145.

ORIGINAL SIGNED BY

By:

Clyde P. Hyatt, Chief Records Statistics Section

CPH:ELD:dah Attachment

ce: Mr. John D. Raley, Jr.

Mr. Thom W. Hall

Mr. J. Douglass Bond

BURNES OF THE PARTY OF THE PART A PROPERTY OF THE RESERVE TO BE WITH THE PARTY OF THE PART the state of decision is sent to the property in the sent to the s Court of any Section of the property of the state of the WIT CHESIDS LANDISH STAYN 4 BOY 40 The Mark States of the States

January 12, 1978

### MEMORANDUM

TO:

Mr. James M. Wright

District Engineer - District #2

FROM:

T. W. Beaulieu, Chief

Bureau of Highway Statistics

SUBJECT: Highway Mileage - County

This Bureau has recently been checking past approved HPS-39 Forms used to accept new roads into the County Maintenance System. We have noted several roads having less than the required 30-foot right-of-way have been accepted by error. The roads in question will remain in the County Maintenance System. However, effective immediately, roads having less that 30° R/W will no longer be acceptable.

Your attention is directed to Section 145 of Article 25 of the Annotated Code of Maryland, a copy of which is attached. This provision of the State Law states the criteria new roads must meet in order to be accepted into the maintenance system.

It is recommended that future HPS-39 Forms submitted for approval be restricted to roads meeting the requirements of Article 25, Section 145.

By:

ORIGINAL SIGNED BY

Clyde P. Hyatt, Chief Records Statistics Section

CPH:ELD:dah Attachment

cc: Mr. Edmon H. Deringer Mr. William H. Ireland Mr. Peter Vande Visser

E. W. Phys. Child Surgery of Highway Statistics Equary Bigirmentance Montorn, Equarga, of leading the activities which affiliation for remarkable the late of the man safe and Month and to as at a contract to bell up to the factor to a contract to the contract of the co of to mention all the parties all places and all places and all the story instruction of the elder recent shappens alterior to the wall significant LOUIS OF STATE OF STA THE ETHORE SAMERING ALTON MONEY

18-1765 10-1775 10-2245,10-225 10-2265, 10-2275 12-25, 12-35 3

December 28, 1977

#### MEMORANDUM

TO:

Mr. Edward H. Meehan Acting District Engineer

District #5

FROM:

Mr. T. W. Beaulieu, Chief Bureau of Highway Statistics

SUBJECT: Highway Mileage - County

We are forwarding, for your information, approved copies of HPS-39 Forms for the county roads listed below. These roads will be included in the improvement listings for the calendar year 1978.

Calvert County	Co. 328	Burgess Road (Extension)
	Co. 348	Cavalier Drive
	Co. 349	Knight Avenue
	Co. 350	Cavalier Court
	Co. 351	Cavalier Terrace
	Co. 352	Bright Lane
	Co. 353	Kathy Court
	Co. 354	Kip Drive
	Co. 355	Squire Lane
	Co. 356	Prince Street
	Co. 357	Prince Court
	Co. 358	Wild Game Lane
	Co. 359	Halls Creek Lane
	Co. 360	Deep Turn Lane
Charles County	Co. 545	Wilson Road
	Co. 546	Wilson Court
	Co. 547	Wilson Lane
Saint Mary's County	Co. 664	Garner Road
	Co. 665	Wheeler Road
	Co. 666	Allston Lane
	Co. 667	Anne Court
	Co. 668	Henry Court
	Co. 669	
	Co. 670	Kenneth Court
	Co. 671	Tudor Hall Road
	Co. 672	
	Co. 673	
	Co. 372	
	A LOCAL DE	
		ORIGINAL SIGNED BY
		OLYGE BUILDING

CPH:ELD: jb

Enclosures

CLYDE P HYATT

By:

Clyde P. Hyatt, Chief Records Statistics Section of colored to deliver before the termination of the colored termination of artist least 1994 re carrier lampers THE PARTY OF THE PARTY.

The latter will and the operation with the two tracks of the commission of the tell of the best that TO STATE OF THE PARTY OF THE PA מים מולים אוקאבם ליה TINE SERVICE

Re: Highway Milenge: - County the latter that the latter which the transfer of the first the latter to be 150 Dec 170 Mill SHORT BALLING 



State Department of Assessments and Taxation

Allegany County Office, J. Brooke Fradiska, Supervisor

December 5, 1977

Mr. Thomas L. Cloonan Bureau of Highway Statistics State Highway Administration P.O. Box 717 300 W. Preston Street Baltimore, Maryland 21201

Dear Mr. Cloonan:

As you are aware, this office is compelled by Article 81 of the Tax Laws of Maryland to assess all Real Properties within Allegany County.

You no doubt realize, that this is a tremendous undertaking to see that all properties are uniformly assessed, and we must secure information from various sources.

We are therefore, requesting a copy of your most recent Highway Index Map for Allegany County with an index listing.

Your cooperation in this matter would be appreciated.

Very truly yours,

Doch Haliska J. Brooke Fradiska

JBF/cah

Wally. Indlo! Tell Brooke you ove row
Places findlo! Tell Brooke you ove row
responsible at to address all solve request directly to

BUREAU OF FIGHWAY STATISTICS

DEC 0 9 1977

December 15, 1977

## MEMORANDUM

TO:

Mr. Donald Q. Hall

Assistant Resident Maintenance Engineer

Prince Frederick, Maryland

FROM:

Mr. T. W. Beaulieu, Chief

Bureau of Highway Statistics

SUBJECT: Highway Mileage - County

As you requested we are forwarding listings of County and Other Public Roads in Calvert County.

Should you require additional information please contact this office.

ORIGINAL SIGNED BY: CLYDE P. HYATT

By:

Clyde P. Hyatt, Chief Records Statistics Section

CPH:ELD: 1b

Enclosures

TERMED SINGULATION - CO. at meant of the wealth him ground in as a real topherwise are to be thatled not the The state of the same of the state of the state of the same of the 15 C34 C 1 2 15 C 0 411 HE JOHN HOUSET FASS HIMOUST Springland

THE RESERVE OF BRIDE The same of the sa the state of the s I STATE OF THE PARTY OF THE PARTY. WHE DESIGNED IN THE PARTY IN ~ L × 9 ~ ...

12-165



MOTHER COUNTY OF MARYLAND

Office of the County Engineer St. Mary's County, Maryland

COURTHOUSE
POST OFFICE BOX 351
LEONARDTOWN, MARYLAND 20650

December 1, 1977

Mr. Clyde P. Hyatt, Acting Chief Bureau of Highway Statistics State Highway Administration P. O. Box 717 Baltimore, Maryland 21203

Dear Mr. Hyatt:

JOHN B. NORRIS, JR.

COUNTY ENGINEER

TELEPHONE: 435-0401

475-5621

This office would appreciate you forwarding to us two St. Mary's County Highway Index Maps, dated January 1, 1977 and two Lists of County Roads by Road Name and Route Number at your earliest possible date. We have been advised by the District #5 office that the latest printing date for the road listings is November 21, 1977.

Very truly yours,

John B. Norris, Jr., P.E.

cp



November 30, 1977

### MEMORANDUM

TO:

Mr. Edmon H. Deringer

Resident Maintenance Engineer

District #2

FROM:

Mr. T. W. Beaulieu, Chief Bureau of Highway Statistics

SUBJECT: Highway Mileage - County

We are forwarding as per your telephone request, two copies each of the Cecil County listings showing County and Other Public roads by road number, road name, and surface type.

Should you desire additional information, please contact this office.

ORIGINAL SIGNED BY: CLYDE P. HYATT

By:

Clyde P. Hyatt, Chief Records Statistics Section

CPH:ELD: 1b

Enclosures

the state of the s named and series and the to bander a valengin do combili TO A SEC. THE WANTED OF THE PARTY Lavel assistant but Minds and to the termination of the control of the WASH T DOTE Sept Trees Trees

November 23, 1977 MEMORANDUM TO: Mr. Potts SHA Shop - Elkton FROM: Mr. T. W. Beaulieu, Chief Bureau of Highway Statistics SUBJECT: Highway Mileage - County As requested thru Mr. John Cook of the Bureau of Highway Maintenance, we are forwarding the items listed below. 1. Listing of County Roads by Name 2. Listing of County Roads by Route Number 3. Listing of County Roads showing Surface Type 4. Listing of O.P. Roads by Name 5. Listing of O.P. Roads by Route Number 6. Listing of O.P. Roads showing Surface Type 7. 1977 Cecil County Index Map We trust this information will serve your needs. Should you require additional data, please contact this office. ORIGINAL SIGNED BY: CLYDE P. HYATT By: Clyde P. Hyatt, Chief Records Statistics Section CPH:ELD:jb Enclosures

H100 43 TANK S. MINT

11-1165 November 15, 1977 Ms. Glenda Ingham P. O. Box 84 Garrett Park Montgomery County, Maryland 20766 Dear Ms. Ingham: We are in receipt of your Road Improvement Report for the year 1977, and find the letter requesting payment of that portion of the Gasoline Tax and Motor Vehicle Funds accruing to your town was not signed. Enclosed are the letters for your signature and we request that you return them to this office as soon as possible. Thank you for your cooperation in this matter. Very truly yours, T. W. Beaulieu, Chief Bureau of Highway Statistics ORIGINAL SIGNED BY: CLYDE P. HYATT By: Clyde P. Hyatt, Chief Records Statistics Section CPH: GFS: jb Enclosures

differ the late | wermen werken of the To be the property of the second of the seco Toronto with the state past more and seek that he WE DEMONE MANIFORM Trans Address Lacord Stalls Louis Stalled

10-2165

October 26, 1977

## MEMORANDUM

TO: Mr. Peter Vande Visser

Resident Maintenance Engineer

Easton Shop

FROM: T. W. Beaulieu, Chief

Bureau of Highway Statistics

SUBJECT: Highway Mileage - County

As per your telephone conversation with Mr. Davis of this Bureau, we are forwarding the items listed below as requested for the County Commissioners of Talbot County.

1. County Index Map

- 2. Listing of County Roads by Name, Route Number and Surface Type
- 3. Listing of Other Public Roads by Name, Route Number and Surface Type

Your attention is directed to the County Road listing, which shows new roads numbered 299 to 301 and 303 to 315, inclusive. As you know, these roads were incorrectly added to the county maintenance system as a result of the recent verification of Talbot County. Pursuant to the meeting of October 5, 1977 between yourself and Messrs. Davis and Bochenek of this Bureau, these roads are to be removed from the county system and placed in the Other Public road system. The listings for the County roads and OP roads have, therefore, been adjusted by hand to reflect these changes until such time as the computer data can be corrected. Map corrections have also been indicated in red.

We are in receipt of the HPS-39 Form requesting the acceptance and name change for Route #302 (Ziegler Road) now known as Liberty Lane. The necessary changes to our computer files will be made shortly, and will appear in the new listings to be forwarded to you in June of 1978.

In reference to your inquiry concerning Wharf Road (County Route #291), our records show that this road is not presently part of the Federal-Aid or Functional Classification Systems.

The same of the sa The state of the s The transfer in the second of Mr. Peter Vande Visser October 26, 1977 Page 2 Should you require additional information, please contact this office. ORIGINAL SIGNED BY CLYDE P. HYATT By: Clyde P. Hyatt, Chief Records Statistics Section CPH:ELD:dah Enclosures

THE SHOW SHOWING 1 14YN 4 30130 The Country of the State of the

October 25, 1977

#### MEMORANDUM

TO:

Mr. Edward H. Meehan

Acting District Engineer - District #5

FROM:

T. W. Beaulieu, Chief

Bureau of Highway Statistics

SUBJECT: Highway Mileage - County

We are forwarding, for your information, approved copies of HPS-39 Forms for the county roads listed below. These roads will be included in the improvement listings for the calendar year 1978.

Calvert County	Co.	344	Paris Oaks Road
	Co.	345	Hillside Court
	Co.	346	Valley Drive
			Valley Place
Charles County			Beech Drive (Extension)
	Co.	536	Holly Spring Drive
	Co.	537	Havensbrook Drive
	Co.	538	Forest Cross Road
	Co.	539	Mimosa Drive
	Co.	540	Holly Court
	Co.	541	Well Spring Road
	Co.	542	Farewell Court
	Co.	543	Stratford Road
	Co.	544	Patricia Court
St. Mary's County	Co.	660	Pleasant Drive
	Co.	661	Ted Drive
	Co.	662	Ted Circle
			Pine Hill Run Road

ORIGINAL SIGNED BY: CLYDE P. HYATT

By:

Clyde P. Hyatt, Chief Records Statistics Section

CPH:ELD:dah

Enclosures

The same of the DINGTON SIGNED BY OLYME H BYATE

10-78,795

October 25, 1977

## MEMORANDUM

TO: Mr. James M. Wright

District Engineer - District #2

FROM: T. W. Beaulieu, Chief

Bureau of Highway Statistics

SUBJECT: Highway Mileage - County

We are forwarding, for your information, approved copies of HPS-39 Forms for the county roads listed below. These roads will be included in the improvement listings for calendar year 1978.

Talbot County

Co. 296 Lamberton Road Co. 302 Liberty Lane

> ORIGINAL SIGNED BY: CLYDE P. HYATT

By:

Clyde P. Hyatt, Chief Records Statistics Section

CPH:ELD:dah

Enclosures

THE RESERVE OF THE PARTY OF THE Manual Control of the TTAYH .9-34TYATE



Office of

# The Carroll County Department of Jublic Morks

County Office Building 225 N. Center Street Mestminster, Maryland 21157

JOHN L. ARMACOST DIRECTOR OF PUBLIC WORKS

October 11, 1977

TELEPHONE WESTMINSTER AREA (301) 848-4500 BALTIMORE AREA (301) 876-2085

State Highway Administration Mr. Clyde B. Hyatt Bureau of Highway Statistics 300 West Preston Street Baltimore, Maryland 21203

Dear Mr. Hyatt:

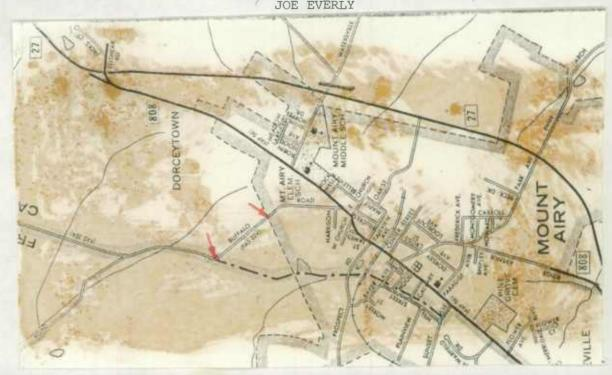
Enclosed is a copy of our road inventory map showing that portion of Buffalo Road north of Mt. Airy which Mr. Martin inquired about on October 7, 1977.

I have marked the location of the Carroll County maintained portion which extends from the Mt. Airy corporate limit Northwest approximately 1450' (27) to the County Line.

Very truly yours,

JOE EVERLY

JE:pc



BUREAU OF HIGHWAY SOITSITATE

7761 E I 130

SECELAED

October 7, 1977 Mr. Greg Bowen Tri-County Council for Southern Maryland P. O. Box 301 Waldorf, Maryland 20601 Re: Highway Mileage - County Dear Mr. Bowen: We have previously forwarded, under separate cover, a computer tape containing the Combined Road Inventory File for Calvert, Charles and St. Mary's Counties. This tape is 9 track, 800 BPI, Odd Parity, Blocksize 2500, Record size 250 with Standard Labels. Attached is a tape layout and code manuals for the various files that make up the Combined Road Inventory Files. We trust this is satisfactory and please be assured we are available to answer any questions regarding same. Very truly yours, T. W. Beaulieu, Chief Bureau of Highway Statistics ORIGINAL SIGNED BY: CLYDE P. HYATT By: Clyde P. Hyatt, Chief Records Statistics Section CPH:WWK:dah Attachments

Links . Total LOCAL TO REPORT I WAS EVEN THE OF REAL PROPERTY. THE CHARGE SAMESHO TYATH A BOYLO

September 15, 1977 Mr. Greg Bowen Tri-County Council for Southern Maryland Calvert, Charles and St. Mary's Counties P.O. Box 301 Waldorf, Maryland 20601 Re: Highway Mileage - County Dear Mr. Bowen: We have mailed today under seperate cover, a computer tape containing the Combined Road Inventory File for Calvert, Charles and St. Mary's Counties. This tape is 9 track, 800 BPI, Odd Parity, Blocksize 2500, Record size 250 with Standard Labels. Attached is a tape layout, a 20+ page tape edit and code manuals for the various files that make up the Combined Road Inventory Files. We hope all of the above are satisfactory and please be assured we are available to answer any questions regarding same. Very truly yours, T. W. Beaulieu, Chief Bureau of Highway Statistics By: Clyde P. Hyatt, Chief Records Statistics Section TWB:WWK: 1b Attachment(s)

who do not a tourname on the sale apparatus of the sale apparatus of the sale apparatus of the sale apparatus the contraction and the Contract Court Cou

TRI-COUNTY COUNCIL for SOUTHERN MARYLAND Serving Calvert, Charles and St. Mary's Counties P.O. BOX 301 WALDORF, MARYLAND 20601 (301) 645-2693 JAMES F. DENT, Chairman GERALD C. McKINNEY, Executive Director September 6, 1977 Mr. William Knipple Maryland State Highway Administration 300 West Preston Street Baltimore, Maryland 21201 Dear Mr. Knipple: As I mentioned in our telephone conversation, we at the Tri-County Council for Southern Maryland would like a copy of the computerized roads file for Calvert, Charles and St. Mary's counties. We will gladly pay any computer costs for copying the information. Also, please send documentation so that we may access the files. Thank you for your help. Sincerely, Greg Bowen Information Specialist GB:hf



HEATER REPORT THE WILLIAM STREET

September 15, 1977 County Commissioners of Cecil County c/o Mrs. Mildred O. McGuirk 101 Court House Elkton, Maryland 21921 Re: Highway Mileage - County Dear Mrs. McGuirk: As per your written request of September 8, 1977, we are forwarding the items listed below: 1) County Road Mileage Tab (by surface type) 2) Tabulation of County Roads (by road name) 3) Tabulation of County Roads (by road number) 4) HPS-60 (Recapitulation of Urban and Rural mileages) 5) Mileage Reports (BHS-4, 4T, 5, 6, 7, 8, 9, 10 and 10A) These reports reflect road mileages and surface types as of December 31, 1976. Additions, improvements and deletions made during 1977 will be reflected in updated reports available after July 1, 1978. Should you desire additional information, please contact this office. Very truly yours, T. W. Beaulieu, Chief Bureau of Highway Statistics ORIGINAL SIGNED BY CLYDE P. HYATT By: Clyde P. Hyatt, Chief Records Statistics Section CPH:ELD:dah Enclosures

THE THE STREET AS A DESCRIPTION ASSESSMENT OF THE PARTY ASSESSMENT THE EMPLE MATERIAL TIAVE A BOY D

and the contract of the second of the property of the second of the seco a trib office comb sorting to the store of places will be TENER THE PROPERTY OF THE APPRICIA SUNDING TETATHE AND SKINGE

September 21, 1977 MEMORANDUM TO: Mr. Peter Vande Visser Resident Maintenance Engineer Easton Shop T. W. Beaulieu, Chief FROM: Bureau of Highway Statistics SUBJECT: Highway Mileage - County As per your telephone request through Mr. Davis of this office, we are forwarding a Talbot County Index Map showing the locations of new county roads numbered 295 to 315, inclusive. For your additional information, we are also enclosing copies of our office inventories for the subject roads. As you know, Talbot County was verified in June of this year by Messrs. Landon and Rhodes. As a result of that verification and confirmation with your office. County Roads 299 through 315 were placed in the County Maintenance System. However, to make the acceptance formal and fully documented, this office will require completed HPS-39 forms to be submitted through established channels. A supply of HPS-39 forms are enclosed for your convenience. Should you require additional information, please contact this office. ORIGINAL SIGNED BY: CLYDE P. HYATT By: Clyde P. Hyatt, Chief Records Statistics Section CPH:ELD:dah Enclosures

THE RESIDENCE OF STREET STABLE STATE OF CAMPAGE AND I PRODUCE BELL TO EMPLOYED WE SERVE. The land through monagerous out average in a property conserve ware observed DHIGH WE SIGNED BY CLICK PURCHT

September 15, 1977 County Commissioners of Cecil County c/o Mrs. Mildred O. McGuirk 101 Court House Elkton, Maryland 21921 Re: Highway Mileage - County Dear Mrs. McGuirk: As per your written request of September 8, 1977, we are forwarding the items listed below: 1) County Road Mileage Tab (by surface type) 2) Tabulation of County Roads (by road name) 3) Tabulation of County Roads (by road number) 4) HPS-60 (Recapitulation of Urban and Rural mileages) 5) Mileage Reports (BHS-4, 4T, 5, 6, 7, 8, 9, 10 and 10A) These reports reflect road mileages and surface types as of December 31, 1976. Additions, improvements and deletions made during 1977 will be reflected in updated reports available after July 1, 1978. Should you desire additional information, please contact this office. Very truly yours, T. W. Beaulieu, Chief Bureau of Highway Statistics By: Clyde P. Hyatt, Chief Records Statistics Section CPH:ELD:dah Enclosures

THE RELEASE THE PROPERTY AND ADDRESS OF THE PROPERTY AND ADDRESS OF THE PARTY AND ADDRESS OF THE A DESIGNATION OF THE PROPERTY OF THE PARTY O



COMMISSIONERS
MARY A. MALONEY
PRESIDENT
ELKTON, MD.

JOSEPH B. BIGGS

WALTON R. MASON CALVERT, MD. OFFICE OF THE

# County Commissioners of Ceril County

101 COURT HOUSE

ELKTON, MARYLAND 21921

**TELEPHONE: 398-4100** 

REGULAR MEETING DAY: TUESDAY

WM. B: CALVERT

MILDRED O. McGUIRK
CLERK AND
ADMINISTRATIVE ASSISTANT

September 8, 1977

Mr. Clyde P. Hyatt, Acting Chief Bureau of Highway Statistics Maryland Department of Transportation State Highway Administration P. O. Box 717 300 West Preston Street Baltimore, Maryland 21203

Dear Mr. Hyatt:

Please send the following information for use in the County Commissioners' Office:

- 1. County Road Mileage (with surface types)
  - 2. List of County Roads by Road Names
  - 3. List of County Roads by Route Numbers
  - 4. Form HPS 60 (Recapitulation of Urban and Rural Mileages
  - 5. Mileage Reports (BHS 4, 4T, 5, 6, 7, 8, 9, 10 and 10A)

Thank you for your cooperation in this matter.

Very truly yours,

THE BOARD OF COUNTY COMMISSIONERS
OF CECIL COUNTY

BY:

(Mrs.) Mildred O. McGuirk

MM/dal

TYPESERASE 25% COTTON FREER DEATH





Office of Director
Department of Transportation

# MONTGOMERY COUNTY, MARYLAND

ROOM 505 • 6110 EXECUTIVE BOULEVARD, ROCKVILLE, MARYLAND 20852 • 301 2884300 468-4042

September 8, 1977

Mr. Clyde Hyatt Bureau of Highway Statistics 301 West Preston Street Baltimore, Maryland 21201

Dear Mr. Hyatt:

This will confirm this office's conversation with Mr. Davis of your staff to the effect that the .04 mi. of Sugar Loaf Park View Road in upper Montgomery County is not maintained as part of the County road system.

Sincerely,

Anthony C. Kenz, Deputy Director

Department of Transportation



SEP 13 1977

BUREAU OF HIGHWAY.

August 29, 1977 Mr. Gary G. Leasure Law Offices of Carscaden, Gilchrist and Getty 110 Washington Street Cumberland, Maryland 21502 Re: Highway Mileage - County Dear Mr. Leasure: We are in receipt of your letter dated August 24, 1977 with a copy of section 16 of the Code of Public Local Laws of Allegany County enclosed. We would like to thank you for your prompt cooperation in this matter and if at any time we can be of service to you please do not hesitate to call us. Very truly yours, Clyde P. Hyatt, Acting Chief Bureau of Highway Statistics CPH: jb

the temperature live would while the tree to the tree and the tree to the to the territorial and the territorial

LAW OFFICES OF CARSCADEN, GILCHRIST AND GETTY WILLIAM R. CARSCADEN (1913-1976) 110 WASHINGTON STREET GORMAN E. GETTY (1916-1976) TELEPHONE CUMBERLAND, MARYLAND 21502 C. WILLIAM GILCHRIST AREA CODE 301 GARY G. LEASURE 722-0123 August 24, 1977 JOHN GREEN, JR. W. STEVENS HIDEY Mr. Clyde Hyatt, Acting Chief, Bureau of Highway Statistics, Room 406, 1123 North Eutaw Street, Baltimore, Maryland. 21201 Dear Mr. Hyatt: Pursuant to a request of your office to Mr. Gilchrist of our office there is enclosed herewith a copy of Section 16 of the Code of Public Local Laws of Allegany County, which is the same as Article 1 of the Code of Public Local Laws of Maryland. This relates to the boundary line between Allegany and Garrett Counties and seems to fix the line as the so called Bauer line. ery truly yours, GARY G. LEASURE GGL/ed Encl.



BURLAU OF HIGHWAY STATISTICS

#### BOUNDARY LINE

16. Designated.

1955 Code, sec. 26, 1955, ch. 708.

### 16. Designated.

The boundary line between Garrett County and Allegany County is declared to be the line as surveyed and described, together with the monuments set up in accord therewith by the so-called Bauer Report submitted to Governor Lloyd Lowndes on November 9, 1898, and recorded in the land records of Garrett County in Liber 36, Folio 167. All officials of the State of Maryland and of any political subdivision thereof shall henceforth treat this boundary line as the proper and correct boundary line between Garrett and Allegany Counties.1

<sup>&</sup>lt;sup>1</sup> The preamble of ch. 708, 1955, reads as follows:
"Whereas, by Chapter 212 of the Acts of the General Assembly of 1872, provision was made for the formation and establishment of Garrett County by removing the entire Westernmost portion of the then existing Allegany County and constituting this territory as Garrett County; and

<sup>&</sup>quot;Whereas, the Act of 1872 by its terms defined the boundary line to be effective between Garrett and Allegany Counties, which boundary

line was soon thereafter surveyed officially; and "Whereas, in the process of surveying the boundary line an error of some 4,300 feet was made in the point at which the boundary line touched Mason and Dixon's line; and

<sup>&</sup>quot;Whereas, pursuant to an Act of the General Assembly passed in 1898, being Chapter 304, another and a correct survey of the boundary

line was made and monuments were erected accordingly; and
"Whereas, the survey of 1898 is now generally known as the Bauer
Report, it having heen filed by Governor Lloyd Lowndes on November
9, 1898, and recorded in the land records of Garrett County in Liber 36, Folio 167; and

<sup>&</sup>quot;Whereas, d spite the accuracy and correctness of the so-called Bauer Report of 1898, the present line which is being observed as the boundary line by the Garrett and Allegany Counties still is the line from the old and incorrect survey made immediately following 1872;

<sup>&</sup>quot;Whereas, it is highly desirable for purposes of accuracy in taxation, representation and the affairs of these two counties that the question of the boundary line be settled once and for all..."

Secs. 17-25 in the 1955 Code, which preceded this section, were re-

RECEIVED,
AUG 2 6 1977

BUREAU OF HIGHWAY STATISTICS

he owner shall sell to boat to said boat to said ill cntitle ard shell ore such fore the hation to h license e Dollars

herics is odify the rakes, or

hat such

y shinne-Noveming, both

ission of e natural of hard nt of the e growth

first give intention be closed a news-slocated. The hours

arca the said area Fisheries, notice of pers that r, no area e publicater Fishr written has been

Areas—It
ny device,
the Com-

(11) Display of Licensc—The captain or master of any shinnecock rake licensed boat for the taking of hard shell clams shall always have such license on board his boat and shall exhibit the same whenever it shall be requested by any duly authorized officer or employee of the Department of Tidewater Fisheries.

(12) Inspection Tax—A tax of twenty-five cents (25¢) per thousand or fractional part thereof is hereby levied on all hard shell clams (Venus mercenaria) caught by shinnecock rake, or similar device, to be paid by the catcher; if such clams are sold to a clam dealer, the dealer shall remit said tax weekly to the Department of Tidewater Fisheries or to a local officer representing said Department and if the catcher of such clams markets his own catch, then he shall make the remittance as aforesaid. The monies from such tax shall be devoted solely to restocking and conserving clams in Worcester County waters.

(13) Revocation and Suspension of License—The Commission of Tidewater Fisheries is authorized to revoke, or suspend for periods of not less than ten (10) days, any shinnecock rake license, after due hearing upon not less than ten (10) days notice to the licensee, upon the following grounds: (1) The making of any materially false statement in the application for such license; (2) the conviction of the licensee of any violation of the provisions of the sub-heading hereunder. It shall be unlawful for any licensee to take or catch hard shell clams with shinnecock rake, or similar device, during the period within which his license is suspended or revoked.

(14) Penalties—Any person violating any provision of this Section 663 (f) shall be deemed guilty of a misdemeanor and upon conviction thereof shall be fined not less than Twenty-five Dollars (\$25.00) nor more than Two Hundred Dollars (\$200.00), or be imprisoned in the House of Correction not more than six months, or be both fined and imprisoned at the discretion of the Court; and any boat used in any such violation may be seized by the Department of Tidewater Fisheries and held until any fine assessed by the Court be paid in full. It shall be the duty of the Commission of Tidewater Fisheries and its Deputy Commanders and Inspectors to seize any and all hard shell clams that may be caught in violation of any provision in this Section 663 (f), to be disposed of at the discretion of the Commission to the best interests of the State.

SEC. 2. And be it further enacted, That this Act shall take effect June 1, 1955.

Approved April 25, 1955.

# CHAPTER 708

(House Bill 860)


AN ACT to provide for the definite establishment of the line to be observed as the boundary line between the counties of Garrett and Allegany.

EXPLANATION: Italics indicate new matter added to existing law.

[Brackets] indicate matter stricken from existing law.

CAPITALS indicate amendments to bill.

Strike out indicates matter stricken out of bill.



WHEREAS, By Chapter 212 of the Acts of the General Assembly of 1872, provision was made for the formation and establishment of Garrett County by removing the entire Westernmost portion of the then existing Allegany County and constituting this territory as Garrett County; and

Whereas, The Act of 1872 by its terms defined the boundary line to be effective between Garrett and Allegany Counties, which boundary line was soon thereafter surveyed officially; and

Whereas, In the process of surveying the boundary line an error of some 4,300 feet was made in the point at which the boundary line touched the Potomae River MASON AND DIXON'S LINE; and

Whereas, Pursuant to an Act of the General Assembly passed in 1898, being Chapter 304, another and a correct survey of the boundary line was made and monuments were erected accordingly; and

WHEREAS, The survey of 1898 is now generally known as the Bauer Report, it having been filed by Governor Lloyd Lowndes on November 9, 1898, and recorded in the land records of Garrett County in Liber 36, Folio 167; and

Whereas, Despite the accuracy and correctness of the so-called Bauer Report of 1898, the present line which is being observed as the boundary line by the Garrett and Allegany Counties still is the line from the old and incorrect survey made immediately following 1872; and

Whereas, It is highly desirable for purposes of accuracy in taxation, representation and the affairs of these two counties that the question of the boundary line be settled once and for all; now therefore

Section 1. Be it enacted by the General Assembly of Maryland, That the boundary line between Garrett County and Allegany County is declared to be the line as surveyed and described, together with the monuments set up in accord therewith by the so-called Bauer Report submitted to Governor Lloyd Lowndes on November 9, 1898, and recorded in the land records of Garrett County in Liber 36, Folio 167. All officials of the State of Maryland and of any political subdivision thereof shall henceforth treat this boundary line as the proper and correct boundary line between Garrett and Allegany Counties.

SEC. 2. And be it further enacted, That this Act shall take effect June 1, 1955.

Approved April 25, 1955.

### CHAPTER 709

(House Bill 862)

AN ACT to repeal and re-enact, with amendments, Sections 293 and 294 of the Code of Public Local Laws of Anne Arundel County

EXPLANATION: Italics indicate new matter added to existing law.

[Brackets] indicate matter stricken from existing law.

CAPITALS indicate amendments to bill.

Strike out indicates matter stricken out of bill.

of M proh at ee dogs

SECT That S Arunde Local ! "Dogs' ments,

293. shall be convict be pure by impore by be the his der cute a under Anne of this

(b) or infe

(c)

to per such of

his de

posses fee ha it from


unlaw

tag for w

chase or the

tag it appea curre

> (j) teres pract



MY00 FL OFF THE CE KINEL

CARY RE 1955 GUT
22.0123 194

WACATION

LAWS OF MARYLAND

[CHS. 153, 154

the public health and safety, and being passed upon a yea, and nay vote, supported by three-fifths of all the members elected to each of the two Houses of the General Assembly of Maryland, the same shall take effect from the date of its passage.

Approved March 11, 1957.

CHAPTER 153

(Senate Bill 311)

AN ACT to repeal Sections 17 to 25 inclusive, of the Code of Public Local Laws of Allegany County (1955 Edition), being Article 1 of the Code of Public Local Laws of Maryland, title "Allegany County", sub-title "Boundary Line" said sections concerning the boundary line between Allegany and Garrett Counties and now being obsolete.

WHEREAS, Sections 17 to 25 inclusive of the Code of Public Local Laws of Allegacy County (1955 Edition) concern the boundary line between Allegacy and Garrett counties; and

WHEREAS, These sections were enacted from 1890 to 1906 and are now obsolete; and

WHEREAS, The only boundary provisions which are necessary are those being in Section 26 of the Allegany County Code; now, therefore

SECTION 1. Be it enacted by the General Assembly of Maryland, That Sections 17 to 25 inclusive, of the Code of Public Local Laws of Allegany County (1955 Edition), being Article 1 of the Code of Public Local Laws of Maryland, title "Allegany County", sub-title "Boundary Line", be and they are hereby repealed.

SEC. 2. And be it further enacted, That this Act shall take effect June 1, 1957.

Approved March 11, 1957.

CHAPTER 154

(Senate Bill 320)

AN ACT to repeal Sections 528 to 545, inclusive, of the Code of Public Local Laws of Allegany County (1955 Edition, being Article 1 of the Code of Public Local Laws of Maryland), title "Allegany County", sub-title "Schools", sub-heading "Teachers—Sala-

EXPLANATION: Italics indicate new matter added to existing law.

[Brackets] indicate matter stricken from existing law.

CAPITALS indicate amendments to bill.

Strike out indicates matter stricken out of bill.

mes the nucles

472

1963 DE

A.

the

of

pe Sc


the

Co

- 1

\_\_\_\_

Exr



July 13, 1977 Mr. Jim Ryan (398-0495) Cecil County Dept. of Public Works Room 308 Court House Elkton, Maryland 21921 Re: Highway Mileage - County Dear Mr. Ryan: As per your request, please find attached a listing of the Other Public Roads in Cecil County. If further information is needed, please advise. Very truly yours, Clyde P. Hyatt, Acting Chief Bureau of Highway Statistics CPH:dah Attachment

Deet County Dept. of Pigels William STREET, LIST DAY, AND AND Leaffact part of the legisle of the Market of the Part the state of the second of the second second second

July 13, 1977 Mr. Robert L. Reed Central Section Supervisor Washington County Roads Dept. 601 Northern Avenue Hagerstown, Maryland 21740 Re: Highway Mileage - County Dear Mr. Reed: As per your recent request, we are enclosing fifteen (15) HPS-20 Forms for reporting additions, deletions and improvements to the County Highway System. In accordance with our standard procedures, we will be forwarding, on or about October 15th, additional forms, instructions, a sample completed form and maps for reporting County Highway improvements. The completed forms for 1977 improvements must be returned after December 1, 1977, but no later than December 31, 1977. Very truly yours, Clyde P. Hyatt, Acting Chief Bureau of Highway Statistics CPH:ELD:dah Enclosures

ME LIBERT CONTRACT to the first post of the first the state of to not and a mark out the ansatzer of a continue mark and another or and I seemed to the temperature of the state of



# WASHINGTON COUNTY ROADS DEPT.

601 NORTHERN AVENUE HAGERSTOWN, MARYLAND 21740

TO Mr. Thomas L. Cloonan, Chief

DATE May 13, 1977

Bureau of Highway Statistics

SUBJECT Road Report Forms

P.O. Box 717, Baltimore, Maryland 21203

Please send me some HPS - 20 Forms. These are the Road Report Forms I use every year to give the reports on the new roads. Thank you.

Robert L. Reed

Central Section Supervisor

R. L. R

JUL 12 1977

BUREAU OF HIGHWAY STATISTICS

July 1, 1977

# MEMORANDUM

TO:

Mr. Edward H. Meehan

Acting District Engineer - District #5

FROM:

Clyde P. Hyatt, Acting Chief

Bureau of Highway Statistics

SUBJECT: Highway Mileage - County

We are forwarding, for your information, approved copies of Form HPS-39's for the county roads listed below. These roads will be included in the improvement listings for the calendar year 1978.

	-	000	
Calvert County -		333	Carol Court
	Co.	334	Appalosa Way
	Co.	335	Avenue "B"
	Co.	336	Avenue "D"
	Co.	337	Avenue "E"
	Co.	338	Cedar Run Lane
	Co.	339	Parker's Creek Spur
	Co.	340	Shay Lane
	Co.	341	Lakeview Drive
	Co.	342	Rousby Hall
	Co.	343	Calvert Ave.
Charles County -	Co.	23	Laurel Drive (Extension)
	Co.	530	Laurel Court
	Co.	531	Oakwood Circle
	Co.	532	Holly Tree Road
	Co.	533	Edelen Drive
	Co.	534	Edelen Court
	Co.	535	Preference Drive
St. Mary's County -	Co.	658	Graves Road
		659	Woodridge Road

CPH:ELD:dah
Enclosures

The same of the sa THE PERSON LABOUR TO PERSON. the second secon 121,00 mee . 13 TREADU RE . O.A.

June 16, 1977 Mr. Barry G. Belford 308 Courthouse Elkton, Maryland 21921 Re: Highway Mileage - County Dear Mr. Belford: At the request of Mr. Deringer we are enclosing here with a print out of the County and Other Public Roads as of January 1, 1977. In the event you have any questions regarding this submission please advise. Very truly yours, Clyde P. Hyatt, Acting Chief Bureau of Highway Statistics СРН: јъ Enclosure cc: Mr. Edmon H. Deringer State Highway Administration Elkton, Maryland 21921

showing orn motion THE PARTY OF THE P Telegrantina anne i merati

June 13, 1977 Mr. Charles K. Banks, Roads Engineer Department of Public Works West Road P. O. Box 1897 Re: Highway Mileage - County Salisbury, Maryland 21801 Dear Mr. Banks: This office is currently in the process of reviewing the corrections your office indicated on our County Highway Location Reference File provided to you for that purpose. We have noted that several roads or sections thereof are to be deleted from the County Maintenance System. Specifically, these roads are: 1. Co 142 (Willing Dr.) - County maintenance from Md. 815 towards Md. 349 for 0.13 mi. Delete section from 0.13 mi. to Co 107 (milepost 0.22). 2. Co 350 (Bethel Rd.) - County maintenance from milepost 2.11 in Twilley to Co 314 (Richland Dr.) at milepost 6.53. Delete section from 0.00 at Md. 353 to milepost 2.11. 3. Co 487 (Emerson Ave. in Salisbury) - County maintenance from milepost 0.41 (Salisbury City Line) near Talbot St. to 0.94 (Salisbury City Line) near Co 585 (Whitman Ave.). Delete previous County section from Salisbury City Line at milepost 1.20 to milepost 1.31 at Co 583 (Kipling Drive). 4. Co 541 (Valley Rd.) - Deleted in its entirety from Co 422 (West Rd.) to Co 574 (East Rd.) 5. Co 583 (Kipling Dr.) - County maintenance from cul-de-sac south of Co 585 (Whitman Ave.) to milepost 0.40. Delete section from 0.40 to 0.43 at Co 487 (Emerson Ave.). 6. Co 679 (Yacht Club Rd.) - County maintenance from Co 143 (Cooper Rd.) to a point south of Cooper Rd. @ milepost 0.43. Delete section from 0.43 to 0.61 at Wicomico Yacht Club.

were the state of the s modified to white takens to the constant to the control to The state of the s Turnish M. T. Stelland Co. L. Stelland CHARLES AND LESS OF THE PARTY O Lite of the contract of the co St. d sugarming and the second by Sugar Step a to d. 18 page 31

Mr. Charles K. Banks June 13, 1977 Page 2

7. Co 741 (Columbia Dr.) - County maintenance from approximate milepost 0.23 west of Co 581 (George Dr.) to U.S. 13 at milepost 0.32.

Delete section from milepost 0.17 (Salisbury City Line) to milepost 0.23. (0.00 to 0.17 is city maintained)

8. Co 785 (Long Ave.) - Presently tabbed as City maintenance from East Main St. (milepost 0.00) to Salisbury City Line (milepost 0.25) and County maintenance from 0.25 to Co 272 (Glen Ave.) at milepost 0.30.

Section of County maintenance now to be deleted?

Please verify that these deletions to the County Maintenance System are correct. Before this office can make the requested changes to our records, we must have official documentation from the County Engineer's Office. This documentation should be a properly executed and signed HPS-20 Form, which is enclosed for your convenience. This form, once returned, will serve as our authorization to affect the desired changes, and will be on permanent file should questions arise in the future.

We also wish to bring to your attention two facets of our data system's requirements and limitations. The first concerns roadway width.

Throughout the majority of our Highway Location File, you noted apparent errors in width from 30 feet to 27 feet. While the roadway surface may only be 27 feet, we include in the measurement the curb and gutter, making our 30-foot width correct. Therefore, in most cases, our presently listed width will remain unchanged. Note, however, that shoulders are not included in roadway width in those instances where curb and gutter are not in place on the roadway.

The second item concerns roadway name. Our procedure is to limit each record to a single road name. Any road having two or more names would, therefore, be inventoried and listed as separate roads. The only exception are roads which have directional delineations in the name. Examples include Rustic Drive East and West and Curlew Road North and South. In each case, the road is inventoried as one, with the point of the name change being indicated on the inventory. We bring this to your attention because you indicated that a section of Co 165 (Elberta Ave.) should be listed as a dualized section of Co 164 (Twin Tree Road). Under our policy regarding road name, our

covered. Serious his willise on a con a sequence of the serious of the serious made the bear the season of standard a endought state or most and the THE PARTY SALES AND ADDRESS OF THE PARTY OF the property of the state of the horse strong principal strong and the To the state of th The first of J. and the profession of the profession of the section of the sectio THE PARTY OF THE P

Mr. Charles K. Banks June 13, 1977 Page 3 records cannot accept two different names for the dualized sections of a single road. Our records also show that both of these roads have two (2) lanes carrying bi-directional traffic. Dual or divided sections, for our files, cannot carry bi-directional traffic. Therefore, Co 164 and 165 will remain as presently tabbed. Your prompt action concerning the above road deletions and the return of the HPS-20 will be appreciated. Should you require additional information, please advise. Very truly yours, Clyde P. Hyatt, Acting Chief Bureau of Highway Statistics CPH:ELD:dah Enclosure

THE RESERVOIS ASSESSMENT OF THE PROPERTY OF TH The state of the s

Harry R. Hughes Secretary Bernard M. Evans Administrator

June 3, 1977

To. all 23 Counties

Re: Highway Mileage - County

### Gentlemen:

For your information, we are enclosing the following data relative to the 1976 Road Improvement Reports for the year ending December 31, 1976.

- 1. County Road Mileage (with surface types)
- 2. List of County Roads by Road Names
- 3. List of County Roads by Route Numbers
- 4. Form HPS 60 (Recapitulation of Urban and Rural Mileages)
- 5. Mileage Reports (BHS 4, 4T, 5, 6, 7, 8, 9, 10 and 10A)

Should you require additional copies or have any questions or comments pertaining to this submission, please do not hesitate to contact this office.

Very truly yours,

Clyde P. Hyatt, Acting Chief Bureau of Highway Statistics

Clyde P. Hyatt

CPH:DAB:dah

Enclosures

Little pe sere parte recently present me necessarilla in the CALL TO SET OF THE PARTY OF THE VINE SHIP SHIP SOUND THE SHIP SHIP AND REAL SECTION AND A SECTION OF THE PARTY THE RESERVE

May 12, 1977 MEMORANDUM TO: Mr. Arnold L. Gardner District Engineer - District #5 FROM: Clyde P. Hyatt, Acting Chief Bureau of Highway Statistics SUBJECT: Highway Mileage - County We are forwarding, for your information, approved copies of Form HPS 39's for the county roads listed below. These roads will be included in the improvement listings for the calendar year 1978. Co. 647 Indian Creek Drive St. Mary's County Co. 648 Seminole Lane Co. 649 Apache Road Co. 650 Comanche Lane Co. 651 Iroquois Lane Co. 652 Seneca Court Co. 653 Cheyenne Court Co. 654 Joan Drive Co. 655 Lawrence Street Co. 656 Huntt Road Co. 657 Dudley Road Co. 446 Barefoot Drive (Extension) CPH:ELD:dah Enclosures

Smile miles and a section of the

May 11, 1977 MEMORANDUM Mr. James M. Wright TO: District Engineer - District #2 FROM: Clyde P. Hyatt, Acting Chief Bureau of Highway Statistics SUBJECT: Highway Mileage - County We are forwarding, for your information, the approved copy of Form HPS 39 for the extension of Carriage Lane in Kent County. In April of 1971, the State Roads Commission accepted Carriage Lane into the Kent County maintenance system. Through a clerical error, the section just formally accepted (between Collins Avenue and Watergate Way) was also credited to the county. Therefore, while the true mileage is now tabulated correctly, there will be no visible change for this road in the revised County Mileage Tabulation to be forwarded shortly. Should you require additional information on this road, please advise. CPH:ELD:dah Enclosure

ALIE THE THE REAL PROPERTY. Charles on the state of the s THE SHOP IN THE SECOND STREET WAS BUILD BY THE BUILD OF THE PARTY. The said of the sa

May 5, 1977 Mr. Edmon H. Deringer Res. Maintenance Engineer State Highway Administration Elkton, Maryland 21921 Ra' Higher on Mileoys County Dear Mr. Deringer: We are forwarding, as per your request at our meeting, an outline of the discrepancies between our tabulation and several sign postings on Cecil County Roads. Any changes which affect tab accuracy, should be forwarded along with county improvement reports at the end of the year. Accompanying this letter is the new Cecil County Index Map reflecting all changes made during the 1977 verification. 1) Co. 299 now to be listed as two different numbers (see new listing); Frazer's Lake Rd. (Co. 522) and New Cut Rd. (Co. 299). Note: No signs in field. 2) Co. 175 now listed as two different numbers; Marley Rd. (Co. 175) and Deaver Rd. (Co. 523) Note: No signs in field to indicate change. 3) Co. 31, Wilson Rd. is posted as Hatchery Rd. N.B. from Md. 273. 4) In Oakwood Area, numerous postings (e.g. Co. 4, Co. 5, Co. 6, Co. 399) do not agree with tabulation. 5) Co. 64, England Creamery Rd., is still posted as Ed Crothers Rd. 6) Co. 78, Post Rd., is still posted as Hopewell Rd. Thank you for your cooperation now as in the past. Very truly yours, Walter J. Dombroski, Party Chief Bureau of Highway Statistics 1123 N. Eutaw Street Baltimore, Maryland 21201 WJD:jb

Control our cent and control of the 



Harry R. Hughes Secretary Bernard M. Evans

PLEASE REPLY TO: OFFICE OF DISTRICT ENGINEER 9300 KENILWORTH AVENUE GREENBELT, MARYLAND 20770

### GREENBELT

May 2, 1977

## MEMORANDUM

TO:

Thomas L. Cloonan, Chief

Bureau of Highway Statistics

FROM:

M. S. Caltrider District Engineer

SUBJECT:

Great Seneca Highway

Montgomery County

MAY 4 1977
BUREAU OF HIGHWAY

STATISTICS

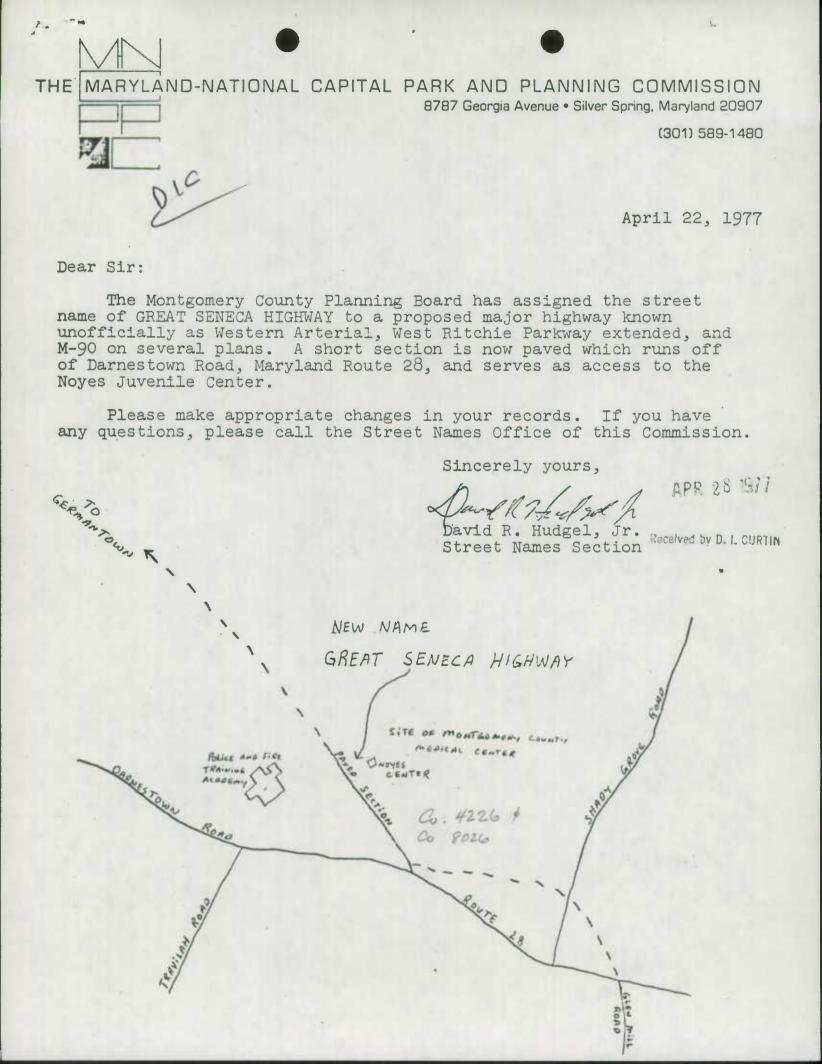
Attached for your use is correspondence concerning the name assigned to a new section of roadway in Montgomery County.


> M. S. Caltrider District Engineer

DIC:bak Attachment

cc. Frank R. Thompson Raymond Plummer

P.O. Box 717 / 300 West Preston Street, Baltimore, Maryland 21203 geron as well as





Thory Mr. Country May 2, 1977 Mr. Nicholas J. Scarpa County Engineer P.O. Box B La. Plata, Maryland 20646 Dear Mr. Scarpa; We are in receipt of your letter to Mr. Frederick J. Gottemoeller, Director of the Office of Planning & Preliminary Engineering, dated April 26, 1977, regarding approved copies of H.P.S. 39's. Enclosed is a copy of the approved form for Tulip Drive, which we assigned as County Route 509. This form was inadvertently filed with our office copy. In accord with our procedures, the original is being forwarded to our District Engineer, Mr. Arnold L. Gardner. Please be advised that the approved H.P.S. 39's for the remaining roads noted in your letter were forwarded to Mr. Arnold L. Gardner on February 24, 1977. A copy of our letter of transmittal is attached for your reference. As for the recent submittals by Charles County, this office has six roads pending approval. These are: Holly Tree Road Edelen Drive Edelen Court Laurel Drive (Extension) Laurel Court Oakwood Circle Upon approval and processing of these roads, the completed H.P.S. 39 Forms will be forwarded to Mr. Arnold L. Gardner. Should you require additional information, please advise. Sincerely, Mr. Thomas L. Cloonan, Chief Bureau of Highway Statistics CPH:ELD:jb ce: Mr. Arnold L. Gardner Enclosures (2)

The cost of the late of the contract of the contract of the contract of the contract of the

RAYMOND T. TILGHMAN, PRESIDENT ELEANOR F. CARRICO JAMES F. DENT



THOMAS C. HAYDEN, JR. ATTORNEY

ARDATH E. CADE
COUNTY ADMINISTRATOR

## County Commissioners of Charles County

P. O. BOX B
LA PLATA, MARYLAND 20646
(301) 934-8141 OR D. C. 870-3000

April 26, 1977

Mr. Frederick J. Gottemoeller
Director
Office of Planning and Preliminary Engineering
State Highway Administration
300 West Preston Street
Baltimore, MD 21201

RE: Road Acceptance for County

Dear Mr. Gottemoeller:

Recently, Charles County has not been receiving copies of the signed approved copy of the Road Condition Survey Report  $\underline{\text{H.P.S. 39}}$ , on roads submitted for acceptance to the County maintenance program.

It would be greatly appreciated if copies of reports for the listed roads could be forwarded to the County:

Tulip Drive
Dower Drive
Sky Lark Drive - Winkler Lane - Winsor Drive
Boxwood Circle - Boxwood Court - Red Spruce Court and
Strawberry Drive
Randall Drive - Clifford Drive - Brookwood Extended
Newman Drive
Della Court
Cracklingtown Extended - Cindy Lane

There are also several more recent reports that we would like forwarded provided they have been approved.

Sincerely,

Nicholas J. Scarpa County Engineer BECEINED

APR 28 1977

APR 29 1077

# # 1, # 1-1,

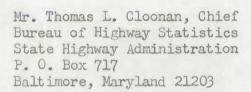
BUREAU OF HIGHWAY STATISTICS

## Roads Division - Department of Public Works

WEST ROAD, P. O. BOX 1897, SALISBURY, MARYLAND 21801 PHONE: 301 749-3187

C. KIRK BANKS Roads Engineer

April 15, 1977



Dear Mr. Cloonan:

Returned herewith is the County Highway Location Reference File and maps which were returned to us earlier this year by Tom Landon.

In most cases, we have revised our records to agree with these sheets. However, we have noted in red additions, corrections, and deletions which we believe are correct.

Roads Engineer

CKB: 1b Enc.

Division - Departmen


TV-D D CARLES

BUREAU OF HIGHWAY

DEAR MR. LAIRD:

IN REGARD to YOUR LETTER, HERE ARE THE ANSWERS TO YOUR THREE QUESTIONS.

- THE INVENTORIED COUNTLESS ROADS SUBSEQUENT TO THE INVENTORY IN QUESTION, THEREFORE IT IS IMPOSSIBLE TO RECOLLECT THIS SPECIFIC ROAD
- (2) ROAD INVENTORY IS BASED ON THE TUDGMENT OF THE PARTY CHIEF AND ON CERTAIN INDENTORY PROCEDURES WHICH ARE BASIC. I CHECK ALL ROADS IN THE FIELD AND BEFORE THEY ARE PUT ON THE MAP THEY ARE DISCUSSEL WITH THE COUNTY ENGINEER FOR HIS APPRIVAL. AS FOR THE CLEAR WIDTH YOU SEEM SO CONCERNED ABOUT IT IS OF NO BADIO VALUE EXCEPT TO GIVE AN IDEA OF A CLEAR VIEW OF THE ROAD, DO NOT MUTAKE CLEAR WIDTH WITH RIGHT OF WAY WIDTH, IT IS ENTIRELY DIFFERENT. CLEAR WIDTH IS SIMPLY A JUDGMENT OF THE PARTY CHIEF AND HAD DO FURTHER SIGNIFICANCE. GENERALLY IT 15 A MEASURE BETWEEN DITCHES, POLES, ETC. REGARDING THE DIFFERENCE OF 12' AND IL, THEY BOTH ALE PRUBABLY CORRECT DEPENDING ON WHERE THE KIND IS MEASURED. ALL COUNTY ROADS VARY AT LEAST A FLOT GOING IN AND OUT AT ONE POINT OF ALLOWER
- THE COUNTY ENGINEER THE COURTER OF THE ENDING OF THE HOUSE FROM THE END OF THE COUNTY ROAD IN ORDER FOR CULTURE TO BE PLACED ON THE MAR. THIS ROAD, AS ALL OTHERS, WAS CHECKED WITH THE COUNTY ENGINEER THE OLDER INVENTORY WOULD NOT BE AS ACCURATE DUE TO THE FACT THAT THE OLDER ODOMETER DEVINES USED WHICH ARE ACCURATE




WITHIN 100' IN TEN MILES, BUT AT THAT TIME IT WAS THE BEST WE HAD.

I HOPE THIS IS SUFFICIENT FOR YOUR

SINCERELY,

ARTHUR THOMAS LANDON, JR.




March 2, 1977 Mr. Francis L. Laird 2664 Baumgardner Road Westminster, Maryland 21157 Re: Highway Mileage - County Dear Mr. Laird: Your letter of February 23, 1977 addressed to Mr. A. Thomas Landon was received in this office on Thursday, February 24, 1977. Inasmuch as we establish the inventory procedures, Mr. Landon asked that I reply to your request. With regard to the C. W. (clearwidth) as indicated on the two inventory sheets, please be advised that this is a judgment item that is determined by the Chief of the Inventory Party and has no bearing on right-of-way widths. At the time of the inventory of November 24, 1965, the road in question according to the Chief of the Party showed a clearwidth of 16 feet; however, in 1962 when Mr. Landon inventoried the road, it had apparently grown over the edge of the surface treated area and he indicated a clearwidth of 11 feet. It is a requirement of the Inventory Party to record clearwidth on all inventories where there are no other visible means such as shoulders, ditches, curb and gutter, etc. to determine the maximum extremi ties of roadway width. If you will refer to my letter of September 17, 1975 (copy attached) to Mr. Robert Temple, I believe you will find this should be self-explanatory and should answer any questions you may have regarding the actual mileage of this road as it is now recorded. In summary, the County is responsible for the maintenance of their roads and our responsibility is to record and report the mileage data as certified by them for the Distribution of the Motor Vehicle Revenue Funds. In the case of the Ralph Baumgardner Road, an error was made in the early '60's and has since been corrected when notified by the County in September, 1974. Trusting this is the information you desire, I remain Very truly yours. Clyde P. Hyatt, Chief Records Statistics Section Bureau of Highway Statistics CPH:dah Attachment bcc: Mr. John L. Armacost

February 23, 1977 2664 Baumgardner Ra Westmenster, md. 21157 Dear Mr. Fundom, I have needed to talk to you for some time beet ferhaps a letter will do instead, I have enclosed the following papers to help you answer my questions. Da general location major, (2) Road Deventory Sheet dated 11-24-65 holice this shows Co. 491 as being 34 of a mile and showing a 12 For hard surfaced road with a 16 CW. 3 Road Inventory Sheat dated 9-22-72 completed by you showing Co, 63 or same as previously known as Co. 491 showing 11G or hard surface road and 11 CW. I have ckecked all the Boad dwentory sheets that you did in Carroll County at this time and I can only find one other road with the Mard surface same as the C.W. also (6.63 road is the only one in which the

CiV was reduced to be the same as the hard surface, Guestions; ODoyou remember why you did this? Dalso assuming someone toldyou to do this, Who was it? If you don't know the name, do you know where they live or what official Office that they held. 3) I see you look the road to the distance of 1.08 or to Mr Baumgardner's house, who told you to-do this? I think that I have developed a reason for the lawsent which was feled against me and coat me about 8000 to protect myself but solved nothing, I am getting ready to present another case to the Court or County Commissioners, so would like to-have your view of what haffened at that time. Ihope this letter will be

. Page# 2 sufficient rather than issuing you a subjection to affect the trial. I would affreciate it if you could give me your answer by march 15th, 1977. I want to thank you inadvonce for your kind consideration and cooperation in this matter. Sincerely Francis I. Land a land owner on said road. Enclosures.




#3.)

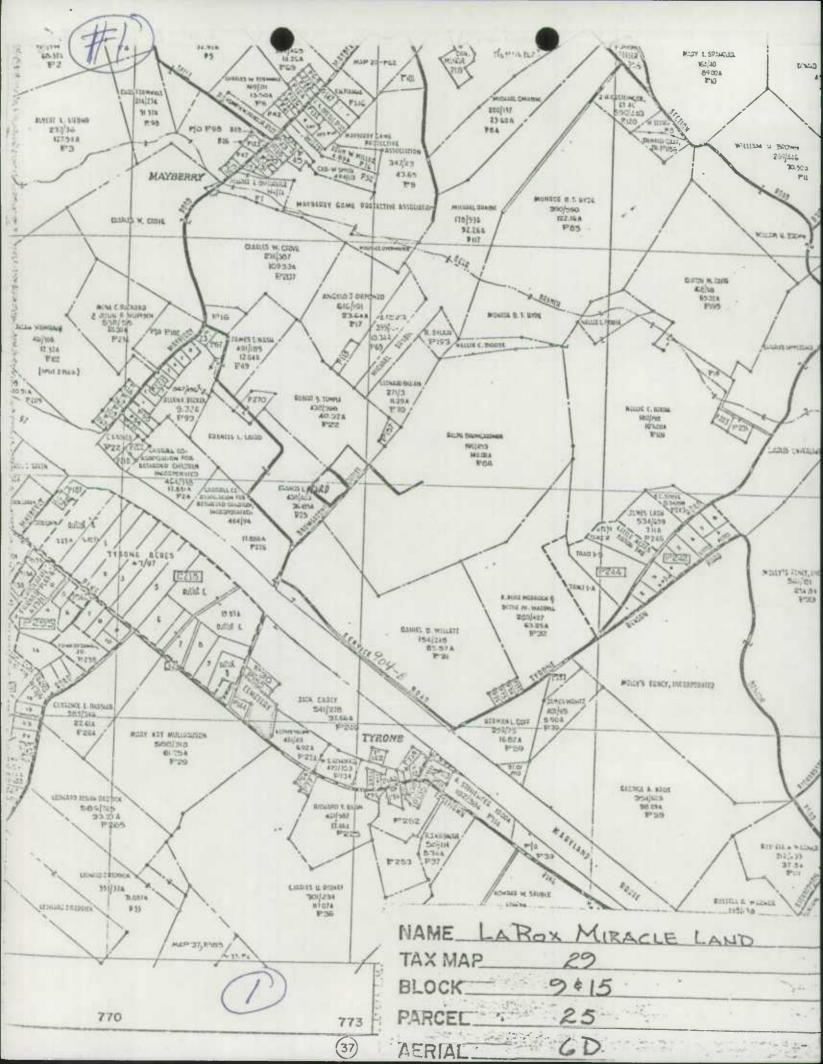
## ROAD INVENTORY SHEET


#3)

Party Chief L. LANDAN Recorder WILLIAM TELL	Road No. M.D. 704 B Road Name BALFH BAUM SAFLWER ED. Sheet No. 1 0/ 1
Map No. 2	County Canull - District State Coordinates


	State Coordinate	es	
7			
	POAD 108 END	F	1
		2.01	101
	1/23	90°)	
			10%
	101		1
4			
1.40°	0.93		
H-700'	089		
(Y)			-
14 F-900'	174		
			111/
115° 1	6:625		11'6
			11'6
1	062	ENV SIA & NAVE	1
		3%, 2mp	
	, 563	3. 600	
180°	54		
		6 6 - 1	
1,59	023	F-500'	
		· · · · · · · ·	
110	0.9	GO CAN.	-1 18
		7001	2.5'2
	0.7/	70 1	28
	7 PRONTE RD.		1
	(0. 000	7/	
V			







(Rev. 1961) ROAD INVENTORY SHEET RALPH BAUMBARDNER Sheet No. County IN W of Alcohologer) 15.11 110% 11: pr. ... 1 - 216. 11 7100 F-1.00 do 1.00 5- 5- 000 20 17-5 13'EF 0.00. 24'Cas Mort Green State Index map # 2 ref. A10 Mr. Joseph Cloonan - SRC Room 406 Jackson Towers



September 17, 1975 Mr. Robert Temple 2666 Baumgardner Road Westminster, Maryland 21157 Re: Highway Mileage - County Dear Mr. Temple: In regard to our telephone conversation of Tuesday, September 16, 1975, please be advised of the following: On September 9, 1973, a letter addressed to Mr. Ralph Baumgardner from Carroll County, with a copy to this office has apparently resolved any discrepancy that may have existed over the past years. It now appears that the original section of road from Md. Route 32 near Baust Church northerly to the Baumgardner property line for a distance of 0.32 mile was taken into the County system prior to the construction of Md. 97. Due to the construction of Md. 97 the old section of road between Md. 32 and 97 was severed, requiring us to provide an access road from Tyrone Road into the Baumgardner Road. In 1965, when our inventory parties ran this road for verification from Tyrone Road to end of State maintenance at milepoint 0.62, they inadvertantly continued on for 0.34 mile to a surface break and recorded this as a county section. In essence, it appears that an error was made and we were instructed by Carroll County in their letter of September 9, to delete the 0.35 mile from the County system which is, in reality, a private road, leaving 0.11- mile of County road; that mileage being beyond the end of State Highway Administration maintenance. If I can be of any further assistance in this matter, please advise. Very truly yours, Clyde P. Hyatt, Chief Records Statistics Section Bureau of Highway Statistics CPH:mt

The Walt of Samuelensky Land Land Street and Co. 1. July 4 and the proof which the supplier of the suppli The state of the s

February 3, 1975 Mr. Francis Laird 2664 Baumgardner Road Westminster, Maryland 21157 Dear Mr. Laird: Re: Highway Mileage - County Reference is made to our meeting of Thursday, January 30, 1975 regarding the maintenance jurisdiction of County Road 491 (Ralph Baumgardner Road). After reviewing our records we find that the road in question was an OP (Other Public) road until 1964 when the county reported it as being a part of the County Road System. When the State constructed Md. Route 97 we were obligated to provide access to Baumgardner Road. In doing so, we assigned Md. Route 904-B to the State section from Tyrone Road to end of State maintenance at milepoint 0.62. At this point the County maintenance began and ended at milepoint 0.96 which was reported on Road Improvement Form HPS-20 dated 1964 as an addition to the County Highway System. Since that time the County has been realizing monies from the Motor Vehicle Revenue Funds for the maintenance of this road. To further substantiate the above, we are enclosing, for your information, the following: 1. Letter from Mr. John H. Diven, Director of Public Roads, Carroll County, under date of January 29, 1965 submitting the road improvement report for the dalendar year 1964. 2. Copy of road improvement report dated 1964 and signed by Mr. John H. Diven. 3. Copy of field inventory sheet of Md. 904-B and County 491 dated November 24, 1965. 4. Copy of improvement map submitted by Carroll County indicating the location of the addition to the county system for the year 1964. The surface types as shown on the HPS-20 form in column 6, and on the inventory sheet are defined as follows: E Type - Gravel or stone road F Type - Bituminous surface-treated road I Type - Bituminous concrete or sheet asphalt road

A STATE OF THE PARTY OF THE PROPERTY OF THE PARTY OF THE

Mr. Francis Laird Page 2 Highway Mileage - Carroll County In columns 9 and 10 on the HPS-20 form under the category of "Systems" the code number 4 indicates other public road, and 3 indicates it as being a county road. In 1972 we made a complete inventory of all the roads in Carroll County and at this time Ralph Baumgardner Road, now County Road 63, was inventoried (copy attached). When the field party inventoried this road it was run to road end at milepoint 1.08, thereby crediting the county with additional mileage. This error has since been corrected and will be reflected in our mileage tabulations for the year ending December 31, 1974. All of the enclosed copies are prints from the original documents held in the files of the State Highway Administration. Should you require additional information regarding this submission, please advise. Very truly yours, Clyde P. Hyatt, Chief Records Statistics Section Bureau of Highway Statistics CPH:mt Enclosures

What Store was at 11 this or

## CARROLL COUNTY ROADS DEPARTMENT

180 WILLIS STREET

WESTMINSTER, MARYLAND 848-8961

COUNTY COMMISSIONERS
G. HERBERT RICE, JR., PRES.
J. NORMAN GRAHAM, VICE PRES,
JOHN D. MEYER, SEC.

September 9, 1974

JOHN L. ARMACOST, DIRECTOR

Co 63 Baumgardner Rd.

Ed Co maint at 0.73

milas. state ment aco
to 0.62 Day Section
Tocyond M.P. 0.73 Is Private

Mr. Ralph Baumgardner 2650 Baumgardner Road Westminster, Maryland 21157

> Re: Ralph Baumgardner Road From Maryland Route 32 near Tyrone, Maryland

Dear Mr. Baumgardner:

There has been much conflict about the portion of the subject road which is maintained by the Carroll County Roads Department, the State Highway Administration, and that which you own and maintain.

After a considerable amount of research and with much assistance from Mr. Clyde Hyatt, State Highway Administration, we have arrived at a definite answer as to the responsibility of the various agencies and individual property owners.

Research going back to 1951 concerning the roads inventory indicates the following. The mileage assigned to the roadway was 1.21 miles. This commenced at Route 32 near Baust Church. At your near property line to Route 32 a ninety degree turn to the right was indicated. The remaining length more or less paralleled Route 32 and entered onto Tyrone Road near what is now the service road entrance maintained by the State Highway Administration.

In years since that time and prior to Maryland Route 97 having been constructed the portion of the roadway from your near property line to Tyrone Road was deleted from the County Roads inventory. A mileage figure of 0.46 of a mile remained.


The 0.46 of a mile is shown in our inventory today. This is not proper. If Route 97, which was constructed in 1963, had not severed the old route the mileage indicated would be proper, ie., from Route 32 in toward your property.

As has occurred since the new highway (Route 97) has been placed in service the roadway from Route 32 and the mileage has continued in roadway inventories even though same was severed by the new facility.


RECEIVED


SFP 10 19 "

BUREAU OF HIGHWAY STATISTICS




Mr. Ralph Baumgardner September 9, 1974 Page Two By copy of this letter to Mr. Clyde Hyatt, Bureau of Statistics, State Highway Administration, we are requesting that the portion be deleted from Route 32 to the end of State Maintenance of the service road, a distance of 0.35 of a mile. The portion remaining to be maintained by the County will be 0.11 of a mile, said mileage beyond the end of State Highway Administration Maintenance. This, in effect, indicates maintenance to the Baumgardner Property Line which is the area in which the ninety degree turn in the road was shown on early state maps and inventory. It is hoped, by this brief history, that the situation concerning all interested parties is resolved. Very truly yours, John o Amainst JOHN L. ARMACOST Director of Public Roads JLA:pc cc: Mr. Clyde P. Hyatt Bureau of Statistics State Highway Administration





Co 491 ROAD INVENTORY SHEET Road No. 111 004-2 Party Chief E. School 192 HOW RALPH BAUMGARDINER Recorder Sheet No. /////
Date //-://-// Chainman TYRONE Comproce. (It w of the muster) County 06 8 x=6 Priving -- sicil 1. 900 F-600' 0177 E- Son! 0 22 0 PC Go Conte 24-20 000



772-651

## ROAD INVENTORY SHEET

Party Chief E. Schoyler Recorder C. Foretst

Chainman

Co 558


Road No. 18

Sheet No. 10F1


Date 11-24-65

County CHICCL

				1		
	-					
					<u> </u>	
	· dp					
	mo	1		90	Production and Control of	
	1711	71		7/		
		15'				
		0				
		V KOOD	EN0 26			
		0	26			
All Ewing Loss War		~	10	END C	15 27	
		L	10	DVD C		
				A , .	/) . //	
		0	04	CHURCH	12 G-CEM	10'E
						16 Cm
Hara Hill Control	mo	0	00	32		
Charles In the last						







DECENVEUI
JAN 38 1965
PLANNING & PROGRAMMING
City or Town

.S.R.C. District No. County Carroll - Mail Routes


1964 For Calendar Year Ending

Road	Location		desig-		Changes Made in				Mileage					
Number	P	-	nations		Туре		. Width		System	Built Addi		- Aban-		
Number	From	To		Miles	From	To	From	To	From	To	(New)	tions	doned	Remarks
(1)		(2)		(4)	(5)	(6)	(7)	(8)	(9)	(10)	(11)	(12)	(13)	(14)
Market Street,	District 1	O.P. #42 ×	1 50	1.00	.51	E 70	G487	2216	4	3		1.00	.51	Fairground Avenue
	District 2	O.P. #18	4-3	-50		足馬	6401	12	4	3		.50	32	Ralph Baumgardner
DUP	District 2	O.P. #33	1049	1.20	1795	E		12	-4-	-3-	-	1.20		#72 to 89
	Dietriet 2	O.P. #32	45	50	-6	E		-12-	-15-	3		-,50	-	#72 to 96-
bes not Erist	District 2		46	.70		E		12	- 4	3		.70		Cookson Lane -
Co 526	District 2		47	50	.20	E	55	2210	4	3		-50		Haine's Lane
CA 527	District 2		- A8	.20	.R	E.		12	4	3		-30		Buffington's Lane
	District 3	O.P. #60	c 49	1.50	1.40 €	I 75	6492	12	16	3		1.50		Kowomu Trail
	District 3	O.P. #35	C 50	1.00	1.22	-	0.493	-	1.	3		1.00		140 to 140
	District 3	O.P. #25	C 51	.25	€.26	E 70	G-494	12	1.	3		.25		Wentz Lane
6528	District 3		52	.20		ZC		1210	1.	3		.20	-	Murray-Myers Lane
0529	District 4	O.P. #none		-67	0.19	PC		128	L	3		.67		Off Winer Roadwows
	District 5	O.P. #129	0 64	.15		E 78	C 495	22/4	7.	3		.15		367 top130
	District 5	O.P. #130	2 55	.15	111	E 75	6496	12/4	1.	3		.15		365 to 129
60530	District 6		X 56	.22		BC	Ferr	128	1.	3		.22		Bachman Valley Rd.
									-			9 6 6		@ Cemetery
es Exis	District 6	- NONE				R		12	7.	3	-	45		Tracy Lane
	District 6	O.P. #695	7 258	.59	.60		G497	12	1.	2		.59		150 to 151
CO 290	District 7	Co#290	C 59	105	.35	E		12	1.	2		.45		Leidy Road Extd.
heshet birist		Kerner	60	25_		E		12	L	3		.25		Spring Mills Road
		Totals	The second secon	10.58					No.			10.58	-	SPILLIE FILLES ROBU

It is hereby certified by the undersigned that the additions and revisions reported each year pertain to roads legally a part of the County road system and title to same is vested in the constituted authorities of the political sub-division for which the report is filed. It is further certified that all roads shall be at least 30 feet wide in accordence with Section 145 of Article 25 of the Annotated Code of Maryland (1957 Edition).

Submitted By	Date
Official Title	Date
Reviewed For Dist. Engr. By	Date
Official Title	4-7-

Reviewed For Co. Rds. Engr. By Official Title Director





March 8, 1977 MEMORANDUM TO: Mr. Arnold L. Gardner District Engineer - District #5 Clyde P. Hyatt, Chief FROM: Records Statistics Section Bureau of Highway Statistics SUBJECT: Highway Mileage - County We are forwarding, for your information, approved copies of Form HPS 39's for the county roads listed below. These roads will be included in the improvement listings for the calendar year 1977. Co. 323 Loblolly Lane Calvert County -Co. 324 Herring Way Co. 325 Crow's Nest Lane Co. 326 Phile Road Co. 327 Hillside Place Co. 328 Burgess Road Co. 329 Recker Road Co. 330 Sherwood Avenue Co. 331 Highview Road Co. 332 North Street CPH:ELD:dah Enclosures

Section Street Street, Section 1 A Links Hard To Telegraph Telegr

MEMORANDUM

TO: Mr. James M. Wright
District Engineer - District #2

FROM: Clyde P. Hyatt, Chief
Records Statistics Section
Bureau of Highway Statistics

SUBJECT: Highway Mileage - County

We are forwarding, for your information, approved copies of Form HPS 39's for the county roads listed below. These roads will be included in the next improvement listing for Cecil County.

Co. 383 Riverside Drive (Extension

Co. 461 Vinyard Drive (Extension)

Co. 462 Nantucket Drive (Extension)

Co. 474 Lakeside Drive (Extension)

Co. 497 Katherine Court

Co. 498 Kelly Court

Co. 499 Kristopher Way

Co. 500 Dennis Drive

Co. 501 Evan Drive

Co. 502 Shah Drive

Co. 503 Farah Drive

Co. 504 Nahide Drive

Co. 505 Spready Oak Lane

Co. 506 Silchester Drive

Co. 507 Sheffield Lane

Co. 508 Cambridge Road

Co. 509 Superior Court

Co. 510 Champlain Road

Co. 511 Cayuga Lane

Co. 512 Conowingo Court

Co. 513 Seneca Court

Co. 514 Louise Court

Co. 515 Michigan Court

CPH:ELD:dah Enclosures

AT A STATE OF THE PARTY OF THE North State of the State of the

February 24, 1977

## MEMORANDUM

TO: Mr. Arnold L. Gardner

District Engineer - District #5

FROM: Clyde P. Hyatt, Chief

Records Statistics Section Bureau of Highway Statistics

SUBJECT: Highway Mileage - County

We are forwarding, for your information, approved copies of Form HPS 39's for the county roads listed below. These roads will be included in the improvement listings for the calendar Year 1977.

St. Mary's County Co. 640 Chesapeake Drive

Co. 641 View Court

Co. 642 Cherri Lane

Co. 643 Emma Lane Co. 644 Hickory Lane

Co. 645 Hunt Court

Co. 646 Guenther Drive

Charles County Co. 335 Cracklingtown Rd. (Extension)

Co. 435 Brookwood Drive

Co. 437 Randall Drive

Co. 514 Strawberry Drive

Co. 519 Dower Drive

Co. 520 Skylark Drive

Co. 521 Winkler Lane

Co. 522 Winsor Drive

Co. 523 Newman Road

Co. 323 Newman Moad

Co. 524 Boxwood Circle

Co. 525 Boxwood Court

Co. 526 Red Spruce Court

Co. 527 Clifford Drive

Co. 528 Della Court

Co. 529 Cindy Lane

CPH:ELD:dah

Enclosures

The part of the second of the Part of the THE RESIDENCE OF THE PARTY OF T

February 2, 1977 MEMORANDUM TO: Mr. James M. Wright District Engineer - District #2 FROM: Mr. Clyde P. Hyatt Bureau of Highway Statistics SUBJECT: Highway Mileage - County We are forwarding for your information, an approved copy of form H.P.S. 39 for the county road listed below. This road will be included in the improvement listings for the calendar year 1977. KENT COUNTY Co. 244 - Shorewood Rd. In the event you have any questions regarding this submission please advise. CPH: jb Enclosure

of all the day to gother the real managements of the latter of the latte

February 2, 1977 MEMORANDUM TO: Mr. Donald Q. Hall Assistant Residence Maintenance Engineer Prince Frederick, Maryland FROM: Mr. Clyde P. Hyatt Bureau of Highway Statistics SUBJECT: Highway Mileage - County Pursuant to our telephone conversation this date I am enclosing sections of the Calvert County Map of 1947 indicating the location of the road in question along with the signatures of the County Commissioners certifying that this road was infact a county road at that time and is still being carried in our records. I might add that we have the only certified map that is presently available. In the event additional information is required please do not hesitate to contact us. CPH: jb Enclosures

February 1, 1977 MEMORANDUM TO: Mr. J. Douglass Bond Resident Maintenance Engineer St. Mary's County FROM: Clyde P. Hyatt, Chief Records Statistics Section Bureau of Highway Statistics SUBJECT: Highway Mileage - County As you know, field personnel from this office were engaged in the verification of the county route mileage of St. Mary's County during the months of October and November. 1976. In transferring this verification data to our office records, it was noted that a number of roads have shown an increase in mileage. According to our field personnel, these increased mileages were brought to your attention, and verbally confirmed by you. However, we cannot officially accept additional mileages unless the reporting procedure utilizing Forms HPS-39's is followed. The roads in question are described in detail as follows: 1) Co. 64 (Dobry Rd.) 1975 mileage: Starting at Co. 63, Mount Zion Church Rd. and extending northeasterly for a distance of . 93 mile. 1976 mileage: from Co. 63 northeasterly for a distance of .97 mile. (.04 additional) 2) Co. 389 (Portney's Overlook Rd.) 1975 mileage: from Md. 235 easterly for a distance of .73 mile. 1976 mileage: from Md. 235 easterly for a distance of .92 mile. (.19 mi. additional) Kindly check these roads and indicate which mileages are to be considered correct. Should the additional mileages be desired, please initiate HPS-39's for the appropriate sections and forward to Mr. Arnold Gardner as soon as possible. CPH:ELD:dah

LOOK TO COLUMN TO ME THE RESERVE OF THE PARTY OF THE to the second matter than 1800 for the second of the secon THE PARTY OF THE P

January 31, 1977 MEMORANDUM TO: Mr. James M. Wright District Engineer - District #2 FROM: Clyde P. Hyatt, Chief Records Statistics Section Bureau of Highway Statistics SUBJECT: Highway Mileage - County We are forwarding for your information, approved copies of Form HPS 39 for the roads listed below. These roads will be included in the improvement listings for the calendar year 1977. Talbot County Co. 297 - Elliott Road Co. 298 - Bantry Drive In the event you have any questions regarding this matter, please advise. CPH:DAB:dah Enclosures

the second of th Chigh wister Tourists of Both value of the Presence

January 18, 1977 MEMORANDUM Mr. Edmon H. Deringer TO: Resident Maintenance Engineer Elkton, Maryland FROM: Clyde P. Hyatt, Chief Records Statistics Section Bureau of Highway Statistics SUBJECT: Highway Mileage - County We are in receipt of a road improvement report (HPS-20) dated December 31, 1976. from the Town of Elkton. Their report indicates two (2) roads as being transferred from the Cecil County Roads System to the Elkton Municipal Street System. The two roads involved are: Co. 494 (Milestone Rd.) - from W. Village Rd. (OP 205) Southerly, .27 miles towards Bowling Lane (Co. 228) Co. 190 (Maryland Ave.) - from Md. 213 towards Park Circle for a distance of . 11 mile In reviewing the road improvement report from Cecil County, it was noted that the roads in question were not reported as being transferred to the Town of Elkton. If Elkton has title to the above roads, we must have written verification from you. Enclosed is a Form HPS-20, which must be completed and signed by you, deleting these roads from the County System before they can be credited to the Town. Also enclosed are four (4) copies of Form HPS-39 to be completed in duplicate for each subject road. If you have any questions regarding this matter, please contact this office. CPH:ELD:dah Enclosures (5) cc: Mr. Joseph Hotra Dept. of Planning & Zoning P. O. Box 157 Elkton, Md. 21921

LANCE TO THE REPORT OF THE PARTY OF THE PROPERTY OF THE PARTY OF THE P the same of the state of the state of the same of the APPLY THE PARTY

December 23, 1976 Mrs. Ilene Y. Staub Baltimore County Bureau of Highways 111 West Chesapeake Avenue Highway Milas go County Office Building Re: County Inventory Towson, Maryland 21204 Dear Mrs. Staub: In response to your telephone request with Mr. Bochenek, we are enclosing copies of the following road inventories and the reason for assigning new numbers. Also attached are maps showing the location of the roads in question. Co 6114 (222 Unnamed) - Our field party was inventoring Rossville Blvd. which was built by the County with Federal-aid funds. This new road was field checked and assigned to the County Road System. Co 6115 (Sunnyside La.) - This road was part of Co 4551 (Sunnyside La.). Our field party found this road barricaded on the east side of Rossville Blvd. This barricaded section was then assigned a new number. Co 6116 (Square Ridge Rd.) - Same as Co 6114. Co 6117 (Ross Ridge Rd.) - Same as Co 6114. Co 6118 (Ridge Rd.) - This was part of Co 4459 (Ridge Rd.) which was separated into two sections by the construction of Rossville Blvd. One section retained the old number and the other section was assigned Co 6118. Co 6119 (Essex Ave.) - This road was part of Co 4766 (Essex Ave.). It was separated in two sections by the construction of Md. 702. One section retained the old number and the other section was assigned Co 6119.

this interest age on the first short of the of the period - DO DO SEC OF MANY DESCRIPTION OF THE PARTY OF THE PARTY

Mrs. Ilene Y. Staub December 23, 1976 Page 2 Co 6120 (Hollifield Rd.) - This was part of Co 2366 (Johnycake Rd.). Our data processing system requires each road inventory to have only one name. So this section of Co 2366 known as Hollifield Rd. was assigned to Co 6120. Co 6121 (Catherne Ave.) - This was part of Co 4732 (Catherne Ave.) which was separated into two sections by the construction of Md. 702. One section retained the old number and the other section was assigned Co 6118. Co 6122 (Bunker Hill Rd.) - This was part of Co 128 (Bunker Hill Rd.). Due to the bridge being out over the Gunpowder River, County number 6122 was assigned to the separated section. Co 6123 (McClean Blvd.) - This was part of Co 3413 (Hillsway Ave.). Our data processing system requires each road inventory to have only one name. This section of Co 3413 known as McClean Blvd. was assigned to Co 6123. Co 6124 (Bosley Ave.) - Due to the reconstruction of Bosley Ave. and Burke Ave., the old section of Bosley Ave. remained and was assigned to Co 6124. Co 6125 (Baltimore Ave.) - This was part of Co 1173 (Baltimore Ave.). Due to construction in the area, Co 1173 was separated into two sections. One section retained the old number, the other section was assigned Co 6125. Should any further assistance be necessary, please do not hesitate to contact this office. Very truly yours, Clyde P. Hyatt, Chief Records Statistics Section Bureau of Highway Statistics CPH:DAB:dah Enclosures

Comment of the commen a seem at the little of the process of the little of the l Land to the Contract of the land of the contract of the contra The second section of the second seco The first owner are the second of the second a. To be a supplied to the party of the state of the stat

December 9, 1976 Mr. Douglas J. Bond Aury Mi-Co Resident Maintenance Engineer Saint Mary's County Re: County Road Inventory Leonardtown, Maryland Dear Mr. Bond, At the meeting of December 1,1976 held in your office, you indicated that the following county roads were maintained by Saint Mary's County in their entirety. Co. 172 (unnamed) - From Co. 188 (Noland Rd.) to road end for a distance of 0.47 miles. Co. 188 (Noland Rd.) - From Co. 185 (Steer Horn Neck Rd.) to road end for a distance of 0.41 miles. Co. 470 (Old Rolling Rd. West) - From Co. 207 (Old Rolling Rd.) to road end for a distance of 0.18 miles. According to our records the above mention roads are maintained as follows: Co. 172 (unnamed) - From Co. 188 (Noland Rd.) to end county maintenance at mile post 0.25. The remaining section of this road is assigned to OP 237. Co. 188 (Noland Rd.) - From Co. 185 (Steer Horn Neck Rd.) to end county maintenance at mile post 0.17. The remaining section of this road is assigned to OP 243. Co. 470 (Old Rolling Rd. West) - From Co. 207 (Old Rolling Rd.) to end county maintenance at mile post 0.12. The remaining section of this road is assigned to OP 321. If Saint Mary's County has title to the OP sections of Co. 172, Co. 188 and Co. 470 we must have verification before we can credit the mileage to the county road system. Enclosed are copies of Form HPS 39 which must be completed before the OP road mileage can be credited to the county road system. If you have any questions regarding this matter please contact this office. Very truly yours, Clyde P. Hyatt, Chief Records Statistics Section Bureau of Highway Statistics CPH: DAB: 1b Enclosures

THE PARTY OF THE P the second of th the state of the s

December 9, 1976

TO:

Mr. Arnold L. Gardner

District Engineer - District #5

FROM:

Mr. Clyde P. Hyatt

Bureau of Highway Statistics

SUBJECT: Highway Mileage - County

We are forwarding, for your information, approved copies of Form H.P.S. 39's for the county roads listed below. These roads will be included in the improvement listings for the calender year 1977.

Calmana Comme				
Calvert County -	CO 274			
	CO 308	Lafayette Drive	CO 316	Dogwood Lane
	CO 309	Sunderland Drive	CO 317	Locust Court
	CO 310	Circle Court	CO 318	Ash Court
	CO 311	Indian Circle	CO 319	Sassafrass Court
	CO 312	Delight Court	CO 320	Persimmon Lane
	CO 313	Cape Leonard Drive	CO 321	Country Road
	CO 314	Peace Court	CO 322	Country Way
St. Mary's County -	CO 84	Maypole Road (extension)	CO 604	Southwell Lane
	CO 588	Burch Circle	CO 605	
	CO 589	Peacock Manor Road	CO 364	
	CO 590	Cotswold Drive	CO 607	
	CO 591			Handel Drive
	CO 592		CO 563	
	CO 593		CO 609	
	CO 594			Lacey's Lane
	CO 595		CO 611	
	CO 596			Liston Road
	CO 597		CO 613	
	CO 598	Kennedy Court		Gross Court
	CO 599			Gunther Drive
	CO 600	Oak Court	CO 616	
	CO 601			
		Curtiss Road	CO 617	
			CO 618	
	CO 603	Kirksted Court	CO 619	Therese Circle

St. Mary's County -CO 620 Ann Circle CO 627 Eagle Court CO 621 Daniel Circle CO 628 Hawk Court CO 622 Richard Circle CO 629 Starling Court CO 623 Dogwood Circle CO 630 Sparrow Court CO 624 Armstrong Drive CO 631 Bluebird Court CO 625 Cooper Drive CO 632 Claire Circle CO 626 Robin Court CO 633 St. Mary's Avenue CO 634 Charles Street

CPH: ELD: jb

Enclosures



Office of Director

Department of Transportation

## MONTGOMERY COUNTY, MARYLAND

ROOM 505 • 6110 EXECUTIVE BOULEVARD, ROCKVILLE, MARYLAND 20852 • 301 2000 468-4042

November 30, 1976

Mr. Thomas L. Cloonan, Chief Bureau of Highway Statistics P. O. Box 717 300 West Preston Street Baltimore, Maryland 21203

Dear Mr. Cloonan:

This letter is in reference to the recently distributed Montgomery County Road Inventory.

During the past four weeks we have been performing a preliminary review of these documents and there is evidence of a number of discrepancies between our actual maintenance limits and the limits described in your inventory. These discrepancies appear to be related to mileages being established by State personnel assigned to this County without being accompanied by a knowledgeable County representative.

We wish to put forth a sincere effort to correct the inventory; however, until such time as we are given the opportunity of accompanying your field personnel, our efforts will be ineffective.


Therefore it is requested that prior to assigning your field personnel to Montgomery County, you contact Mr. Hartwood Cornell, Jr., Division of Operations, at 468-4018 several days in advance, advising the area and specific location, if possible, and he will make a County representative avaiable.

Thank you for your cooperation.

Sincerely,

Richard J. Lynch, Director Department of Transportation

cc: Office of Transportation Planning





DEC 2 1916

BUREAU OF HIGHWAY STATISTICS

Mr. William H. Ireland October 22, 1976 Resident Maintenane Engineer Clyde P. Hyatt Bureau of Highway Statistics Highway Mileage - County Pursuant to our telephone conversation of Friday, October 22, 1976, I am enclosing the following information as requested: 1) Copy of the inventory for Md. Rte. 290 formally County Road 8 dated 11/2/36. 2) Copy of inventory for County Road 7 (Fox Hole Rd.) dated 11/4/36, for a distance of 1.20 miles. 3) Section of 1947 certification map indicating the road in question and signatures of County Commissioners. 4) Current inventory of County Road 7 (Fox Hole Road) dated 6/5/67 for a total distance of 1.08 miles. In the event additional information is required regarding this submission, please advise. CPH:daw Enclosures

The American Course of the Samuel Sam

the Moon Goth October 21, 1976 Mr. Harry T. Skelly Roads Supervisor 121 W. Elder Street P. O. Box 1456 Cumberland, Maryland 21501 Dear Mr. Skelly: In accordance with your request, we are sending you two (2) copies of the 1976 Allegany County Index Map. Should any further assistance be necessary, please do not hesitate to contact this office. Very truly yours, Clyde P. Hyatt, Chief Records Statistics Section Bureau of Highway Statistics CPH:daw Enclosures

ingliador escribina

October 18, 1976 Mr. B. G. Bedford, Director Dept. of Public Works 308 Court House Elkton, Maryland 21921 Re: Highway Mileage - County Dear Mr. Belford: In accordance with your request, we are sending you one (1) copy each of the 1976 County and O.P. Alphabetical and numerical listings. Should you need further assistance, please do not hesitate to contact us. Very truly yours, Clyde P. Hyatt, Chief Records Statistics Section Bureau of Highway Statistics CPH:daw Enclosures

Megi. of Pape Person



Harry R. Hughes Secretary Bernard M. Evans Administrator

October, 1976

Gentlemen:

Re: Highway Mileage - County

As you know, the Bureau of Highway Statistics of the State Highway Administration has the responsibility to maintain records indicating the extent and composition of local highway systems within the State. The major purpose of maintaining this data is its use in the formula to distribute Gasoline Tax and Motor Vehicle Revenue.

Although this Bureau through its own efforts, such as the periodic field inventory of roads, and the local authorities cooperation in reporting additions and revisions annually, it has been some 28 years since the statewide highway mileage has been certified as to accuracy by the local officials.

In view of the above, this Bureau would like to make an appointment to meet with you in your office, at your convenience, to discuss means to authenticate our mileage records.

We look forward to hearing from you regarding possible meeting dates.

Very truly yours,

Clyde P. Hyatt, Chief

Chale P. Hatt

Records Statistics Section Bureau of Highway Statistics

CPH:mt





PLANKING & PRELIMITARY ENGINEERING

(harlf & Sandmer)

PLEASE REPLY TO: OFFICE OF DISTRICT ENGINEER PRINCE FREDERICK, MARYLAND 20678

September 27, 1976

## MEMORANDUM

Mr. Robert J. Hajzyk, Director

Office of Planning and Preliminary Engineering

FROM:

Arnold L. Gardner

Highway District Engineer

SUBJECT: County Road Name Changes

Enclosed is a letter from Mr. John B. Norris, Jr., County Engineer, St. Mary's County to Mr. Douglas Bond, Resident Maintenance Engineer, requesting name changes on the listed County roads so they may be incorporated into the 1977 Update of the County Highway Index Maps.

Thank you for your cooperation.

AIG: JND: oek

Encl.

Territoria de la Tira eing in the training of the property of the control Contraction of the second liver BUREAU OF HIGHWAY 916 08 435 JAMES TO



MOTHER COUNTY OF MARYLAND

Office of the County Engineer St. Mary's County, Maryland

COURTHOUSE
POST OFFICE BOX 351
LEONARDTOWN, MARYLAND 20650

September 22, 1976

Mr. Douglas Bond Resident Engineer State Highway Administration Leonardtown, Maryland 20650

Re: County Road Name Changes

Dear Mr. Bond:

JOHN B. NORRIS, JR.

COUNTY ENGINEER

TELEPHONE: 475-9121


Please distribute to the appropriate SHA offices in

District 5 and to the Baltimore Office of SHA the following

information in order that the names as stated below can be

incorporated into the 1977 Update of the County Highway Index Maps.

County Route Number	Previous Road Name	Current Road Name
3310	Tall Timbers Road	Herring Creek Road
J 3311	Tall Timbers Road	River Road
√3312	Camp St. Florence Road	Gerards Cove Road
/ 3313	Cabbage Alley Road	Collin Wood Road
√ 3489	Adams Drive, South- ampton Sub'd.	Southampton Drive
3490	Van Buren Street, Southampton Sub'd.	Windsor Drive
3491	Taylor Place Southampton Sub'd.	Bristol Avenue
√ 3492	Madison Avenue, Southampton Sub'd.	Brighton Avenue
√ 3493	Roosevelt Avenue Southampton Sub'd.	Cambridge Avenue
Number Not Assiged as of 9-22-76	Peacock Manor Road Peacock Manor Sub'd	



Mr. Douglas Bond
September 22, 1976
Page Two

The above infowas not included on

The above information was furnished May 24, 1976; however, was not included on the new 1976 Highway Index Maps that will be distributed in the near future.

John B. Norris, Jr., P. E.

nh

cc: Mr. Arnold L. Gardner, SHA

Nancy J. Hitson, Secretary

SEP 24 1976

DISTRICT #5

Fall Ehmay Administration



Mr. Arnold L. Pardner
District Engineer - District 5

Clyde P. Hyatt Bureau of Highway Statistics

Highway Mileage - County

We are forwarding, for your information, approved copies of Form HPS 39's for county roads listed below. These roads will be included in the improvement listings for the calendar year 1976.

Calvert County -	Co	60	Patuxent Aven	ue (Name	change	only)
	Co	120	Williams Stre	et (Name	change	only)
	Co	307	Patuxent Aven	ue (Name	change	only)

In the event you have any questions regarding this transaction please contact this office.

CPH/ELD/sks

Enclosures

The state of the s

The sale of the same of the contract of the same of

STELLINE LED

dimin.

Mr. James M. wright
District Engineer - District #2

Mr. Clyde P. Hyatt Bureau of Highway Statistics

Highway Mileage - County

We are forwarding for your information, approved copies of Form HPS 39 for the county roads listed below. These roads will be included in the improvement listings for the calendar year 1975.

## Cecil County

- Co 373 Kennedy Blvd. (extension)
- Co 467 Rhett Lane (extension)
- Co 470 Erie Court
- Co 471 Ontario Court
- Co 472 East Huron Court
- Co 473 Victoria Court
- Co 474 Lakeside Drive
- Co 475 Charles Street
- Co 476 Avalon Avenue
- Co 477 Hillcrest Court
- Co 478 Thruway Drive
- Co 479 Ballantrae Court
- Co 480 Ballantrae Drive

A STATE OF STREET or the table of the last being the contract burns, there you must be Section of the sectio to be & Printing the District ing something + - -

Co 481 - Kirkcaldy Drive
Co 482 - Sharpless Drive

Co 483 - Black Oak Drive

Co 484 - Barksdale Court

Co 485 - Schuckler Drive

Co 486 - Jackson Avenue

Co 487 - Hammer Drive

Co 488 - Atlantic Court

Co 489 - Kye Cha Circle

Co 490 - Ashley Drive

Co 491 - Funk Road

In the event you have any questions regarding this transaction please contact this office.

CPH/ELD/sks

Enclosures

The state of the state of the state of Marris Inst



Harry R. Hughes Secretary Bernard M. Evans Administrator

August 12, 1976

Re: Highway Mileage - County

For your information, we are enclosing the following data relative to the 1975 Road Improvement Reports for the year ending December 31, 1975.

- 1. Form HPS 60 (Recapitulation of Urban & Rural Mileages)
- 2. Mileage Reports (BHS 4, 4T, 5, 6, 7, 8 and 9)

Should you require additional copies or have any questions or comments pertaining to this submission, please do not hesitate to contact this office.

Very truly yours,

TLC/daw

Thomas L. Cloonan, Chief Bureau of Highway Statistics

TLC:daw

Enclosures

而对 \$1.00 \$P\$ (1.00 \$1.0

Huy Mi- G.



Marvin Mandel Governor Harry R. Hughes Secretary

August 11, 1976

Mr. Edward Davis
Bureau of Highway Statistics
Room 406
1123 N. Eutaw Street
Baltimore, Maryland 21201

Dear Mr. Davis:

Enclosed are Metro series maps 9, 10, 11, 15, 16, 17, 21, 22, 23, 28, 29 which have the BMATS Boundary indicated on them. I hope this will prove satisfactory for your needs.

If you have any questions, please call.

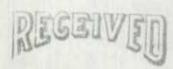
Allen L. Bush

Allen L. Bush

Division of Systems Planning

and Development

AB:mb
Enclosures



AUG 13 1976

BUREAU OF HIGHWAY STATISTICS

## BALTIMORE-WASHINGTON METROPOLITAN AREA MAPS

<b>1</b>	2 C AAR	<b>3</b>	/ <b>4</b>	5	6
F R 7 D E	1 c 8 5	wing 6	10 B A L T   BWC	HARF	12 814
13 1910(1914	14	15	16 Town	17	. 18 c14
19	20	HOWARD DIL	22	23	24 constinct
25 E9	26 NER	27 EII	28,		
	30	31	32 INCE F12	ANNAPOLI 33	
		35 E O	R G 36	37 <sub>G13</sub>	
		39 M11	40 (CM)	41 VERT H13	

THE BALTIMORE-WASHINGTON METROPOLITAN AREA MAPS are published at a scale af 1"=2000 feet, and are available as black and white lithagraphic prints anly. They shaw features such as, highways, streets, (including urban street detail), road names and/ar numbers, educational and carrectional institutions, public service facilities, canservation and recreation areas, and other selected traffic generators and/or prominent landmarks, civil division boundaries, sub-division boundaries, sub-division boundaries, sub-division and local place names, railraads, rivers, drainage, and other natural features. (Na Tapography)

Each map sheet represents an area approximately 10 miles by 13 miles ( $52,000 \times 70,000$  feet) and may be assembled with other sheets of the series to cover larger areas.

Black & White diazo print 
$$1'' = 2000 \text{ ft.} -29'' \times 36''$$

\$0.50 each

When ardering BALTIMORE-WASHINGTON METROPOLITAN AREA MAPS please identify them by:

- 1) Map Name (Metrapalitan Area Map)
- 2) Sheet Number (See index map)

AUG 13 1976
BUREAU OF HIGHWAY
STATISTICS

May 17, 1976 Mr. Ben Sansom Allegany County Planning Commission P. O. Box 1433 Cumberland, Maryland 21502 Re: Highway Mileage - County Dear Mr. Sansom: In accordance with your telephone request of May 14, 1976, enclosed please find an index map of Allegany County. As soon as the 1975 improvements have been received from our Data Processing Center, we will send you a tabulation of all county, municipal and O.P. roads that are credited to Allegany County. In the event you have any questions regarding this submittal, please contact this office. Very truly yours, Thomas L. Cloonan, Chief Bureau of Highway Statistics TLC:CPH:daw Enclosure

CHELLE CONTROL

Mr. Arnold L. Gardner April 26, 1976 District Engineer - District #5 Clyde P. Hyatt Bureau of Highway Statistics Highway Mileage - County We are forwarding, for your information, approved copies of Form HPS 39 for the roads listed below. These roads will be included in the improvement listings for Calendar Year 1976. Charles County Co 510 - Woodridge Dr. Co 511 - Woodridge Ct. Co 512 - Woodberry Dr. Co 513 - Ivy La. Co 514 - Strawberry Dr. Co 515 - Danberry Ct. Co 516 - Garden La. Co 517 - Garden Ct. Co 518 - Crest Cir. CPH:DAB:daw

after the Contract Sister of a product of the cast of the The sale part of the sale of t of application of the property . To the decree the the tild of 

CALVERT COUNTY PLANNING OFFICE

PRINCE FREDERICK, MARYLAND 20678

TELEPHONE 535-1600

February 12, 1976

Mr. Anthony W. Brajevich Regional Planner State Highway Administration 300 West Preston Street Baltimore, Maryland 21203

Dear Mr. Brajevich:

Reference is made to your letter of November 13 and the enclosures furnished therewith, and our meeting in the office of Mr. John Raley on February 5, 1976. The enclosures have been reviewed and comments prepared with reference to the information contained in those enclosures.

Enclosure 1 indicates differences between County roads and the State print-outs with reference to the actual length of roads. Enclosure 2 reflects differences of road names as shown on the State print-outs and as shown in records of this office. Some of the differences are corrections in spelling; some reflect a change of road name as approved by the County Commissioners or the Planning Commission; and some indicate the correct name of a road where more than one name has been associated with that road. Enclosure 3 describes several situations where the roads as shown on the State map do not appear to represent the existing roads and where both mapping and name changes will be appropriate.

The meeting on February 5 was most productive in identifying problem areas and resolving differences. Continued close coordination should preclude difficulties and differences from developing in the future. The assistance of SHA personnel is greatly appreciated.

Sincerely,


L. Bowlby

County Planner

LB:rec

cc: Mr. Raley, SHA
County Engineer
Zoning Inspector

Enclosures




LENGTH OF ROADS

On the following roads there is a difference between the map measurement and the length reported by the State.

4

		County	State	
339	Armory Road	1.02	0.96	3/10/16 - 0.96miles
3259	Bay Parkway	.20	.02	
3278	Aberdeen Drive	.18	. 22	
3182	Eighth Street Ext.	.06	. 39	
317	Fifth Street Ext.	2.02	2.36	
3267	Holland Drive	. 22	.50	
3286	Lookout Trail	. 24	.12	
3162	Second Street Ext.	.01	. 38	
319	Seventh Street	. 34	.72	
3181	Sixth Street Ext.	.15	. 36	
3180	Third Street Exy.	. 20	.53	

NOTE: In assignment of street addresses the County will not use the term "EXTENDED" as part of address, e.g. "SIXTH STREET", not "SIXTH STREET EXT"



#### Names of Roads


#### State

310 Hunting Town Road 321 Pushan Station Road 323 Dalrympie Road 343 Leitch's River Road 354 Hallowing Point Road 359 Lauielle Road 361 Williams Road 362 Hiltop Road 363 Parkers Road 371 Long Beech Road 3101 Golstein Road 3112 Sollars Wharf Road 3124 Edwin Ward Road 3137 County Dump Road 3152 Ditchkoski Road 3157 Hensel Road 3159 Otis Evans Road 3174 Robshaw Manor Road 3177 Pen Kirk Road 3187 Lem Prouts Road 3192 Maplewood Road 3214 Fort Hill Road 3244 Dares Beach Road 3246 Kings Drive 3284 Sunderland Park Road 3286 Lookout Trail Road 3269/3270 Central Drive 311 Steven Reit Road Steven Reit Road 3175 3109 Kylers Road

3129 Sewells Store Road


## County

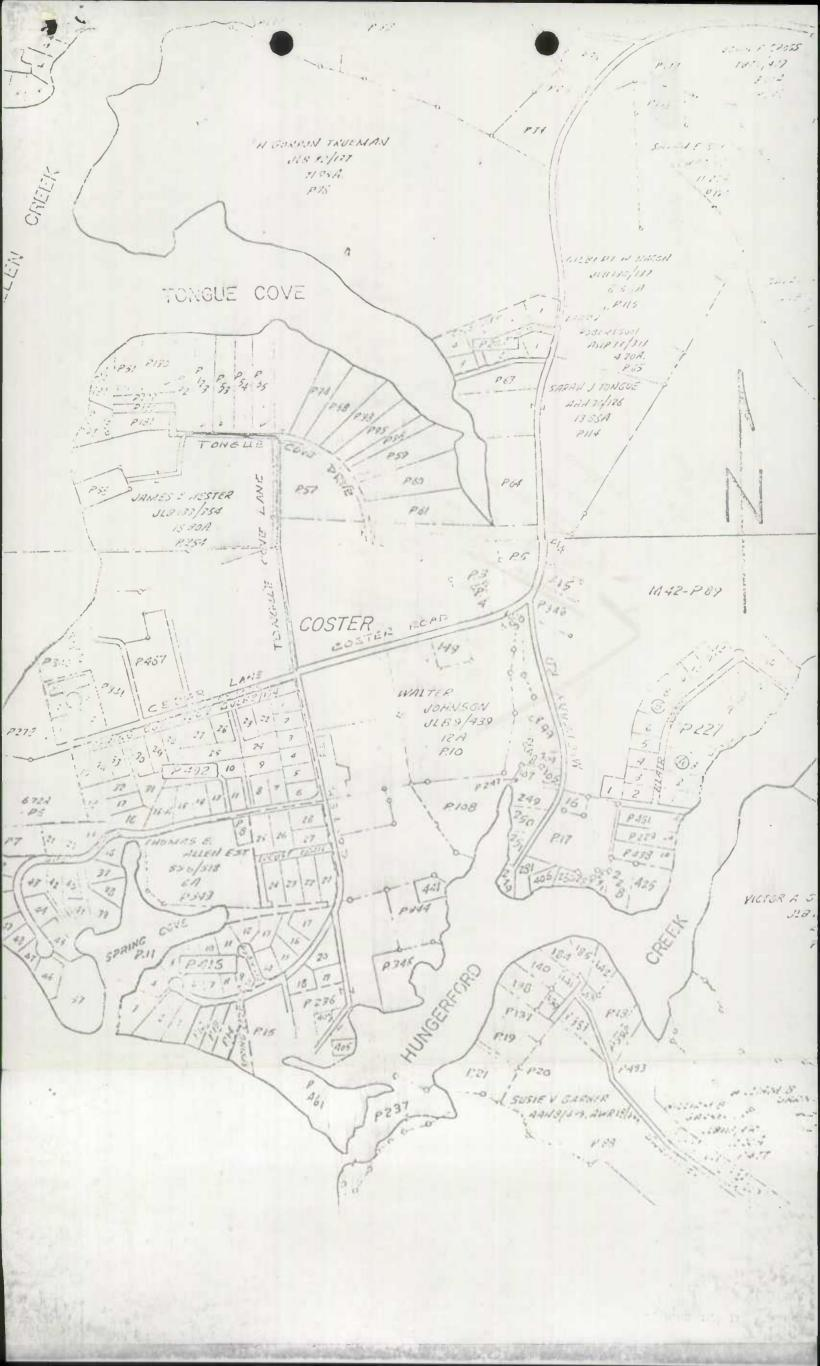
Huntingtown Road Pushaw Station Road Dalrymple Road Leitch's Wharf Road Sixes Road Lavielle Road William's Wharf Road Hilltop Road Parker's Wharf Road Long Beach Road Goldstein Road Soller's Wharf Road Ward Road Stafford Road Old Mill Road Tongue Cove Lane Evans Road Robshire Manor Road Penkert Road Beaver Dam Road Maplewood Drive Planters Wharf Road West Dares Beach Road King Drive Sun Park Road Lookout Trail Central Village Drive Steven Reid Road Steven Reid Drive Sheckells Way School Road



### Name and/or Road Change

- 1. Solomons Area (Sec Attachment 1)
  - 360 Sandy Point Road should be Patuxent Avenue
- 2. 3203 OLD STATE ROAD. An abandoned right-of-way in a marsh area serving no single properties. Action will be initiated by Planning Office for abandonment.
- 3. Broomes Island Area
  - 3176 Sadie Elliott Road and 3260 have been combined as "Oyster House Road"
  - 3147 HEZZIE ELLIOTT ROAD has been changed to "Patuxent Street"
- 4. Coster Area (See Attachment 2)
  - 4522 Coster Road is "Cedar Lane"
  - 4530 Hensel Road and 4186 "Unnamed" is "Tongue Cove Drive"
- 5. Other
  - 3276 Kylers Road is not properly located on map. It should be slightly north opposite upper end of loop shown on east side of Rt. 2/4.







Mr. Arnold L. Gardner April 2, 1976 District Engineer - District #5 Clyde P. Hyatt Bureau of Highway Statistics Road Condition Survey Reports (HPS 39's) Calvert County For your use, we are returning your copies of Forms H.P.S. 39 for the roads mentioned below. Please advise pertinent local authorities of the action indicated by these forms. Co. # 304 - Third St. (North Extension) Co. #305 - Dory Brooks Rd. Co. #306 - Emmanual Court CPH:PEB:daw Enclosures

Way of the appoint to the

February 11, 1976 Colonel Lawrence Bowlby County Planner Calvert County Planning Office Prince Frederick, Maryland 20678 Re: Highway Mileage - County Dear Colonel Bowlby: Enclosed is a list of county roads in alphabetical order of those roads located in Calvert County which can be cross referenced with the file that you now have in your possession. We feel that the meeting held in the State office in Prince Frederick was very productive and assure you that all that was discussed relating to the county road system will be taken care of this year. Should you have any other questions, please contact this office. Very truly yours, Clyde P. Hyatt, Chief Records Statistics Section Bureau of Highway Statistics CPH:mt Enclosure

Column agrand of Column agrand agrand of Column agrand The state of the same of the state of the same and the same as the same of the

Mr. Donald Q. Hall January 21, 1976 Prince Frederick, Md. Clyde P. Hyatt Bureau of Highway Statistics Highway Mileage - County In accordance with your request of January 21, 1976, we are forwarding you a copy of the HPS 20 report for the year ending December 31, 1967. Also attached is a copy of the 1967 Improvement map showing the location of the road in question. If you have any questions regarding the attached report, please contact this office. CPH:DAB:daw Attachments

Surface - Surface - Court The street of the copy of red to surprove and transmission of the land

Country Rds. DEC 16 1975 The Honorable Goodloe E. Byron Congress of the United States House of Representatives Washington, D. C. 20515 Dear Congressman Byron: Re: Frog Hollow Road - Allegany Co., Md. In response to your correspondence of Movember 17, 1975, requesting information regarding improvements to Frog Hollow Road in Allegany County for Mr. William C. Wolfe, of Spring Gap, Maryland, please be advised that we have reviewed this road and have ascertained that the section under discussion is not part of the State or County System of Highways and would therefore, not be eligible for improvements with public funds. We are attaching a copy of correspondence from Hr. A. Gerald Arthur, County Engineer of Allegany County, concerning the status of Frog Hollow Road which is confirmed by our records. Trusting this information meets with your requirements, I remain Very truly yours, ORIGINAL STEVEN BY BERMAND M. Bernard N. Evans State Nighway Administrator BME:mt Attachment bcc: Mr. A. Gerald Arthur Mr. Thomas L. Cloonan Dictated by: Thomas L. Cloonan bcc: Mr. Harry T. Skelly

THE REAL PROPERTY AND ADDRESS OF THE PERSON NAMED IN COLUMN TWO PERSONS AND ADDRESS OF THE PERSON NAMED IN COLUMN TWO PERSONS AND ADDRESS OF THE PERSON NAMED IN COLUMN TWO PERSONS AND ADDRESS OF THE PERSON NAMED IN COLUMN TWO PERSONS AND ADDRESS OF THE PERSON NAMED IN COLUMN TWO PERSONS AND ADDRESS OF THE PERSON NAMED IN COLUMN TWO PERSON NAMED IN COLUMN TRANSPORT NAMED IN COLUMN TWO PERSON NAMED



# Allegany County, Maryland

ALLEGANY COUNTY ENGINEERING DEPARTMENT

December 3, 1975

State of Maryland Department of Transportation P. O. Box 717 Baltimore, Maryland 21203

Attn: Mr. Bernard M. Evans

Gentlemen:

I am replying to your letter of November 24, 1975 requesting information concerning improvements to Frog Hollow Road near Oldtown in Allegany County. As you will recall, your letter was prompted by a request from Congressman Goodloe E. Byron seeking information to answer Mr. Wm. C. Wolfe of Spring Gap, Maryland concerning the aforementioned Frog Hollow Road.

I had not previously been involved in the discussions with Mr. Wolfe. However, I have been able to get the following information which may assist you in your reply to the Congressman. (1) As indicated in your letter, part of Frog Hollow Road, also known as County Road #523, is a part of the Allegany County System and provides Allegany County with some state funds. (2) According to the office tabulation provided by your Administration, 1.98 miles of Frog Hollow Road is in the County System. (3) The section under discussion lies north of and beyond the 1.98 miles in the County System.

I have indicated the above information on a section of the U.S. Quad Sheet showing the 1.98 mile section of the road that is in the County System and the area which Mr. Wolfe alleges to be included in the County Roads System. The exact alignment of the unimproved road does not show on the map. However, it is clear that the controversial section is beyond the 1.98 mile improved section.


My office does not retain files or records of the County Roads Department. These records are kept by that Department at their office on Shades Lane in Cumberland, and are under the direction and supervision of Mr. Harry T. Skelly, County Roads Supervisor. If there is any other information I may provide, please do not hesitate to contact me.

Yours truly,


STATE HWYAGAMMAO

cc: Allegany County Commissioners

5 DEC 75 4: C. Mr. Harry T. Skelly Mr. Paul W. Barnett A. Gerald Arthur, P.E. County Engineer



ALLEGANY COUNTY ENGINEERING DEPARTMENT December 3, 1975 State of Maryland Department of Transportation P. O. Box 717 Baltimore, Maryland 21203 Attn: Mr. Bernard M. Evans Gentlemen: I am replying to your letter of November 24, 1975 requesting information concerning improvements to Frog Hollow Road near Oldtown in Allegany County. As you will recall, your letter was prompted by a request from Congressman Goodlee E. Byron seeking information to answer Mr. Wm. C. Wolfe of Spring Gap, Maryland concenning the aforementioned Frog Hollow Road. I had not previously been involved in the discussions with Mr. Wolfe. However, I have been able to get the following information which may assist you in your reply to the Congressman. (1) As indicated in your letter, part of Frog Hollow Road, also known as County Road \$523, is a part of the Allegany County System and provides Allegany County with some state funds. (2) According to the office tabulation provided by your Administration, 1.98 miles of Frog Hollow Road is in the County System. (3) The section under discussion lies north of and beyond the 1.98 miles in the County System. I have indicated the above information on a section of the U.S. Quad Sheet showing the 1.98 mile section of the road that is in the County System and the area which Mr. Wolfe alleges to be included in the County Roads System. The exact alignment of the unimproved road does not show on the map. However, it is clear that the controversial section is beyond the 1.98 mile improved section. My office does not retain files or records of the County Roads Department. These records are kept by that Department at their office on Shades Lane in Cumberland, and are under the direction and supervision of Mr. Harry T. Skelly, County Roads Supervisor. If there is any other information I may provide, please do not hesitate to contact me. Yours truly. AGA:mao cc: Allegany County Commissioners A. Gerald Arthur, P.E. Hr. Harry T. Skelly County Engineer Mr. Paul W. Barnett





Harry R. Hughes Secretary Bernard M. Evans Administrator

November 24, 1975

Mr. A. Gerald Arthur Director of Public Works Allegany County County Office Building P. O. Box 1439 Cumberland, Maryland 21502

Dear Mr. Arthur:

Under date of November 17, 1975 Congressman Goodloe Byron addressed a letter to this Administration enclosing therewith correspondence from his constituent, Mr. William C. Wolfe, concerning improvements to Frog Hollow Road near Oldtown in Allegany County.

Our records dating as far back as 1964 indicate that Frog Hollow Road is known as County Road 523, which is part of Allegany County's System and receives State funds for same. Since this road is under Allegany County's jurisdiction, I am forwarding a copy of this letter, as well as the enclosures, to you for an appropriate reply.


Very truly yours,

Bernard M. Evans

State Highway Administrator

Enclosures

cc: Congressman Goodloe E. Byron



MEMBERS JOSEPH C. TINLEY EARL R. BELL, CHAIRMAN SUPERINTENDENT COUNTY ROADS OPERATIONS A. CURTIS ANDREW RACHEL COLLISON L. EDGAR BROWN OFFICE OF THE CAROLINE COUNTY ROADS BOARD DENTON, MARYLAND 21629 December 12, 1975 Mr. Thomas L. Cloonan, Chief Bureau of Highway Statistics State Highway Administration of Maryland 12/15/75 300 W. Preston Street Baltimore, Maryland 21203 They are before the may synthes for surface Types on May Advan Bole Divin Dear Sir: In examining the 1975 Map included with the request for the Road Improvement Report (HPS-20) we find several roads which were reported on earlier HPS-20 Forms have not had their legends changed on the newer maps. If these changes have been overlooked we would appreciate it very much if the map legend could be brought up to date. The list of roads in question is as follows: REPORT YEAR ROAD NAME RT. NO. LOCATION TYPE CO 14 1955 Legion Road 114-A,B Md. 404 to Sennett Rd F CO 96 1966 Thawley Rd Md. 404 96-A, B to Reed Rd F 1966 Havercamp Rd 196-A, B Poplar Neck to Choptank Rd 00 196 1971 River Bridge Rd 24-B,C,D Bee Tree Rd to Dela. Line F CO 24 CO 125 1971 Md. 16 Sub-Station Rd 125-A-D to Dela. Line F 1971 Howard Rd Md. 313 CO 184 184-A to 3 Bridge Rd F 1971 CO 187 Tanyard Rd 187-A Md. 331 to Md 578 1972 Jones Cor. Rd 140-C.D Dion Rd to Amer. Cor. Rd CO 140 1972 Dion Rd 153-D.E.F Iron Gate Rd to Jester Rd Co 153 1972 Saulsbury Rd 98-A,B Co 98 Md. 328 to Thawley Rd Thanking you for your cooperation in this matter, I remain Joseph C. Tinley, Stot. Founty Roads Operations Caroline County, Maryland JCT:MMD C.C. File

DEC 15 1975

BUREAU OF HIGHWAY

December 9, 1975 Mr. Arnold L. Gardner District Engineer - District #5 Mr. Clyde P. Hyatt Bureau of Highway Statistics Highway Mileage - County We are forwarding, for your information, approved copies of Form HPS 39 for the roads listed below. These roads will be included in the improvement listings for calendar year 1975. St. Mary's County Co. 579 - Oak Drive Co. 580 - Hickory Drive Co. 581 - Holly Drive Co. 582 - Hancock Drive Co. 583 - Hill Street Co. 584 - Esther Lane Co. 585 - Bates Road mt Enclosures

and the state of t THE STATE OF THE STATE OF CHARLES TOTAL - A BELLA THE TOTAL - newer of the broom printed to see the second printed the second of the 10-10 FEE - 10- 400

December 1, 1975 Mr. Gerald Arthur, P.E. County Engineer Allegany County Engineering Department P. O. Box 1439 Cumberland, Maryland 21502 Dear Mr. Arthur: In reply to your request of November 25, 1975, we are transmitting herewith one copy each of the listings described below for Allegany County. County Roads by road name in alphabetical order. County Roads by road number indicating road length and surface type. Other Public Roads by road name in alphabetical order. Other Public Roads by road number indicating road length and surface type. Your name will be added to our distribution list for future up-dates to these listings. Very truly yours, Thomas L. Cloonan, Chief Bureau of Highway Statistics TLC:mt Enclosures

THE RESERVE OF



# Allegany County, Maryland

ALLEGANY COUNTY ENGINEERING DEPARTMENT

November 25, 1975

State of Maryland
Department of Transportation
P. O. Box 717
Baltimore, Maryland 21202

Attn: Mr. Thomas L. Cloonan

Gentlemen:

I would like to receive a copy of the tabulation of public roads and county roads in Allegany County for use by the Engineering Department and, if possible, be placed on the annual distribution list for updated copies.

Your cooperation in this matter is gratefully appreciated.

Yours truly,

A. Gerald Arthur, P.E.

County Engineer

AGA:mao

Tour coconnation in total matter is granafully apprendicted.

Your coconnation in total matter is granafully apprendicted.

Your scoon at the color of the color

BECEIVE

NOV 28 1975

STATISTICS

Mr. Arnold L. Gardner November 25, 1975 District Engineer - District #5 Clyde P. Hyatt Bureau of Highway Statistics Highway Mileage - County We are forwarding, for your information, approved copies of Form H.P.S. 39's for the county roads listed below. These roads will be included in the improvement listings for calendar year 1975. St. Mary's County Co 173 Morgan Road (Extension) Co 570 Calvert View Road Co 571 Cecil Road Co 572 Patuxent View Road Co 573 Lewis Creek Road Co 574 Hugh Drive Co 575 Joseph Way Co 576 Montiego Road Co 577 Vega Court Co 578 Cougar Court CPH:ELD:daw Enclosures

STATE THE PARTY OF The state of the s DIGITAL SERVICE CONTROL MOST IN COLUMN TO THE WARREN THE TANK IN T to be with a set of the manufactor of the constitution of the cons the long and the sent respective LEGIT BURY THE L REST STREET Then Both and Season, 1

Mr. Peter Vanderisser November 6, 1975 Resident Maint. Engr. - Talbot County Thomas L. Cloonan, Chief Bureau of Highway Statistics Highway Mileage - County As requested, we are attaching a Location Reference File for both State and County maintained highways in Talbot County. You will note the Federal-Aid Highways are designated under column heading "Systems - Federal"; example: County Road #1 for Federal-Aid Secondary and designated by FAS 1308R. All roads designated NONE are considered Off-Systems roads. In event you should have any questions concerning this listing, please do not hesitate to call. TLC:daw Attachments

and the contract of the contra the sale of the sa

Mr. Arnold L. Gardner October 22, 1975 District Engineer - District #5 Clyde P. Hyatt Bureau of Highway Statistics Highway Mileage - County We are forwarding, for your information, approved copies of Form H.P.S. 39's for the county roads listed below. These roads will be included in the improvement listings for the calendar year 1975. Calvert County Co 296 Meadows Lane Co 297 Scott Street Co 298 Ridge Road Co 299 Park Place Co 300 Shore Drive Co 301 Willows Street Co 302 Harbor Drive Co 303 Bayview Blvd. CPH:ELD:daw Enclosures

Anna San Calanton A designation of the state of the state of The second record and second representation of the second second second The man of the latter benefit that Latter and the latter and

Mrs. Jean Wilson October 17, 1975 District #2 - Chestertown Thomas L. Cloonan, Chief Bureau of Highway Statistics Highway Mileage - County As per your telephone request, we are forwarding for your information the County Road numbers assigned for the below listed roads in Cecil County. Co 226 - Jarman Road Co 440 - First Ave. Co 441 - Ches Haven Rd. Co 442 - Arrowhead Drive Co 443 - Campbell Lane Co 444 - Westover Place Co 445 - Jensen Avenue Co 446 - Lee Drive Co 447 - Bywood Avenue TLC:ELD:daw

Across that there are wearn there are the withing an countries of the the County Sent concludes with the County State of Sentence and the County Sentence of Sen AL STREET OF SO ter landen to - Car of the contract of the con THE RESERVE TO STATE OF THE PERSON ASSESSMENT

October 15, 1975 Mr. William Brzozowski, Director Department of Public Works 45 South Main Street Bel Air, Maryland 21014 Re: Highway Mileage - County Dear Mr. Brzozowski: Attached is a duplicate copy of the Harford County Index Maps which we failed to forward with our transmittal of October 15, 1975 requesting your road improvements for the year 1975. Your continued cooperation in forwarding the requested improvements by December 31, 1975 is greatly appreciated. Very truly yours, Thomas L. Cloonan, Chief Bureau of Highway Statistics TLC:daw Enclosures

Sand of the sand of the sand ATTANABLE STATES OF THE STATES the property of the same The state of the s

Hury Mi Co October 8, 1975 Mr. Cyril Burns P. O. Box 27 Midland, Maryland 21542 Dear Cyril: In reference to your correspondence of September 30, 1975 requesting information as to the status of the street leading to St. Joseph's Cemetery in Midland, please be advised that Cemetery Road is currently listed as a municipally maintained street within the corporate limits of Midland. From the City line to road end, it is being carried as "Other Public". If you will recall from your SHA days, an Other Public road is a designation we use to provide for any road or street that is not publicly maintained, but is not restricted to travel. This type of road could be private, quasi-private, etc. for which we do not have any information and for which we do not credit the county or the municipality for the mileage. To simply state, this road could be considered private from the corporate limits to the cemetery and you could probably do anything you wish if the road does not serve any other property and if no one objects to the posting as a private road. You may, however, wish to check with an attorney as to the deed which calls for a road not less than 30 feet in width through the land which was not conveyed in the original deed. This may be a legal question that would require the road to be opened to the property line of the cemetery if the additional two (2) acres of land maintained by Margaret Firle was not land conveyed and/ or sold to the Church. If you wish to close this road to public travel from the City line on, I would suggest that you post a notice on the road for a certain length of time and if no one objects, do what you want to do with the road. Sorry I could not be of more assistance beyond ascertaining as to the current status of the road in question, but this is a little beyond our expertise.

ATE CONTENTS THE PERSON NAMED IN "MARTINE. Parish and their tollers and the parish that the training the road to the transfer of the second variety of the second variety of the second of Essentially had you entroled a tree to him nelligion had be been The party of the second of the

Mr. Cyril Burns October 8, 1975 Page 2 In event you should run into any future trouble with this problem and would wish specific information as to the section maintained by the City, please do not hesitate to let me know. Please give my regards to your lovely wife. Sincerely, Thomas L. Cloonan, Chief Bureau of Highway Statistics TLC:daw Enclosures

ETPI (Title of the sto) tweeter on the state of the son lessent and the manual by

September 30, 1975 Mr. Thomas Cloonan Chief, Bureau Highway Statistics 301 West Preston Street Baltimore, Maryland 21202 Dear Tom: As usual I need your expert assistance on a road problem outside the corporate limits of Midland. Tom, enclosed you will find deed and rough sketch of road section in question. Please ascertain at your convenience how the state carries this road in their system: Other Public or Whatever Our problem (Parishioners of St. Joseph's) being that we are experiencing quite a lot of vandalism to our cemetery and what course of action would be permissable to attempt to enforce. Hoping you can shed some light on one of the following: Can we --Install gate and close to public? Post "No Trespassing" signs along road? (Would a Maryland Code prohibit this action). Tom, thank you very much for any help you can provide us in this matter. It will be greatly appreciated. Best regards to all. Sincerely, Zunl P.S. PLEASE RETURN DEED Cyril Burns P. O. Box #27 Midland, Maryland 21542 Enclosure

OCT 3

BUREAU COMINGHWAY

STATISTICS

September 17, 1975 Mr. Marshall Allnutt Division of Traffic Engineering Montgomery County Dept. of Transportation 6110 Executive Boulevard Rockville, Maryland 20850 Dear Mr. Alnutt: As per your request, we are attaching three (3) sets of the Montgomery County Highway Index Maps with roads correct to January 1, 1975. In event you should desire additional copies, please do not hesitate to contact us. Very truly yours, Thomas L. Cloonan, Chief Bureau of Highway Statistics TLC:daw Enclosures

THE PLAN STATEMENT

September 11, 1975 Mr. James M. Wright District Engineer - District #2 Mr. Clyde P. Hyatt Bureau of Highway Statistics Highway Mileage - County We are forwarding for your information, approved copies of Form H.P.S. 39 for the county roads listed below. These roads will be included in the improvement listings for the calendar year 1974. Talbot County Co. 294 - Bantry Road Co. 295 - Hawkins Woods mt Enclosures

SECTION 1711

Mr. Arnold L. Gardner District Engineer - District 5

September 9, 1975

Clyde P. Hyatt Bureau of Highway Statistics

Highway Mileage - County

We are forwarding, for your information, approved copies of Form H.P.S. 39's for the county roads listed below. These roads will be included in the improvement listings for the calendar year 1975.

Calvert County -

Co 11 Stephen Reid Road

Co 71 Long Beach Drive

Co 258 Valley Drive

Co 289 Palisades Drive

Co 290 Linda Court

Co 291 Valley Lane

Co 292 Sunderland Court

Co 293 Highland Lane

Co 294 Beach Drive

Co 295 Warner Drive

Charles County -

Co 499 Tip Hill Drive

Co 500 Tip Hill Court

Co 501 Little Brook Drive

Co 502 Silver Oak Drive

Co 503 Well Spring Drive

Co 504 Mattawoman Drive

Co 505 Westwood Drive

Co 506 Spalding Drive

Co 507 Vermillion Court

St. Mary's County -

Co 449 Filmore Drive

Co 554 Adams Court

Co 555 Brown Terrace

Co 556 Church Drive

Co 557 Gough Terrace

Co 558 Boatner Drive

Co 559 Callahan Drive

Co 560 Macon Court

Co 561 Duke Street

Co 562 Gershwin Road

Co 563 Bach Drive

TOUR DESTRUCTION OF THE PARTY O The chart plant of the party of the party of the country of the chart Mr. Arnold L. Gardner
September 9, 1975
Page 2

St. Mary's County (cont'd) 
It would be appreciated if, in mitted for each new road.

Co 564 Garrison Drive

Co 565 Corondo Drive

Co 566 Baja Lane

Co 567 Mojaw Drive

Co 568 White Drive

Co 569 Hunter Court

It would be appreciated if, in the future, a separate H. P.S. 39 be submitted for each new road.

CPH:DAB:daw

Enclosures

Throughous Destroys Co BUST AT TOTAL TOTAL THE ALL ENGINE WHEN AND Facility St.

September 8, 1975 Mr. Richard L. Mix, Engineer Road Design Division Department of Public Works 1 Harry S. Truman Parkway Annapolis, Maryland 21401 Re: Highway Mileage - County Dear Mr. Mix: In response to your request of September 2, 1975, we are forwarding herewith two (2) copies of the following listings and forms: 1. Anne Arundel County Road Mileages (with Surface Type) 2. Listing of Anne Arundel County Roads by Road Names 3. Listing of Anne Arundel County Roads by Road Numbers 4. Form H.P.S. 60. 5. Mileage Reports (B.H.S. 4, 4T, 5, 6, 7, 8 & 9) If we can be of any further assistance please contact this office. Very truly yours, Thomas L. Cloonan, Chief Bureau of Highway Statistics TLC:PEB:daw Enclosures

The same of the sa COLUMN TO THE REAL PROPERTY OF THE PARTY OF

Rayerestad 2 Copies of listings from M. Shapka 9/4/75 PM. Received 9/8/15
Sent 9/8/15
Forwarded to Parola office
To be preked up by
NA. Co. P.O. Box 717 Baltimore, Maryland 21203 Dear Mr. Cloonan:



DEPARTMENT OF PUBLIC WORKS 1 HARRY S. TRUMAN PARKWAY ANNAPOLIS, MARYLAND 21401

September 2, 1975

Mr. Thomas L. Cloonan, Chief Bureau of Highway Statistics Maryland State Highway Administration

Re: Highway Mileage County

We have received the data relative to the 1974 Road Improvement Reports for the year ending December 31, 1974 transmitted on August 25, 1975. We are hereby requesting two (2) additional copies of this information be forwarded to this Office. This information includes the following:

- 1. County Road Mileage (with surface types)
- 2. List of County Roads by Road Names 3. List of County Roads by Road Numbers
- 4. Form HPS 60 (recapitulation of Urban & Rural Mileages)

5. Mileage Reports (BHS 4, 4T, 5, 6, 7, 8 & 9)

Your cooperation in this matter will be greatly appreciated.

Very truly yours,

DEPARTMENT OF PUBLIC WORKS

Richard L. Mix, Engineer Roads Design Division

RLM:mg

cc: Charles T. Mewshaw Charles W. Frank







## DEPARTMENT OF PUBLIC WORKS 1 HARRY S. TRUMAN PARKWAY ANNAPOLIS, MARYLAND 21401

224-1792

August 18, 1975

Co fras Rd.
Brondon Shoras Rd.

Mr. Clyde P. Hyatt, Chief Records Statistics Section Bureau of Highway Statistics State Highway Administration P.O. Box 717 Baltimore, MD 21203

Re: Railroad - Highway Grade Crossing, Brandon Shores Road

Dear Mr. Hyatt:

In reply to your letter of July 25, 1975 to Mr. George F. Neimeyer, Director of Public Works of Anne Arundel County, concerning Brandon Shores Road, where a B & O Railroad Crossing exists, please be advised that this road, as indicated in your letter, has been barricaded by the adjacent property owner in this area to prevent the further dumping of trash adjacent to the existing roadway by the general public.

Insofar as Anne Arundel County is concerned, we have not maintained this road for several years and as such no longer consider it as a County right of way. The appropriate deletion will be made in our annual inventory report to the State Highway Administration of roads at the end of this year.

If you have any further questions in this matter, please do not hesitate to contact me.

Very truly yours,


DEPARTMENT OF PUBLIC WORKS

Charles W. Fine

Charles W. Frank, Chief Right of Way Division

CWF/mlh

CC: George F. Neimeyer Charles Mewshaw



## August 4, 1975

TOI

Charles Frank, Chief, Right of Way Division Charles Mewshaw, Chief, Bureau of Road Operations

FROM:

George F. Neimeyer, Director, Department of Public Works

SUBJECT: Railroad-Highway Grade Crossing

Reference is made to the attached letter dated July 25, 1975 relative to County road \$422 (Brandon Shores Road).

As noted in the attached letter the State Highway Administration while developing a study on railroad-highway grade crossings noted that Brandon Shores Road had been barricaded at the intersection of Maryland Route 173 denying access to the public. Apparently, this roadway is included on our milegge listing. Both the Bureau of Road Operations and the Right of Way Division should review this matter to determine if in fact the roadway is a County roadway, and additionally, if in fact it is appropriate for barricade.

After you have completed your reviews, please advise Mr. Hyatt of the position of the County with regard to the roadway.

Your usual prompt attention to this matter will be greatly appreciated.


George F. Geimeyer Director
Department of Public Works

GFN/adb Attachment cc: -Clyde P. Hyatt

AUG 7 1975

BUNEAU OF HIGHWAY

STATISTICS





Harry R. Hughes Secretary Bernard M. Evans Administrator

GREENBELT

PLEASE REPLY TO: OFFICE OF DISTRICT ENGINEER 9300 KENILWORTH AVENUE GREENBELT, MARYLAND 20770

August 1, 1975

## MEMORANDUM

TO:

Mr. Robert J. Hajzyk

Director, Office Planning and

Preliminary Engineering

FROM:

M. S. Caltrider District Engineer

Subject: Maryland Route 704

Palmer Highway

I refer to the subject Property Abandonment procedures, the information relative to which was forwarded to this office for review.

Please be advised that our review of the attached plat and other documents indicates that the properties to be abandoned are not in conflict with but are adjacent to the State maintained highway right-of-way for Maryland Route 704. As such, all permanent easements should be retained but there is no need to retain any interest in the property as far as real ownership.

If you have need for further discussion, please advise.

Original signed by M. S. Caltrider

M. S. Caltrider

MSC: ja Enclosures cc: Mr. Bernard Evans Mr. Tom Cloonan

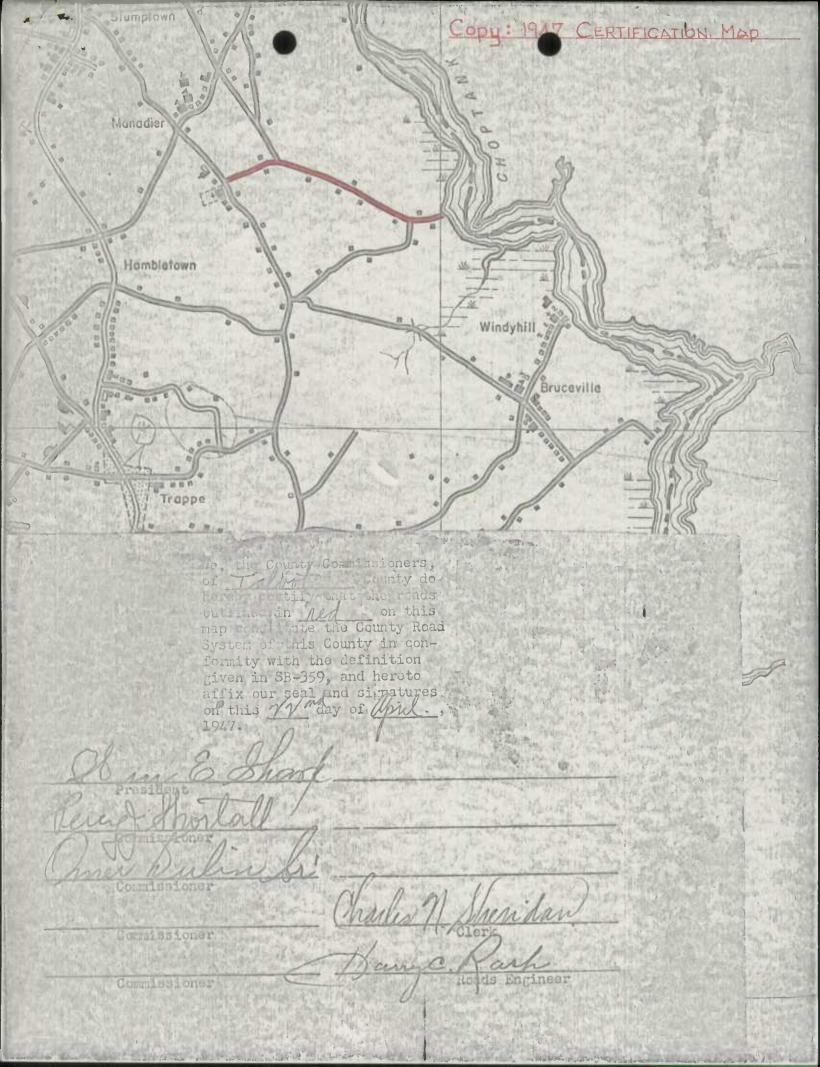
REGENVEN


AUG 6 1975

BUREAU OF HIGHWAY STATISTICS

Mr. Peter Vanderisser July 8, 1975 Resident Maintenance Engineer Talbot County, Maryland Mr. Clyde P. Hyatt Bureau of Highway Statistics Highway Mileage - County Reference is made to our telephone conversation of Monday, July 7, 1975 pertaining to the maintenance jurisdiction of County Road 107 (Lloyd Landing Road). For your information, we are enclosing a map segment of the original certified map of Talbot County indicating those roads maintained by the County and signed by the President and Commissioners on April 22, 1947. The road in question appeared on this map and was in the original inventory of 1947 and is still credited to Talbot County for the distribution of motor vehicle revenue. On December 31, 1954 we received a road improvement report and a map segment (copy attached) from Mr. Harry Rash, Resident Maintenance Engineer, indicating an improvement to this road from Landing Neck Road toward Lloyd Landing Road, a distance of 2 miles. The road was improved from its soil surface type to a stabilized surfacing. These are the only records that are available through this office, and if you should have any questions regarding this submission, please contact me. mt Enclosures

wall out me thought and letter that he will not be the first out the fir





8. R.C. DISTRICT NO. 2 COUNTY TALBOT ROLD IMPROVEMENT REPORTS. N. LEVIS, JE.

CITY OR TOWN EASTON

(Ravised. 1-15-42)

Distor CALENDAR YEAR ENDING 1954

257	ROAD	LOCATION	l nee	IG-	CHANGES MADE IN					MILEAGE				
	- NO		NaTI ON M	ONS	From	1 16	WIDTH From To	SYST	EM I To	Built	Addi-	Aban-		
S MAR	(1)	(2)		3) (4)	(5)	(6)	(7) (8)	(9)	(10)	(11)	tions	(13)	REMAR (14	
(154		Continuation of re			D-	F	24 13	Sa	Co	1	. 2)	1,37	Suntace	the second second second
	105	Fronth Talahman 1	road Pa-		7)-	F.	30:18	- 1	20	0.66			sunt nece	122124
		187.33 to Lunty w		54 0.30	7	E	3018	Co	60	0.66			11	1/
		BT. 339 to end of			7-	F-	12418	Co	Co	1.25				
(3)	Y .	87,329 to Schilleria			7-	F-	13012	Co	Co				J1	The controlling with a superior of the control of t
6		87,332 8, /mpa- 80			7-	F-	30 18	Co	100		- Pa@uro 0 our		//	обото законовительных за отволена Ре
691		187.33 to and i no		Manage allowed and a common and a common of the common of	7)-	F	34118	(5	C	0,95	,,,,,,,,,,,,,,,,,,,,,,,,,,,,,,,,,,,,,,		**************************************	1/
994		RT133 70 17-33 ( Cire			3	F	1301/8	(	0				NEW	
00		Post Macra to vanis		54 - 20	7)	F-	30118	d	C	73-0.3	0/73-	6.90	11	11
- (00	F. D 3	904an & Do-R 74 K-		54 1,20	2	F	301/8	C	0				//	A.J.
(110	ED3	Inland Carp For P	South - 11.	54 1-20	10-	F.	301/8	C	C				1/	24
(10)	ED 3	Fandeig Der Par		nor-reside t done com a corresion on page t and page t and page t				ζ,	(				***************************************	***************************************
		The state of the s		54 3.30	D	F	3 . 12	C	C	200			**	/}
(114-	LED 3	yem toni 1 7 - Ta						**************************************			**************************************			
		tor of Bury	+ 13.	54 1.30	D	<i>J=-</i>	30 18	C	C		P 14.17.0701901770.		, ,	//
191	JEDL	R150 to 82-50 (2		59 0.50	D-	i E-	3 3 3 6	C	C					,
93	FOUL	and the and the	4h 1/5-	54 = 50	1 43:	F	3215	C	5	5.40			//	· · · · · · · · · · · · · · · · · · ·
	E. C.	COUNTY TOTALS	44 -4n	0.70	1	F	- D A-							
	1				i	<u></u>			/	10				
Y	, FOR USE	OF TRAFFIC DIVISION ONLY						J.L		1	/	DS T	15/10	1/13/

O. M. El Line

SUEMITTED BY

OFFICIAL TITLE

REVIEWED FOR DISTRICT ENGINEER BY


OFFICIAL TITLE

REVIEWED FOR COUNTY ROADS ENGR. BY


DATE

OFFICIAL TITLE

Sheet 1 of 2 sheets







STATE HIGHWAY ADMINISTRATION

GREENBELT

TO:

Mr. Thomas L. Cloonan, Chief Bureau of Highway Statistics

FROM:

M. S. Caltrider

District Engineer

7 July 75

SUBJECT:

Street Index

Prince George's County

Attached for your information and use is a copy of a recent Maryland-National Capital Park and Planning Commission Change List for the subject index.

MSC/eba

M. S. Caltrider

Attachment

By:

David I. Curtin Assistant District Engineer

Maintenance

.1111 9 1975

SUFFEAU OF HIGHWAY STATISTICE

### GREENBELT

_	-		

Mr. Thomas L. Cloonan, Chief Bureau of Highway Statistics

FROM:

M. S. Caltrider

District Engineer

7 July 75

SUBJECT:

Street Index

Prince George's County

Attached for your information and use is a copy of a recent Maryland-National Capital Park and Planning Commission Change List for the subject index.

MSC/eba

M. S. Caltrider

Attachment

By:

David I. Curtin Assistant District Engineer Maintenance

and its variously at easier to bet

THE MARYLAND-NATIONAL CAPITAL PARK AND PLANNING COMMISSION
6600 Kenilworth Avenue • Riverdale, Maryland 20840

(301) 277-2200
Extension 263

July 3, 1975

CHANGE LIST #7-75 (Preceding Change List #6-75, dated June 6, 1975)

DART T CORRECTION TO PRIOR CHANCE LISTS STREET LAP AND INDEX

I	PART I - CORRECTION TO PRIOR CHANGE LISTS, STREET LAP AND INDEX
	a. PRIOR CHANGE LISTS Deceived by D. I. CURTIN
LIST # PAGE	/ 13/3
12-74 8	COO D C.
5-75 2	An reads from 1400 to 1212 OWENS ROAD for Dr John A Armer should have read from 1400 to 1200 OWENS ROAD. (Owner's own request).
6-75 1	In part Ic regarding changes to GINGRICH DRIVE is hereby deleted and the following substituted therefor: Page 31 GINGRICH DRIVE - Change 2400 to 200 block, Tract 13.01 to Tract 13.02; Grid 17S-E2 to Grid 19S-W1 and Area Designation from Piscataway to Farmington Springs.
6-75 8	So much as reads pt. Lots 687 Block 8, Tolson Heights for Benjamin Johnson being changed from 6532½. C Street to 5920 CROWN STREET should have read Lot 5 and Pt. 6 and so much as reads pt. Lot 7, Block 8, Tolson Heights being changed from 6532 C Street to 5918 CROWN STREET should have read Pt. Lot 6 and Lot 7. (Administrative error)
6=75 8	So much as reads Lots 49-52, Block O, Seat Pleasant Heights for Joseph E Anderson being changed from 7004 D Street to 6120 DRYLOG STREET should have read Lots 49&50 from 7004 to 6122. (Administrative error)
	b. STREET MAP

AS SHOWN ON MAP BLACK CIRCLE WHICH DESIGNATES ELEM. SCHOOL	GRID 2N-E6	Delete circle - No longer an elementary school. Now occupied by the Central Area Administrative Office of the Prince George's County Public School. (Located south of L Street, between 69th Ave & Hill Rd).
UNNAMED	19S-W1	That unnamed road shown running west off Farmington Creet Rd is correct location of Gingrich Drive.

### o. INDEX


	CORRECTAI											
5	BALL ORAL	DRIVE	EAST	- Ch	ange :	100 1	block	to	read	1-100	blocks.	
21	DEMAREST	STREET	- Ch	ange	7800	blo	ck to	710	0 blo	ock.		

### PART II - STREET NAME CHANGES

OATES STREET OATES PLACE (5400)

LOCATION/DESCRIPTION

That portion ONLY running east from intersection of 59th Ave to Oaten Street to 61st Place, Englewood subdivision, Seat Pleasant, Md. 20027 is changed, effective July 26, 1975. No premise address numbers along this street. Grid 2N-E5, PG Co Street Map; CT 31.00; ED 18.



(PART II - STREET NAME CHANGES, Continued)

The below listed streets are in the Highland Park subdivision, Landover, Md. 20786 and will be changed to the names indicated effective July 26, 1975. Grid 2N-E6, PG Co Street Map. (See section V, this Change List for appropriate Census Tracts and all other related information).

CURRENT NAME	NEW NALE	LOCATION/DESCRIPTION
L STREET	LOWLAND STREET	Running west by southwest from Hill Road to terminus approximately 150 feet west of 69th Avenue
M STREET	HIGHLAND PARK DRIVE	Running east by northeast from 69th Avenue to terminus approximately 350 feet east of 71st Place.
N STREET	SOUTHLAND DRIVE	Running east by northeast and parallel with southbound lane of George Na Palmer Highway (Md. Rte 704) from approximately 200 feet east of Carrington Avenue to terminus approximately 275 feet east of 70th Avenue. (Would have intersected 70th Place which was dedicated but never improved).
69TH AVENUE	ELI PLACE	Running north from N Street to terminus. "
69TH AVEIUE	ELSA AVENUE	Running south from Geo N Palmer Hwy to terminus approximately 450 feet south of L Street:
69TH-PLACE	FATIMA PLACE	Running north from N Street To terminus.
69TH PLACE	FIJI PLACEAUE	Running south from Geo N Palmer Hwy to L Street
70TH AVENUE	GABES PLACE	Running north from N Street to terminus.
70TH AVENUE	GONDAR AVENUE	Running south from Geo N Palmer Hwy to approximately 450 feet south of L Street
70TH PLACE (Paper street	HILL ROAD t) (1300)	Dedicated but unimproved right-of-way running north from N Street to terminut.
71ST AVENUE	INDO PLACE	Running north to terminus approximately 300 feet north of M Street and running 300 feet south of M Street.
71ST PLACE	JAVA PLACE	Running north to terminus approximately 175 feet north of M Street and running 200 feet south of M Street.
		(12)

PART III - NEW STREETS AND/OR EXTENSION OF EXISTING

NEW STREETS
None.

b. EXTENSION OF EXISTING None.

### PART IV - ADDRESS NULBER CHANGES


The following address numbers on BEAVER DAM ROAD, Acreages on Tax Map 19, Beltsville, Md. 20705, are changed effective July 16, 1975. Grid 13N-E6, PG Co Street Map; CT 74.01; ED 1; Zoned RR.

PAR/L-F# FROM TO NAME

59/2556-621 6540 6601 \*\*Archall T Gould 67/3496-765 10444 6511 H A Ludwig

PO Box 349 DUCKETTOWN RD for Silas Barton is changed to 11901 Duckettown Rd, effective June 13, 1975. Parcel 113, Tax Map 28; L-4395, F-363, Bowie, Maryland 20715. Grid 11N-E10, PG Co Street Map; CT 4.05; ED 14; Zoned RR.

(3)



PART IV - ADDRESS NUMBER CHANGES, continued

8411 LINDENDALE DRIVE for Steven Managas was changed to 8413 LINDENDALE DRIVE, effective June 30, 1975. Lots 14&15, Block 8, Oak Crest subdivision, Laurel, Ad. 20810. Grid 18N-E8, PG Co Street Map; CT 2.01; ED 10; Zoned RR.

June 24, 1975. Lot 11, Marchegiani subdivision, Accokeek, Md. 20607. Grid 218-E1, PG Co Street Map; CT 13.01; ED 5; Zoned RR.

### PART V - STREET HAME AND/OR ADDRESS NUMBER CHANGES

7002 D STREET was changed to 6120 DRYLOG STREET for occupant. Lots 51&52, Block O, Seat Pleasant Heights subdivision, Seat Pleasant, ad. 20027, effective June 21, 1975. (Omitted from Page 8, Change List #6-75, dated June 6, 1975). Grid 1N-E6, PG Co Street Map; CT 29.01; ED 18; Zoned R-55.

6501 L STREET for the Central Area Administrative Office of the Prince George's County Public Schools, is changed to 6501 LOWLAND DRIVE, effective July 26, 1975. Parcel 262, Tax Map 66; L-3448, F-70, Landover, ad. 20786. Grid 2N-E6, PG Co Street Map; CT 30.00; ED 18; Zoned RR.

920 GLAIZEWOOD AVENUE for Alan Henney was changed to 911 LARCH AVENUE, effective June 4, 1975. (Residence numbered off wrong street). Lot 12, Block 114, Glaizewood Manor subdivision, Takoma Park, Md. 20012. Grid 9N-El, PG Co Street Pap; CT 53.00; ED 17 Zoned R-55.

The following address numbers on 69TH AVENUE, Highland Park subdivision, Landover, Md. 20786, are changed to the address numbers indicated on ELSA AVENUE, effective July 26, 1975. Grid 2n-E6, PG Co Street Map; CT 30.00; ED 18; Zoned RR.


 LOT/BLOCK
 FROM
 TO
 NAME
 LOT/BLOCK
 FROM
 TO
 NAME

 1
 19
 1030
 1010
 Hary
 T Map
 3
 19
 1026
 1006
 Floyd Bowles

1019 70th AVENUE for Clifton Jackson is changed to same address number on GONDAR AVENUE, effective July 26, 1975. Lot 6, Block 18, Highland Park subdivision, Landover, Md. 20786. Grid 2N-E6, PG Co Street Hap; CT 30.00; ED 18; Zoned RR.

The following address numbers on the streets shown in the Highland Park subdivision, Landover, Md. 20786, are changed to the address numbers on the streets indicated effective July 26, 1975. Grid 2N-E6, PG Co Street Map; CT 35.02; ED 13; Zoned RR except symbol @ = I-1 and c.= C-1.

LOT/BL 33-35	13	FROF: 7005	TO 6605	M STREET TO F	LOT/BL 9&10	17	FROM 7102	TO 6705	MARIE Leon E Nichols
7-9	16	7103	6706	Allan C Clark	11-13	17	7100	6707	Jurle L Butler
				N STREET TO	SOUTHLA	ND D	RIVE		
Wpt1-4	10	7002	6422	Bernella Watking	'Ept1-4	70	6910	6406	Richard E Butler
Ept1-4	10	7006	6424	Occupant	140-42	7	6906	6400	Occupant
Wpt1-4	70	6908	6404	Walter N Swann	1				
				69TH AVENU	T. E. OT SI	PLA	CF		•
24-26	7	1317	1315	James B Bonds	1 5-8	10	1306	1304	Utilda F Tarilan
27428	7								William E Taylor
		1315	1313	Eliza Brown	9610	10	1308	1306	Occupant
298,30	7	1313	1311	Occupant	15&16	10	1312	-	Maggie Brown
31&32	7	1311	1309	Spencer R Taylor	176.18	10	1314	-	Occupant
33&34	7	1309	1307	Raymond J Hart	119620	10	1316	-	Occupant
37-39	7	1307	1303	Occupant	121-23	10	1320	1318	James Kennedy
1-4	10	1304	1300	Jack Smith	1				



PART V - STREET NAME AND/OR ADDRESS NUMBER CHANGES - (Highland Park subdivision, cont'd)

							1.3					
T Om / na	1001	200.	<b>m</b> 0	69TH AVENU	the same of the sa							
LOT/B		FROM	CONTRACTOR OF THE PARTY OF THE	NAME	LOT/BI		-	TO	NALE			
14-16	_	1209	-	Occupant	66.7	11	1202	-	Occupant			
22&23	8	1201	-	Occupant	8-10	11	1200	-	Hyrtle H Chapman			
19-21	9	1113	-	James Hawkins	111812	11	1116	-	Andrew Ingram			
24&25	9	1109	-	W F Pettiford Sr	113&14	11	1114	-	Daniel F Savoy			
26&27	9	1107	•	Jessie T Hasking	115-17	11	1112	-	Arthur J West			
30&31	9	1103	-	Occupant	118&19	11	1108		Joseph Harley			
32&33	9	1101	-	Lawrence Harley	120821	11	1104	1106	Occupant			
1&pt2	11	1208	-	Occupant	122-24	11	1102	1104	Roy L Jones			
Pt2&3	11	1206	-	Rual Brown	125-27	11	1100		James W Oliver			
4&5	11	1204	-	Otho C Curry	1							
69TH PLACE TO FATIMA PLACE												
17-20	4	1301	_	Occupant	168:17			101/				
9-11		1308	_	Occupant	1001/	/	1312	1314	Occupant			
,		1300										
				69TH PLAC		II AV	ENUE					
15-17		1201	-	Juanita Davis	1 485	8	1208	-	Occupant			
19-21	5	1205	-	Occupant	* 6-8	8	1206	40	Occupant			
22&23	5	1207	-	Harry Clark	9&10	8	1202	-	Rev Earl W Britt			
24-26	5	1209	-	Howard S Jackson	116:12	8	1200	•	Louise R Wilkerson			
19&20	6	1103	-	Edward Grant	1 18.2	9	1114	-	Dorsey Stewart			
21&22	6	1105	-	Georgia Hunt	1 3-5	9	1112	-	Esther R Brown			
23&24	6	1107	-	Dora 1 Stewart	1 6&7	9	1110	-	Effie B Holmes			
25&26	6	1109	000	Sterline Caldwell	1 88.9	9	1108	-	Clement Martin			
27&28	6	1111	-	George L Terrell	106.11	9	1106	-	David D Britt			
31&32	6	1115	-	Occupant	114-16	9	1102	•	Occupant			
1-3	8	1210	•	Walter K Taylor	1							
				70TH AVENU	E TO CAR	ES P	TACE					
1-4	4	1312		Samuel S Walker	114-16	-	1300	000	Helen L Queen			
				The state of the s	14-10	-4	1300		neten L Queen			
				70TH AVENU	E TO GCN	DAR	AVENUE					
19-21	2	1201	-	Herbert Stevenson	13&14	5	1200	-	Adam D Massey			
17-19	3	1115	-	Pentacostal Church	1 1-4	6	1114	-	Curtis M Britt			
226.23	3	1111	••	Occupant	9&10	6	1108	-	Betty & N. Hockino			
24&25	3	1109	-	Occupant	13614	6	1104	-	Roger Coley			
26&27		1107	-	Lawrence Toliver	15&16	6	1100	-	Betty R Ford			
11&12	5	1202	-	Occupant	1							
				71ST AVEN	JE TO IN	DO P	LACE					
23-26				Wilson Jefferson	1-3	14	1113		June & Savoy			
31-34	12	1210	1206	Hugh F Queen	1 485	14	1111	•	Lawrence E Harley			
20&21	13	1100	•	Construction Co.	1 88.9	14	1107	-	Bobby G Henry			
25&26	13	1104	-	Israel Thompson	10611	14	1105	-	Garland H Palmer			
27&28	13	1108	1106	Agron A Farmer	12&13	14	1103	-	Leon N Jones			
29&30	13	1110	1108	Clyde Tinch	1 1-4	15	1203	1201	Joseph D Butler			
31&32	13	1112	1110	Wm C. Rollings	1 6-8	15	1205		Goldie E Scott			
				71ST PLACE	TO TO							
18-20	14	1102	_	Eugene S Clark	1-3		- Contractor		Page 7 0 61			
123	16	1205	_	Occupant	4&5	17	1101 1103	-	Eugene S Clark			
				- soupart	403		-		Dorothy A Randall			
						From	nk Your	200				
				77	RT. 4	LIGI	and Loui	8				

House Numbers & Street Names Section

DISTRIBUTION

(See bottom of Page 4, Change List #5-75, May 16, 1975).

BEGEIVE

.1111 9 1975

BUREAU OF HIGHWAY STATISTICS STATE HIGHWAY ADMINISTRATION

### GREENBELT

TO:

Mr. Thomas L. Cloonan, Chief

Bureau of Highway Statistics

FROM:

M. S. Caltrider

District Engineer

11 JUNE 75

SUBJECT: Street Index

Prince George's County

Attached for your information and use is a copy of a recent Maryland-National Capital Park and Planning Commission Change List for the subject index.

MSC/eba

Attachment

M. S. Caltrider

al religion of the

JUN 16 1975

BANGAU OF HIGHWAY STATISTICS

GREENBELT TO: Mr. Thomas L. Cloonan, Chief Bureau of Highway Statistics FROM: M. S. Caltrider District Engineer 11 JUNE 75 SUBJECT: Street Index Prince George's County Attached for your information and use is a copy of a recent Maryland-National Capital Park and Planning Commission Change List for the subject index. Original signed by M. S. Caltrider MSC/eba M. S. Caltrider Attachment

There is a second of the secon the bometa featable M. So Calterian

JUN 16 1975 ELAREAD OF BIGHWAY BYATISTICS THE

## MARYLAND-NATIONAL CAPITAL PARK AND PLANNING COMMISSION

6600 Kenilworth Avenue • Riverdale, Maryland 20840

(301) 277-2200

Extension 263

June 6, 1975

CHANGE LIST #6-75 (Preceding Change List #5-75, dated May 16, 1975)

# PART I - CORRECTION TO PRIOR CHANGE LISTS, STREET LAP AND INDEX

PRIOR CHANGE LISTS

None

JUN 10 1975 STREET LAP None

INDEX

Received by D. I. CURTING

DISTRICT #3 STATE HIGHWAY **ADMINISTRATION** 

PAGE CORRECTED TO

GIMGRICH ORIVE - Change 2400 block to 13300 block and Grid from 17S-E2 to

Q STREET - Delete - abandoned by Equity #C-3405.

66 RIVERHILL ROAD - Change 7400-7600 blocks to 7300-7600 blocks. 69

### PART II - STREET NAME CHANGES

CURRENT NAME LIDDLETON ROAD

31


NEW NAME SHARPERVILLE ROAD

LOCATION/DESCRIPTION

Running south from Accokeek Rd (11d Rte #373), Accokeek, aid. 20607, to Charles County line. No premise address numbers thereon. Street name change only, effective June 26, 1975. Grid 20,21S-E2, PG Co Street Map; CT 13.01; ED 5.

(The following street names in the subdivisions indicated, Seat Pleasant, Md. 20027 will be changed effective June 20, 1975. Individual premise address numbers and related information will be shown in Section V, this Change List

B STREET	INDEPENDENCE STREET	Running east thence south from 78th St, Independence Estateo subdivision to Hastings Drive.
FRANKLIN COURT	PEPPER COURT	A cul-de-wac running north by northeast off Franklin Dr, Pepper Mill Village subdivision.
FRANKLIN DRIVE	PEPPER STREET	Running easterly from approximately 100 feet west of 75th St to 78th St, Pepper Mill Village subdivision
75TH STREET	HASTINGS DRIVE	Running north from Canyon Drive to Franklin Dr, Pepper Hill Village subdivision
76TH STREET	CANYON PLACE	Running north thence west from Canyon Dr to 75th St, Pepper Mill Village subdivision
77TH STREET	WEST MILL AVENUE	Running west thence north from 78th St to Hastings Dr, Pepper Mill Village subdivision.
78TH PLACE	EAST MILL AVENUE	Running east thence north from 78th St to Hastings Dr, Pepper Mill Village aubdivision. (8)



PART II - STREET NAME CHANGES, continued

CURRENT NAME 78TH STREET

NEW NAME PEPPER HILL DRIVE

LOCATION / DESCRIPTION

Running north from Central Avenue (Md Rte #214) to approximately 100 feet north of Drylog St (formerly D St - See Change List #1-75, January 24, 1975), Pepper Mill Village subdivision.

## PART III - NEW STREETS AND/OR EXTENSION OF EXISTING

- NEW STREETS None.
- EXTENSION OF EXISTING None.

### PART IV - ADDRESS NUMBER CHANGES

The following address numbers on BISHOP DRIVE, Pepper Mill Village subdivision, Seat Pleasant, 14d. 20027, are changed to the address numbers indicated, effective June 20, 1975. Grid 1N/S-E6, PG Co Street Map; CT 28.02; E') 18; Zoned R-55.

LOT/BLOCK	K FROU	TO	NAME	LOT/BLOCK	FROM TO	NAME
11 A	7801	7001	Edith in Bolling	1 9 C		James E Butler
II A			Helvin R Wallace	1 *(OR: 21	Pepper Mill	Dr)
12 A			SOCTATION OF COMME		7802 7002	Ronald Douglas
13 A	7805	7005	Willie J Wade		,	
11 C	7804	7004	rac N Dent	112 - 6	7806 7006	noward " " " "
						ham halow Soat


The following address numbers on CANYON DRIVE in the subdivisions shown below, Seat Pleasant, Md. 20027, are changed to the address numbers indicated, effective June 20, 1975. Grid 1N-E6, PG Co Street Map; CT 28.02; ED 18; Zoned R-55.

,									
				CENT	RAL PAR	K			
8	A	7613	6915	Occupant	113	A	7603		Aquila Gilmore Jr
0					157	A	7601	6903	Franklin Bradley
9	A	7611	6913	Robert H Scott	114	A	1001		
7	AL.				115	A	7507	6901	William H Martin
10	Α	7609	6911	C Readman Knight	.TO				
10					116	A	7505	6815	Occupant
11	A	7607	6909	B in Stephenson	. 10	ZA.	1505	0023	
7.7			4009	To Am January	1				
12	A	7605	6907	Harry P Anderson					

### FAMILY ESTATES

7400 6800\* William M rinor \*(OR: 111 Cindy Lane)

,	. (011.	TTT OTH	<b>a y a a a a a a a a a a</b>					•		
				PEPPER	HI	LL	VILLAGE			
•	0	7809	7009	Thomas Williams		3	G	7612	6914	Earnest Galloway
2	C			Harvey Webb		4	G	7610	6912	Andrew D Turner Jr
3	C	7807	7007	Arnold R Clark	1		G	7608	6910	Leg S Gaines
4	C	7805	7005		-	6	G	7606	6908	John M Martin
5	C	7803	7003	James H Edwards		7	G	7604	6906	James A Whitley
18	D	7802	7002	Thomas L Gass		-		7602	6904	James F Barnes
19	D	7804	7004	Ozie J Burroughs		8	G		6900*	Wade E Henderson
20	D	7806	7006	William T Long.		9	G	7600		
21	D	7808	7008	Annetta E Crable	8		*(OR: 10)		on Flac	e)
22	D	7810	7010	James E Williams	1	2	H	7502	6808	Thomas M Johnson
	D	7812	7012	HacArthur Poe	- 1	3	H	7500	6806*	Regina D Hodges
23	_		7014	Yvonne D Wade			*(OR: 67	01 Hag	tings I	)r)
24	D	7814	7014	<b>.</b> •						
				YORKSI	HIR	E	KNOLLS		20021	* 1 TT 20 31 ab
28	D	7822	7022	James B Dyston		37		7827	7027*	John W Meredith
	D	7824	7024	Michael S William	no 1			7829	10w Hil 7029	Persel Hughes
30	D	7826	7026	Marion F wcKnight	L 8	38	N	7831	7031	Cahterine Johnson
31	D	7828	7028 7030	James Jennings Carlos E Finkney	1	40	N	7833	7033	John E Jackson Jr
29 30 31 32 33		7830 7832	7032	Amos Turner						(47)
33	D	1032	1032	H.O. ZOLITEL						



PART IV - ADDRESS NUIBER CHANGES, continued

5920 CROWN STREET for Edward W Hiller was changed to 5922 CROWN STREET, effective ray 31, 1975. Lots 1-4, Block 8, Tolson Heights subdivision, Seat Pleasant, rid. 20027. Grid 1N-E6, PG Co Street Map; CT 27.00; ED 18; Zoned R-55

The following address numbers on GIDDINGS DRIVE in the subdivisions shown below, Seat Pleasant, Md. 20027, are changed to the address numbers indicated, effective June 20, 1975. 1N-E6,7, PG Co Street Map; CT 28.02; ED 18; Zoned R-55. PEPPER HILL VILLAGE

LOT/BLOCK FROM TO NEGE LOI/BLOCK FROM 136 7803 7003 1 D 7801 7001\* Occupant D Occupant

\*(OR: 129 East mill Ave)


	YORKSHIRE KNOLLS											
34	D	7805	7005*	Stanley J Jones	125		E	7840	7216	Louis R Reader		
*(	OR: 70	34 Can	yon Dr)		1 1		N	7807	7101*	Roy E Hinnant Jr		
7	E	7804	7004	Robert Robertson	8 :	*(OR	: 70	35 Can	yon Dr)			
8	E	7806	7006	Terry H Hayes	1 2		N	7809	7103	Calvin Gaines		
9	E	7808	7100	Occupant	1 3		N	7811	7105	Wilson D Butler		
10	E	7810	7102	Edward recGinnis	1 4		N	7813	7107	William W Moore		
11	E	7812	7104	Robert Ratliff Jr	1 5		N	7815	7109	John G Lewis		
12	E	7814	7106	Warren L Stone	1 6		N	7817	7111	Lawyer J Nichols		
13	E	7816	7108	Walter L Hyrick	1 7		N	7819	7113	James Stephens		
14	E	7818	7110	Samuel J Ladson	1 8		N	7821	7115	Charles E Coffey		
15	E	7820	7112	Herman L Gatewood	1 9		N	7823	7117	George H Rutherford		
16	E	7822	7114	Karen L Medley	110		N	7825	7201	Benjamin Allen		
17	E	7824	7116	Edward J Jones	111		N	7827	7203	Mary E A Holmes		
.18	E	7826	7200	Clinton S Jackson	112		N	7829	7205	Lawrence J Harper		
19	E	7828	7204	James M Coan	113		N	7831	7207	Dannie P West		
20	E	7830	7206	A H Yarborough Jr	114		N	7833	7209	Charles E Anderson		
21	E	7832	7208	Wilson A Johnson	115		N	7835	7211	Isiah O Sewell		
22	E	7834	7210	Arthur L Alexander	116		N	7837	7213	Leonard W Logan		
23	E	7836	7212	Wayne B Carter	117		N .	7839	7215	Johnnie Wilson		
24_	_ E_	7838	7214	Thos. A Glover Jr	1							

The following address numbers on HASTINGS DRIVE in the subdivisions shown below, Seat Pleasant, Md. 20027, are changed to the address numbers indicated, effective June 20, 1975. 1N-E6,7, PG Co Street Map; CT 28.02; ED 18; Zoned R-55

				INDEPEND	ENCE	ESTATES			*
35	E	7827	7107	Bill J Bryant	12	Q	7818	7018	Rev Wm F Hart Jr
36	E	7825	7105	Ralph T Herring	1 3	Q	7816	7016	James F Spencer
37	E	7823	7103	Frazier C Ford	1 4	Q	7814	7014	Anthony S Russell
38	E	7821	7101	Charles E Jenkins	1 5	Q	7812	7012	Occupant
39	E	7819	7021	Francis D Tolson	1 6	Q	7810	7010	Aaron Lowe
40	E	7817	7019	E W Hensley 3D	1 7	Q	7808	7008	Herman A Dorsey
41	E	7815	7017	James M Davis	1 8	Q	7806	7006	William D Mack
42	E	7813	7015	Charlie Bugg Jr	1 9	Q	7804	7004	Occupant
43	E	7811	7013	Lewis B montue	110	Q	7802	7002	Ronald L Fulton
1	Q	7820	7020*	A L Saunders Sr	1 2	R	7824	7104	Elmer M Tilghman
*(0	R: 70	27 Ind	ependen	ce St)	1 3	R	7822	7100*	Oliver Washington
					*	*(OR: 70	28 Ind	ependen	ce St)

PEPPER MILL VILLAGE

				E MAR DEC					
1	E	7809	7011	Elwood R Watson	115	K	7507	6811	William I Newman Jr
2	E	7807	7009*	Curtis O Davis	116	K	7509	6815	Joe A Reed
*(OR	: 20	7 Eant	Mill A	(ve)	117	K	7511	6901	Elmer N Shirley
2				Kenneth W Morris	118	K	7601	6903	Thomas W Harley
3	J	7504	6804	Albert Keys	119	K	7603	6905	James W Earl
4	J	7506	6806	Trent G Walker	120	K	7605	6907	Matthew Daniel



PART IV - ADDRESS NULBER HANGES - HASTINGS DRIVE, Pepper vill Village, continued.

~ ~ ~ *								,	
LOT/I	BLOCK	FROM	TO	NAME	LOT/BLO	OCK	FROM	TO	NAME
5	J	7508	6808	Wm G Robinson	11	L	7701	6915*	Wilbert Winston
6	J	7510	6810	Wayne D McAlister	*(OR:	21	7 West	Mill A	ve)
7	J	7512	6812	Nath'1 W SnowdenJr	18	in	7801	7001*	Kenneth G Kingsbury
8	J	7514	6814	Alvin Grier	*(OR:	21	7 Peppe	er hill	Dr)
13	K	7503	6803			11	7803	7003	William L Shedrich
14	K	7505	6807	Roland Swingon		M			Leo H Wachington
					*(OR:	20	Bast	t viill	Ave)
				YORKSHIR	E KNOLI	S			·P
28	E	7913	7209	Freddie C Royster 1	5	0	7919	7303	Willie Bowman Jr
29	E	7911	7207	Herbert D Streater	6	0	7917	7301	B & E Hicks
30	E	7909	7205	Joseph P Savoy	1	P	7916	7304	David Killiebrew
31	E	7907	7203	Johnny Winchester '	2	P	7914	7302	Theodore A King.
32	E	7905	7201		3	P	7912	7300	William L Johnson
33	E	7903	7111	John I Balthrop	12	P	7906	7208	Lehman H Williams
34	E	7901	7109	Charles L Ayers	13	P	7904	7204	Harold J Green
4	0	7921	7305	Condie M Clayton '	14	P	7900	7200*	Geo. W Richardson
				'	*(OR:	71:	4 Val	ley Parl	(Rd)

The following address numbers on HILL ROAD in Acreages on Tax Map 66 and subdivisions shown below, Landover, Ad. 20786, are changed to the address numbers indicated, effective June 20, 1975. Grid 1N-E7, PG Co Street Map; CT 28.02; ED 18; Zoned R-55 (except @ = RR and ¢ = C-2).

ACREAGES ON TAX 14P 66
PAR/L-F#

90/1683-167 537 503@ Thomas Warman
92/3676-870 533 419@ Robert I Lewis

ACREAGES ON TAX 14P 66
PAR/L-F#


93/3092-144 531 417@ Edward O Kegley

WILLOW HILL LOT/BLOCK LOT/BLOCK Par A -515 401¢ 7-Eleven Store YORKSHIRE KNOLLS 1 0 530 414 William L Currence'53 552 512 Edgar L Lewio 2 0 532 416 154 Bobby Gordon P 550 510 S Jenkins 3 0. 534 418 155 Robert L Kelly P 548 508 James C Butler 17 0 518 402 Rufus A Chisley 156 P 546 506 C D Treadwell 13 0 520 404 157 P Charles D Akins 544 504 Melvin D Latney 19 158 0 522 406 John 1 Valentine P 542 502 Robert Matthews 1 1 20 0 524 408 Occupant Z J G T Buchanan 508 318 21 526 0 410 1 2 Eugene L Adams Z 510 320 Sammy L Washington 51 P 556 516 Henderson B Bland 1 3 Z 512 322 Samuel Brown Jesse L McNeal Jr 4 Z 514 324 William M Steele 554 514

1617 OWENS ROAD for Dr Phillips I Frohman is changed to 1403 OWENS ROAD, effective June 30, 1975. (Omitted from Page 2, Change List #5-75, May 16, 1975). Acreage on Tax Map 96 (Parcel 29, part of); L-793, F-193, Oxon Hill, Md. 20021. Grid 7S-E2, PG Co Street Map; CT 17.03; ED 12; Zoned RR.


The following address numbers on the streets shown below, Family Estates subdivision, Seat Pleasant, Md. 20027, are changed to the address numbers indicated, effective June 20, 1975. Grid IN-E6, PG Co Street Map; CT 28.02; ED 18; Zoned R-55.

				ARLE	IE	DRIV	E			
13	2	7303	6603	Occupant	1	2	3	7322	6708	John H Gray
14	2	7305 6	605	rarion D Ray	1	3	3	7320	6706	Robert A Pryor
15	2	7307 6	607	John E Simms	1	4	3	7318	6704	Clevester R Dixon
16	2	7309 6	609	Norman J Mitchell	1	5	3	7316	6702	Nathaniel Exum
17	2	7311 6	611	James L Paschall			_	7314	6700	Arthur F Bacote (61)



PART IV - ADDRESS NUMBER CHANGES - FALILY ESTATES, Arlene Drive, continued


LARLI	21				LOT/B	COCV	FROM	TO	NAME
LOT/BL	OCK	FROm	TO	NACIE			7312	6612	Jasper H Cameron
18	2	7313	6701	Cleveland R Brown	1 7	3		6610	Earlie Walking
19	2	7315	6703	Chas L Robinson	1 8	3	7310		Walter N Woodruff
20	2	731.7	6705	Joseph F Holmes	19	3	7308	6608	Walter N Woodlall
	2	7319	6707	Charles E Jones	110	3	7306	6606	Phoenicia Jones
21			6709	Roy Gavin	111	3	7304	6604	John A Mathis
22	2	7321		Bernard R Lee	112	3	7302	6602	William W Bagley
23	2	7323	6711				2740000		
				CALM	OS STRE	ET			n as o notes
0	•	7325	6709	Stella M Simms	118	1	7209	6505	Donald S Paige .
2	1	7323	6707	Charlie O Taylor	119	1	7207	6503	Charles H Douglas
3	1			Charles A Burrell		1	7205	6501	Creede A Fitzhugh
4	1	7321	6705	James W Gordon	1 2	2	7324	6708	Gene L Bugg
5	1	7319	6703		1 3	2	7322	6706	James E Martin
6	1	7317	6701	James W Jennings		2	7320	6704	Ander L McIver
7	1	7315	6615	Caldwell ColemanJ	1 2	2	7318	6702	George Jackson
8	1	7313	6613	Guy F Baltimore	1 5		7316	6700	Bettye Q Blair
9	. 1	7311	6611	James I Knight	1 6	2		6614	Occupant
10	1	.7309	6609	Clrnce E Knight	Jr 7	2	7314		James W Hill
11	1	7307	6607	John R Baker	. 8	2	7312	6612	Alfred S Jackson
12	1	7305	6605	Raymond J Howard.	Jr 9	2	7310	6610	
	1	7303	6603	Wesley Edwards	*10	2	7306	6606	Edward Tonic
13		7301	6601	Clyde H Glenn	111	2	7304	6604	Ronald L Whitson
14	1			Edna H Dyke	112	2	7300	6600	Theodore W Bailey
15	1	7215	6511	James Williems	113	3	7210	6506	Occupant
16	1	7213	6509		114	3	7208	6504	Occupant
17	1	7211	6507	David Allen					
					NDY LAN	E			or I Conddolph
1	2	200	116*	Frederick TJacks	on' 6	6	205	121	Marvin L Craddolph
			1mos St		1 7	6	207	123	Bobby R Smith
		208			1 8	6	209	125	Dana A Froe
1	3				19	6	211	127	Nememiah E Rucker
			lene Dr 126*	Wm N Lancaster	110	6	213	129	Rosalyne V Austin
28	3	212			111	6	215	131	William H Robinson
*((	OR: 6		lene Dr	,	112	6	301	201	Leroy A Kennedy
4	6	201		Occupant	_				
5	6	203	119	Martha A Barrett			•		*
				WES	IVA HOT	ENUE			
	-	7201	6601	Charles E Faxio	1 1	5	7326		
15	3	7301		Robert N. Brown	1 %	(OR: 2	200 Cin	dy Lane	.)
16	3	7303		Sherman T Smith		5	7324		John I Dobbins Sr
17	3	7305			1 3	5	7322		Joseph A Brawner Sr
18	3	7307		John Thomas	1 4	5	7320		John W. Gordon
19	3	7309		Oris D Townsend	1 5	5	7318		Milton T Speight
20	3	7311	1 6611	Occupant		5	7316		William H Williams
21	3	731:	3 6613	John W Johnson	0				Julius E Chase
22	3	731	5 6701	Albert G Jackson	nJr' 7	5		_	Henry W Bolden
23	3	731	7 6703	Eugene O Jackson	n 18	5			Sidney Green
24	3			William R Scott	1 9	5			Eugene S Johnson
25	3			1		5			No. 50
					'11	5			
26	3				112	5	730		
27	3				113	5		2 6602	Franchia O Evans
1	4	721	0 6510	Tall V Learra	114	5		_	Talmage D Wade
					Tak	,	, , ,		



# PART V - STREET NAME AND/OR ADDRESS NUMBER CHANGES

The following address numbers on the streets shown in the PEPPER MILL VILLAGE subdivision, Seat Pleasant, IId. 20027, are changed to the address numbers on the streets indicated effective June 20, 1975. Grid IN-E6, PG Co Street Map; CT 28.02; ED 18; Zoned R-55.

Zon	FROM FRANKLIN DRIVE TO PEPPER COURT										
				FROM FRANKLIN DRI	[VE TO	PEPPE	R COURT	20	NAME		
LOT/B	LOCK	FROM	TO	NAME	LOT/B	LOCK	FROM	U	Robert T Lewis		
5	K	7516	203	Carl D. Johnson Jr	8	K	7510	_	Robert 1 newro		
	K	7514	205	Lendo W McCoy	9	K	7508	202	Rufus Smith		
6	K	7512	206	Bertram K Ellis	1						
7	K	1312	200		***** MO	ומסיומ	ED STRE	ET			
				FROM FRANKLIN DR	IVE TO	PEFF	7COC	6816	David H marshall		
1	F	7701	6901	HOTAKE W HEALOT	1	K			Chas W Etheridge		
. 2	F	7703	6903	James E Sell	1 2	K		6812	Felix Coward		
27	G	7501	6801	Sherman C rulley	1 3	K		6810	Karcenia Palmer		
28	G	7503	6805	Jos. L Gillespie	1 4	K		6808*			
29	G	7505	6807	Louis Jones Jr	1 *(0		1 Peppe	r Cour	Leon Hill		
	G	7601	6809	Anita E Fisher	10	K					
30	G	7603	6811	Joseph F Young	1 *((		O Peppe	r Cour	C) Post		
31		7605	6813	Lee D Ray	111	K		6802	Cedric Beck		
32	G	7607	6815	Percy C Scott	112	K	7500	6800	Hector Rosario		
33	G	7609	6817	Howard Evans	1 2	L	7702	6902	Henry R Hale Jr		
34	G		6710	Albert E Whitfield	1 3	L	7700	6900	Lillie E Clark		
1	J	7406	0710			CTINCS	DRIVE				
90				FROM 75TH STREET	10 HA	I	208	6710	John I. Stewart Jr		
26	G	303	6729	Bernard Carey			210	6712	Frederick D Gray		
4	Н	203	6703	Walter B Hammond	1 6	I	. 212	6714	William E Brooks Jr		
5	Н	205	6705	Grady C Springs	1 7	I		6716	Joseph B Davis		
6	H			Governor Latson	1 8	E	214				
				John D Ward	1 9	I	216	6718	Gustave F Quarles		
7	Н.	209		George J Waters	10	I	218	6720	Alven B Lewis		
8	Н	211		Joseph Clair	111	I	220	6722	Napoleon Daniels		
9	Н	213		David A Miles	112	I	222	6724	Albert Anderson Jr		
10	Н	215		Sherman Ellerbe	13	I	300	6726	Maurice L Allen		
11	Н	217		James P Tillman	114	I	302	6728	Robert E Sneed		
12	Н	219		Herbert G Alston	115	I	304	6730	James A Nesmith Jr		
1	I	200		Ella C Mays	116	I	306	6732	Charles E Goode		
2	I	202		Vaughn L Borders	117	I	308	6734	Theirrien H Clark		
3	I	204		Vaugnn L borders	1						
4	I	206	6708	Nolen Bailey Sr							
				FROM 76TH STRE	EET TO	CANYO	N PLACE		Albert Lattimore		
10	G	203	3 103	Henry Varner	125	G	233	133	Albert Lattimore		
10		205		Eddie Chambers	1 1	H	200	100	Rudy Yates		
11	G	20		Lawton Evans	113	H	224	132	Thomas E Jackson		
12	G				114	H	222	128	Augustus Pryor		
13	G	209			115	H	220	124	Alfonzo Johnson		
14	G	211				Н	218	120	Theodore R Jordan		
15	G	21:	_	- >444	117	H	216	118	Silas W Combs		
16	G	21.	-	1 7		H	214		George H Whitfield		
17	G				_	Н	212	114	Sylvester Lyon		
18	G	-			_	H	210	-	Doremus Smith Jr		
19	G		_			Н	208		Luther G Shelton		
20	G				123	н	204	106	Neal F Colvin		
. 21	G					н	_		Rosemary Early		
22	G					Н		_	100		
23	G			_	1	14					
24	(	23	131	Eugene Dunston							



- 7 -

PART V - STREET NAME AND/OR ADDRESS HULBER CHANGES, continued

	FROM 78TH PLACE TO EAST MILL AVENUE										
LOT/B	LOCK	FROM	TO	NAME	LOT/	BLOCK	FROU	TO	NAME		
2	D	227	127	Occupant	121	14	306	206	Russell G Wilkins		
3	D	225	125	Bobby L Dodd	122	12	304	204	Leslie R Johnson		
4	D	223	123	Harry Graham	123	11	302	202	Bayard N Hamilton		
5	D	221	121	Leo D Hawkins	124	M	300	200	Occupant		
6	D	219	119	Occupant	125	14	224	132	Glenn C Burdett		
7	D	217	117	Sylvester Hester	126	A'A	222	130	Thomas E Malachi		
8	D	215	115	William F Carroll	127	M	220	128	Gerald in Dillard		
9	D	213	113	James F Douglas	128	M	218	126	James S Davis		
10	D	211	111	Edward F Pimble	129	M	216	124	Henry B McCain		
11	D	209	109	Johnny L Johnson	130	11	214	122	Russell L Smith		
12	D	207	107	James Lee	+31	M	212	120	Albert Harkless Jr		
13	D	205	105	monroe Ledbetter	132	PI	210	118	Thurman E Thorne		
14	D	203	103	Alphonza Anderson	133	M	208	116	Albert L Russell		
15	D	201	101	Occupant	134	FI	206	112	Stephen C Devine		
3	E	305	205	Joseph L Williams	135	M	204	110	Russell L Prince		
4	E	303	203	Stanley Doiley	136	11	202	106	LaVan T Bennett		
5	E	301	201	Algie D Gray	1.						


The following address numbers on B STREET, Independence Estates subdivision, Seat Pleasant, Md. 20027, are changed to the address numbers indicated on INDEPENDENCE STREET effective June 20, 1975. Grid 1N-E6, PG Co Street Map; CT 28.02; ED 18; Zoned R-55.

						-	7000	7000	Un-lead Tondon
14	Q	7803	7003	Graham S Chambers	1 6	R	7822	7022	Haskell Jordan
15	Q	7805	7005	Marion J Cross	1 7	R	7820	7020	Leroy Potter
16	Q	7807	7007	Thomas C Dockery	1 8	R	7818	7018	John B Swann
17	Q	7809	7009	K Hankerson Jr	1 9	R	7816	7016	Leon F Scott Jr
18	Q	7811	7011	Carl E Steed	10	R	7814	7014	Occupant
19	Q	7813	7013	Alfonzo Spencer	111	R	7812	7012	Paul J Gaudette
20	Q	7815	7015	Occupant	12	R	7810	7010	George R Longford
21	Q	7817	7017	T.F Rivers	13	R	7808	7008	Herman L Cannon
22	0	7819	7019	James C Howard	14	R	7806	7006	John E Lynch
23	o	7821	7023	Wm A Wilkerson	15	R	7804	7004	Eva L Mosby
4	R	7826	7026	Bernard E Newman	16	R	7802	7002	Clarence E Weaver
5	R	7824	7024	Occupant					

The following address numbers on Tax Map 66 and subdivisions shown below, Seat Pleasant, Md. 20027, on B STREET are changed to the address numbers indicated on BALTIC STREET, effective June 21, 1975. Grid 1N/S-E1, PG Co Street Map; CT 29.01; ED R-55; Zoned R-55, except @ = C-1 zoned.

Parcel 135; L-2091, F-550, for St Matthews Episcopal Hall is changed from 6918 to

				PLEA	SANT	HILLS			
2	1	6902	6202	Linwood Hastings	14	2	6903	6203	Crawford Mickles
3	1	6904	6204		1 5	2	6905	6205	William Davis
4	i	6906	6206	Warren M Hester	16	2	6907	6207	Charles B Frazier
5	1	6908	6208	Thelma E Proctor	1 7	2	6909	6209	Occupant
6	1	6910	6210	Leroy Suber	1 8	2	6911	6211	Donald A Armstrong
7	î	6912	6212	Frederick D Green	19	2	6913	6213	Stanley J Gibson
. 8	î	6914	6214	Walter L Jones	110	2	6915	6215	Belle V Moton
9	1	6916	6216	Occupant	1				



June 6, 1975

. PART V - STREET NAME AND A ADDRESS NUMBER CHANGES - B ST TO BALTIC STREET, continued

SEAT PLEASANT, SECT 2

LOT/BLOCK FROM TO NAME LOT/BLOCK FROM TO NAME

9 D0 6808 6102 Wm L McClaine 10&11 E 6802 6010 Clarence A Matthews
10 D0 6806 6100 Wm H Butler Jr

The following address numbers on C STREET, Tolson Heights subdivision, Seat Pleasant, Md. were changed to address numbers indicated on CROWN STREET, effective May 31, 1975. (Omitted from Change List #12-74, December 2, 1974). Grid 1N-E6, PG Co Street Map; CT 27.00; ED 18; Zoned R-55.

pts6&7 8 6532 5920 Benjamin Johnson 'Pt 7 8 6532 5918 Benjamin Johnson

The following address numbers on D STREET, Tax Map 66 and subdivisions indicated, Seat Pleasant, Ad. 20027, are changed to the address numbers indicated on DRYLOG STREET effective June 21, 1975. Grid 1N-E6, PG Co Street Map; CT 29.01; ED 18; Zoned R-55

Parcel 112; L-2199, F-54, for Noble O Dobson is changed from 7013 to 6201. (Tax Map66)


				PLEAS	PAILL AUTI	ı ii X			
1	C	7015	6203	Andrew 1 Davis	1 3	C	7019	6207	Clarence L Martin
2	C	7017	6205	Joseph H Wilson	Ť				
				SEAT PLI	EASANT HE	EIGH	TS		
1-8	I	6901	6101	Occupant	145-47	N	7008	6128	Belton Wilder
1&2	K	6905	6109	Occupant	147&48	0	7006	6124	Occupant
5-8	K	6909	6115	Occupant	149-52	0	7004	6120	Joseph E Anderson
1-4	L	7001	6119	Elliot L Rogers	153&54	0	7000	6118	Joseph Clark
5-8	L	7005	6123	Hayes A Veney.	1526.53	P	6916	6116	richael F Vann
1-3	1/1	7007	6127	Thomas M Arnold	154&55	P	6914	6114	Occupant
4-6	Ì4	7011	6129	John H Williams	156&57	P	6912	6112	Occupant
Pt42-4	4 N	7014_	6130	James R Arnold	158&59	P	6910	6110	Occupant

The following address numbers on HILL ROAD in the Parcels on Tax Map 66, Landover, Md. 20786, are changed to the address numbers indicated on WILLOW HILL DRIVE, effective June 20, 1975. Grid IN-E7, PG Co Street Map; CT 28.02; ED 18; Zoned RR

PAR/L-F#
97/4073-440 401 7600 George Graybeal 228/4032-290 415 7510 Occupant

The following address numbers on 77TH STREET, in the subdivisions shown, Seat Pleasant Md. 20027, are changed to the address numbers indicated on WEST MILL AVENUE, effective June 20, 1975. Grid 1N-E6, PG Co Street Map; CT 28.02; ED 18; Zoned R-55.

				INDEPENDENCE	HILLS			
9	F	201	101	William A Johnson 39	G	216	116	Linwood Harrod
10	F	205	105	David L Gibbs '40	G	214	114	William M Ogletree
. 11	F	211	111	Jimmie Jennings Jr 41	G	212	112	McClain Dyson Jr
12	F	215	115	Occupant 142	G	210	110	Alexander Seymour Jr
13	F	217	117 119	James C Highsmith 143 Benj. F Watkins 144	G	208	108	Ruby A Kersey
13 14 15	FFF	219	119	Benj. F Watkins :44	Ğ	206	106	Charles A Brown
15	F	221	121	Raymond Eggleston ,45 Harry E Base 46	G	204	102	Robert Lazar Robert L Lover
16 36	G	223	123 122	Harry E Base 46 Occupant 47	G	200	100	Percy L Sanders
37	G	220	120	Johnnie Patton '35	G	224	124	John H Davis
38	G	218	118	Johnnie F Williams				
				PEPPER MILL	VILLAGE			
21	K	314	214	Clarence Holland 4	L	303	203	Charles A Gardner
22	K	312	212	John W Scott 5	· L	305	205	F L Jackson
23	K	310	210	Elijah J Kornegay : 6	L	307	207	Arthur W Guy Jr
24	K	308	208	Russell M Waller , 7	L	309	209	Richard J Higdon
25	K	306	206	Hylan Johnson 8	L	311	211	Jefferson L Powell
26	K	304	204	Burnis Powell 9	L	313	213	Charles W Ross Jr DeWitt H King
27	K	302	202	Harold S Banks 10	L	315	215	Dewitt h king (62)



CHANGE LIST #6-75, continued

·PART V - STREET NAME AND/OR ADDRESS NUMBER CHANGES, continued

The following address numbers on 78TH STREET, subdivisions shown, Seat Pleasant, Md. 20027, are changed to the address numbers indicated on PEPPER MILL DRIVE, effective June 20, 1975. Grid 1N/S-E6, PG Co Street Map; CT 28.02; ED 18; Zoned R-55

June	e 20,	1975.	Grid .	IN/3=20, 10 00 5220		.,			
				INDEPENDEN	CE EST	TATES	FRO	TO	NAI:E
LOT/BI	LOCK	FROis	TO	NAME		BLOCK	- The second sec	302	John H Kidwell Jr
37	P	417	501	George E murphy	1 2	S	402	304	Occupant
38	P	419	503	Jeose E Herida	1 3	S	404		George W Smith
11	Q	401	301	Harlan O meltonJr	1 4	5	406	306	Samuel R Saundero
12	Q	403	303	Occupant	1 5	S	408	308	Robert Cook
13	Q	405	305	D Cabbagestalk	1 6	S	410	400	Arthur J Green
17	R	407	401	Edw H Maxwell Jr	1 7	S	412	402	Arthur J Green
18	R	409	403	Marvin H Tisdale	1 8	S	414	404	Ronald F Whatley Samuel I! Fuse Sr
19	R	411	405	Earl V Chavis	1 9	S	416	406	
1	S	400	300	John W Felder	* 2	T	420	502	Kenneth B Hopkins
		400		INDEPEND	ENCE H	TLLS			
			9 - 1	Lawrnce E William		F	212	110	Alfred E Dennis
6	F	220	114	Lawrnce E William	1				
7	F	216	112	Clarence T Rogers					
				PEPPER 11					O
2	Α	101	1	Lewis B Kiser	1 5	F	222	118	Occupant
3	A	103	3	William H Rollins	1 1	G	202	102	Thos A Stringfellow
4	A	105	5	Wm H Fairbanks	1 2	G	200	100	Ira L Burton
5	Λ	107	7	Lawson S Jefferso	n1 1	L	300	200	Randolph V Holmes
6	A	109	9	Russell L Howe	112	L	316	216	Walter P Dickerson
7	A	111	11	Robert L Ballard.	113	L	314	214	Occupant
. 8	A	113	13	Rev William Hill	114	L	312	212	Clinton B. Lewis
9	A	115	15	Lindsay S Willia-	8115	L	310	210	James C Devane
10	A	117	17	Joseph B Scott	116	L	308	208	James E Smith
2	В	100	2	William McIntosh	117	L	306	206	Occupant
3	В	102	4	Occupant	118	L	304	204	James F Steele
4	В	104	6	J V Dickey	119	L	302	202	Edward J Brungardt
5	В	106	8	Archie Heyward Jr	1 1	M	207	109	wilton R Thornton
6	В	108	10	Albert Johnson	1 2	Pa	209	111	Oliver W Jenkins
7	В	110	12	Jonah O Richardso	ont 3	1-1	211	113	Roy S Cobb
			14	Edward A Hale	1 4	ri	213	115	Joseph P Cefaratti
8	В	112		John Jackson	1 5	Ni	215	117	Sonnie A Alston
9	В	114	16	William G Eley	1 6	M	217	119	Harry L Andrews
10	В	116	18	Terry L Francisco		ta	219	121	Roberta M Clarke
11	В	118	20	W Blassengale Jr	18	l-1	221	123	Clarence C Lewis Jr
12	В	120	22	Peter Jones	19	ka	223	125	Alfred Z Johnson
13	В	122	24	James A Nixon	110	M	301	201	Beresford E Thomas
14	В	124	26	Elmer E Jewell	'11	M	303	203	Occupant
15	В	126	28			M	305	205	Willie H Moore
6	C	127	27	Willis Holmes Jr	113	14	307	207	Neil A Leach
7	С	125	25	Leonard Hodges	114	1'1	309	209	Dwight R Pharr
8	C	123	23	Theodore Swann	115	1.1	311	211	Ronald O West
16	D	203	103	Betty, B Chase		FI	313	213	Jerope Hawkins
17	D	201	101	Edward Tisdale J	117	M	315	215	James E Newell
3	F	226		Benjamin Green	1 1	**		227	(80)
4	F	224	120	Nelson Woods Sr			4		(00)
							11.00	1	

Frank Young HOUSE NUMBERS AND STREET NAMES SECTION

BECEIVED

JUN 16 1975

BUREAU OF HIGHWAY STATISTICS

May 22, 1975 Mr. Paul DeWitt Roads Supervisor of County Roads Dept. P. O. Box 89 Oakland, Maryland 21550 Dear Mr. DeWitt: Re: Highway Mileage - County We are in receipt of a road improvement report (HPS-20) dated December 9, 1974 from the town of Mountain Lake Park reporting four (4) roads as being transferred from the Garrett County Roads System to the Mountain Lake Park Municipal Street System. The four roads involved are as follows: Co. 286 Church St. - From Md. 825 to Co. 401. State Street. Co. 289 Mack Drive - From Co. 286 Church Street to Co. 402, Oak Hall Drive. Co. 290 Hillside Drive - From Co. 289 Mack Drive to Co. 401, State Street. Co. 402 Oak Hall Drive - From Md. 825 to Co. 401, State Street. In reviewing the road improvement report from your county, it was noted that the roads in question were not reported as being transferred to the town of Mountain Lake Park. If indeed, the town of Mountain Lake Park has title to the above named roads, we must have verification from you. Enclosed is a copy of Form HPS-20 which must be completed and signed by you deleting these roads from the county roads system before they can be credited to the Lown. If you have any questions regarding this matter, please contact this office. Very truly yours, Clyde P. Hyatt, Chief Records Statistics Section Bureau of Highway Statistics CPH: DAB: mt Enclosure cc: Mayor and Council of Mountain Lake Park



Anne Arundel County Office of Planning & Zoning Annapolis, Maryland 21404

To be Included
With 1975 Improvements
Name Change-Loop Road
to Fairfield Loop Road
Metro Map# 32

May 19, 1975

Mr. Bernard M. Evans, Highway Administrator State Highway Administration 310 West Preston Street Baltimore, Maryland

Dear Mr. Evans:

Attached is our notice of the proposed changing of the name of "Loop Road" to "Fairfield Loop Road" which we are sending to you as a known owner of property on this street.

If you have any questions concerning this street name change, kindly telephone this office at (301) 224-1476.

For Marion J. McCoy, Planning and Zoning Officer.

Sincerely,

Edward G. Chaney

Administrative Assistant

EGC/bac Attachment: 1 VIA CERTIFIED MAIL

NOTICE

STREET NAME CHANGE

Metro Map # 32 1975 - Improvements Nama Change


A request for a street name change has been filed in the Office of Planning and Zoning of Anne Arundel County.

The requested change is from "Loop Road" to "Fairfield Loop Road", beginning for the same on the northeast side of Crownsville Road, just west of General's Highway (Md. Route 178) and running in a general northerly direction for a distance of approximately eighty five hundredths (0.85) of a mile to intersect the west side of General's Highway (Md. Route 178).

The following are the known owners of property on this street:


#### Tax Map 38

	tax rap 50
Parcel No.	Name and Address
53	Robert Lee Brendle Crownsville, Md. 21032
54	James Curtin RFD 1, Box 3 Crownsville, Md. 21032
64	James G. Wood Route 1, Loop Road Crownsville, Md. 21032
65	Gardner W. Snoddy Route 1 Crownsville, Md. 21032
94	Earl Ingram Route 1, Box 114 Crownsville, Md. 21032
95	Allen W. Smith Willow Crest Crownsville, Md. 21032
96	Donnie J. Jones P.O. Box 211 Crownsville, Md. 21032
99	Charles S. Sutton RFD 2, 1026 Minor Road Crownsville, Md. 21032
101	Luther D. Snyder and Mary B. Snyder Littletown, Pennsylvania



# Page Two

Parcel No.	Name and Address
103	Pearl and Ada Judy Crownswille, Md. 21032
111	Carnie R. Lillie RFD 1 Crownsville, Md. 21032
112	Forrest W. Carver Box 28A, Old Gotts Station Road Crownsville, Md. 21032
114	David L. Gaudreau 405 Chestnut Avenue Towson, Md. 21204
122	Lukie Akers Crownsville, Md. 21032
123	Dennis G. Judy Box 193 Crownsville, Md. 21032
126	Howard Dawson Crownsville, Md. 21032
127	Emory L. Honeycutt Route 1, Box 18 Crownsville, Md. 21032
128	Richard F. Housley Route 1, Box 237 Cypress Creek Road Severna Park, Md. 21146
129	Jeannette N. and Wilson T. Bauley RFD 1, Box 9 Crownsville, Md. 21032
130	Newton B. Hetrick, Jr. Route 1, Box 11, Loop Road Crownsville, Md. 21032
131	Robert H. Coale Crownsville, Md. 21032
132	Esther C. and Edwin O. Smith Crownsville, Md. 21032
159	Orlando M. Bonar RFD 1, Box 368 Annapolis, Md. 21401



Page Three

Parcel No.	Name and Address
233	Pierce Gillenwater Gotts Station Road Crownsville Road Crownsville, Md. 21032
296	Board of Education Anne Arundel County Riva Road Annapolis, Md. 21401
301	Arundel Nursing Center (Fairfield Loop Road Crownsville, Md. 21032
307	Forrest W. Carver Box 20A Crownsville, Md. 21032
316	Norma L. Jansen Crownsville, Md. 21032
	Crownsville State Hospital Crownsville, Md. 21032
	State Highway Administration 310 West Preston Street Baltimore, Md.

This street name change will become effective 90 days from the last date of this notice or September 3, 1975.

Questions concerning this street name change should be directed to the Office of Planning and Zoning, Phone (Area Code 301) 224-1476.

> Marion J. McCoy Planning and Zoning Officer

BUREAU OF HIGHWAY

May 8, 1975 Mr. Peter Vanderisser Resident Maintenance Engineer SHA - Easton, Md. Mr. Clyde P. Hyatt Bureau of Highway Statistics Highway Mileage - County In accordance with our telephone conversation of May 5, 1975 pertaining to the distribution of the motor vehicle revenue to Talbot County, we wish to advise as follows: During fiscal year 1974, Talbot County received \$560,328.00 for their share of the motor vehicle revenue funds, and for the first nine months of the current fiscal year the county has received \$402,159.00. As requested, we are enclosing a copy of Section 34 of Article 89B of the Annotated Code of Maryland describing the distribution of the allocation of the motor vehicle revenue to the county. Should you have any further questions regarding this submission, please contact this office. mt Enclosure

THE PERSON NAMED AND PARTY OF PERSONS Year and widow of the said in the The state of the s the Street and the street of the sense approve alphanesses on tress in

STATE HIGHWAY ADMINISTRATION GREENBELT Mr. Thomas L. Cloonan, Chief Bureau of Highway Statistics 29 April 75 M. S. Caltrider FROM: District Engineer

SUBJECT:

Street Index

Prince George's County

Attached for your information and use is a copy of a recent Maryland-National Capital Park and Planning Commission Change List for the subject index.

MSC/eba

Attachment

M. S. Caltrider

BLAREAU OF HIGHWAY STATISTICS

GREENBELT Mr. Thomas L. Cloonan, Chief Bureau of Highway Statistics TO: 29 April 75 FROM: M. S. Caltrider District Engineer SUBJECT: Street Index Prince George's County Attached for your information and use is a copy of a recent Maryland-National Capital Park and Planning Commission Change List for the subject index. Original signed by M. S. Caltrider MSC/eba M. S. Caltrider Attachment

11 to rongle Laniatio M. S. Caltridge

APR 18 1975

# THE MARYLAND - NATIONAL CAPITAL PARK AND PLANNING COMMISSION

REGIONAL AND METROPOLITAN DISTRICTS IN MONTGOMERY AND PRINCE GEORGE'S COUNTIES, MARYLAND



Regional Headquarters Building 6600 Kenilworth Avenue Riverdale, Maryland 20840 277-2200 Area Code 301 Extension 263

April 18, 1975

CHANGE LIST #4-75 (Preceding Change List #3-75, dated Merch 12, 1975)


# PART I - CORRECTION TO PRIOR CHANGE LISTS; STREET MAP; AND INDEX

### a. PRIOR CHANGE LISTS

LIST #	PAGE	INFORMATION TO BE CORRECTED
12-74	6	As reads from Box 334 to 7000 HIGHBRIDGE ROAD for Raymon S Hart should read from Box 334 to 6912 HIGHBRIDGE ROAD. (Administrative error).
2-75	1	As reads MONTGOMERY ST being changed to MONTGOMERY AVE was incorrect Correct street name is MONTGOMERY ST. (Administrative error).
2-75	7	As reads CT 23.01 for Lots 15,16&17 Block N, Section 5, ROSLYN AVENUE should read CT 22.02. (Delete asterisks). Areas outside town limits of District Heights are in CT 22.02. (Administrative error).
2-75	8	As reads CT 23.01 for Lots 21 thru 27, Block I, Section 5, WINTERGREEN AVENUE should read CT 22.02. (Delete Asterisks). See note above. (Administrative error).
3-75	5	As reads from 7927 to 7109 FOSTER STREET for Martin E Kane Jr should read from 7927 to 7119. (Typographical error).
3-75	9	As reads blank for old and new address number on ROCHELL AVENUE for Edward W Parker should read from 2703 to 2303 ROCHELL AVENUE. (Typographical error).
3-75	10	As reads Lot 25, Block O* for Pat Consorti from 3400 to 2500 SENATOR .  AVENUE should read Lot 1, Block O*. (Administrative error).
3-75	2	As reads from 213 SENECA DRIVE for Harold G Sprague to 215 SENECA DRIVE effective March 2, 1975 should have read from 213 ONEIDA WAY to 215 SENECA DRIVE, effective July 31, 1974. See page 14, Change List #7-74, dated July 5, 1974. (Administrative error).
12-73	5	As reads SPARROW LANE* for new street in Willow Hills subdivision should read, SPARROW PLACE*. (Typographical error).

#### b. NEW STREET MAP

AS SHOWN ON MAP	GRID	SHOULD BE
11001000	5S-W1	Address hundred block ranges shown beneath grid line on Shegt A should read, 1100-000.
Unnamed	6S-E5	AUTH ROAD (relocated). Shown unnamed running easterly from Branch Ave (Rto 5) to terminus just above words, "Brittania Way - see note below for wrong location.
Unnamed	6,7S-E5	BRITTANIA WAY - shown unnamed running north from approximately 400 feet south of relocated Auth Rd to intersect Auth Place - see below.
Unnamed	6,7S-E5	AUTH PLACE - shown unnamed running north from Old Auth Rd to terminus, approximately 1,000 feet north of relocated Auth Road as noted above.



CHANGE LIST #4-75, continue

PART Ib. NEW STREET MAP, continued

AS SHOWN ON MAP GRID SHOULD BE

Brittanie Way 6,7S-E5 Unnamed 6,7S-E5 Incorrect location - delete both. See note on Page 1.
Old Soper Rd - shown running north by northwest off Old
Auth Rd to terminus, passing west of terminus of relocated Auth Road as noted on Page 1.

PAUL DOUGLAS AVE 295-E16

Paul Dunbar Ave.

## c. INDEX

PAGE	CORRECTED TO	
Market State of Street	**************************************	
17	CLEARVIEW AVENUE change 1500-1600 blocks to 1600-1700 blocks	
17	CLINTON MANOR DRIVE - change 6500-6800 blocks to 6400-6800 blocks	
4. /	Chillies and but a chilling obood of ocks to deconstruction	
V22 (22)	man form of the form to the terms of the form the terms of the te	

30 GALLOWAY DRIVE - change 5500-5900 blocks to 5400-5900 blocks

HILL ROAD - 2-898 even only hundred blocks; change AREA DESIGNATION as reads "Central Ave to F St" to read from "Central Ave to Seat Pleasant Dr." and 900-1098 enen only hundred blocks; as reads, "F St to K St", to read, "Seat Pleasant Dr to K St."

22 DORVAL COURT - change 5800 to 8500 block

56 NOTTINGHAM ROAD - change, "no numbers" to 14900-17300 blocks

59 OWENS ROAD - change 800-2698 to 800 - 2498
60 OWENS ROAD - change 1001-2699 to 1001 to 2499

PART II - STREET NAME CHANGES

CRESCENT AVE

NEW NAME WEST MARLTON AVE

LOCATION/DESCRIPTION

Running south by southwest from west side of Crain Hwy (US Rte 301) to reintersect Crain Hwy approximately 150 feet north of North Marlton Ave, Croom, Md. 20870, effective May 1, 1975. No existing premise addresses involved in this street name change. Grid 10,115-E10, 11, PG Co Street Map; CT 7.00; ED 15.

#### PART IIIa - NEW STREETS

*LEGION DRIVE 3600	TRACT	GRID	AREA DESIGNATION
	42.00	4N-E5	Cheverly, And. 20785. A name being applied to a dedicated alley running north off Lombardy Street between
			Cheverly Ave & Montrose Rd.

METCALFE DRIVE

9300 12.02 125-E6 Running north at west end of extended Clinton Manor Dr - see PART IIIb below. Clinton, Md. 20735.


NORTH SILMONS ROAD

3700 13.01 19S-E4 Running north by northeast off Gardner Rd, approximately 3200 feet north of Accokeek Rd. Brandywine, Md. 20613.

The following listed streets have been dedicated in Temple Hill Estates, Temple Hills, Md. 20031, and will be located approximately 2,500 feet south of Kirby Rd. Grid 11,125-E4,5; CT 12.03; ED 9; Zoned R-GO.

CATHERINE COURT MEGAN DRIVE RODGERS DRIVE SHANNAN DRIVE 4800 4700-4900 4800-4900 8600-8800

The following streets have been dedicated in Clearview Manor subdivision, Oxon Hill, And. 20021, and will run from west to east north of existing Jarvis Ave in Birchwood City subdivision. Grid 75-E2, PG Co Street Map; CT 17.03; ED 12; Zoned R-55.



PART IIIa NEW STREETS, continued

HYSTIC AVENUE 1500-1700 MYSTIC COURT 5400

TRUOC COURT 5400

## PART IIIb - EXTENSIONS OF EXISTING STREETS

CLINTEN MANOR DRIVE 6400 TRACT GRID
12.02 12S-E6

Running west off B

Running west off Brandywine Rd (4d Rte 381) for approximately 600 feet directly opposite existing street on east side. Clinton, Md. 20735.

The following existing dedicated streets in Birchwood City subdivision have been extended in the new Clearview Manor subdivision, Oxon Hill, Md. 20021. Grid 7,6S-E2, PG Co Street Map; CT 17.03; ED 12; Zoned R-55.

GALLOWAY DRIVE - 5400 block added, running north for approximately 425 feet;
DANBY AVENUE - 5400 block added, running north for approximately 300 feet, thence west
for 600 feet.

CLEARVIEW AVENUE - 1600 block added, running north for approximately 680 feet.

JARVIS AVENUE - 1400 block added, running west for approximately 250 feet from Galloway Dr; ending in a cul-de-sac.

## PART IV - ADDRESS NUMBER CHANGES

7108 ATWOOD STREET for B B Beall was changed to 6108 ATWOOD STREET, effective warch 31, 1975. Lots 34&35, Block 34, District Heights subdivision (INCORPORATED TOWN), District Heights, Md. 20028. Omitted from page 2, Change List #3-75, dated March 12, 1975. Grid 3S-E6, PG Co Street Map; CT 23.01; ED 6; Zoned R-55.

7100 BELWOOD STREET for H E Dinch & S A Grubb was changed to 6100 BELWOOD STREET, effective warch 31, 1975. Lots 23-25; Block 37, District Heights subdivision (INCORPORATED TOWN), District Heights, and. 20028. Omitted from Page 2, Change List #3-75. Grid 3S-E6, PG Co Street Map; CT 23.01; ED 6; Zoned R-55


The following address numbers on CROWN STREET, Tolson Heights subdivision, Seat 3 Pleasant, Md. 20027, were changed to the address numbers indicated effective March 15, 1975. Grid IN/S-E5, PG Co Street Map; CT 27.00; ED 18; Zoned R-55, except symbol @ = R-20.

LOT/BLOCK FROM TO NAME LOT/BLOCK FROM TO NAME
90 70 5913½ 5915 Occupant 95896 7 5919 5921 Clinton G Ceasar
91&92 7 5915 5917 Stanley R Jackson 97-99 7 5921 5923 Edna E Ussery
93&94 7 5917 5919 Paul Washington Sr'

7615 ELWHURST STREET for Marco DeCesaris was changed to 6615 ELWHURST STREET, effective March 31, 1975. Lot 33, Block 28, District Heights subdivision (INCORPORATED TOWN), District Heights, Md. 20028. Omitted from page 4, Change List #3-75. Grid 3S-E6, PG Co Street Map; CT 23.01; ED 6; Zoned R-55.

7202 GLENDORA DRIVE for Robert E Hill 16 changed to 1802 GLENDORA DRIVE, effective April 30, 1975. Lot 47, Block G, Section 6, District Heights subdivision (INCORPORATED TOWN), District Heights, and. 20028. Omitted from Page 5, Change List #2-75, dated February 26, 1975. Grid 3S-E7, PG Co Street Map; CT 23.0; ED 6; Zoned R-55.

7601 KIPLING PARKWAY for Occupant at, was changed to 6705 KIPLING PARKWAY, effective worch 31, 1975. Lot 30, Block 27, District Heights (INCORPORATED TOWN), District Heights, and. 20028. Omitted from page 6, Change List #2-75. Grid 4S-E6, PG Co Street Map; CT 23.01; ED 6; Zoned R-55.



CHANGE LIST #4-75, continued PART IV - ADDRESS NUMBER CharlGES, continued 12005 LUSBY'S LANE for E J mudd was changed to 12004 LUSBY'S LANE, effective March 15, 1975. Parcel 2, Tax Map 135; L-802, F-82; Brandywine, Md. 20613. Grid 158-E7, PG Co Street Hep; CT 10.00; ED 11; Zoned RR. The following address numbers on PEPSI PLACE, Parcels A & B respectively, Cheverly Industrial Center, Hyattsville, Md. 20781, are changed to the address numbers indicated effective April 30, 1975. Grid 4N-E4, PG Co Street Map; CT 43.00; ED 2; Zoned FROM TO NAME 2611 2627 Pepsi-Cola Bottling Co 3001 Economics Laboratory, Inc. 7316 VALLEY PARK ROAD for Paul Trueheart was changed to 6604 VALLEY PARK ROAD, effective April 1, 1975. Lots 71&72, Block M, Carmody Hills subdivision, Seat Pleasant, Md. 20027. Omitted from Page 4, Change List #1-75, dated January 26, 1975. Grid IN-E6, PG Co Street Map; CT 28.02; ED 18; Zoned RR. 13333 - 11TH STREET for Bruce H & Alice C Swope was changed to 13323 - 11TH STREET, effective March 21, 1975. Parcel 198, Tax Map 29; L-2686, F-364; Bowie, Md. 20715. Grid 11N-E12, PG Co Street Map; CT 4.05; ED 14; Zoned RR. PART V - STREET NAME AND/OR ADDRESS NUMBER CHANGES

3801 CHEVERLY AVENUE for American Legion Post #108 is changed to 3608 LEGION DRIVE (a private right-of-way - dedicated alley), effective April 30, 1975. Lots 290 thru 293, Block 33, Cheverly (INCORPORATED TOWN), Section 4, Cheverly, Md. 20785. Grid 4N-E5, PG Co Street Map; CT 42.00; ED 2; Zoned R-55.

190 - 73D STREET for Elizabeth Brown was changed to 190 DATELEAF AVENUE, effective April 1, 1975. Parcel 114, Tax Map 66; L-0409, F-096; Seat Pleasant, Md. 20027. Omitted from Page 7, Change List #1-75, dated January 24, 1975. Grid IN-E6, PG Co Street Map; CT 28.02; ED 18; Zoned RR.

416 - 74th PLACE for Charles R Beatty was changed to 506 GOLDLEAF AVENUE, effective march 14, 1975. Lots 40 thru 42, Block 4, Carmody Hills subdivision, Sent Pleasant, Md. 20027. Omitted from Page 7, Change List 1-75, dated January 24, 1975. Grid 1N-E6, PG Co Street Map; CT 28.02; ED 18; Zoned RR.

House Numbers and Street Names Section

(8)

DISTRIBUTION ...

US Dept of Health, Education & Welfare-Social Security Admin

US Dept of Commerce-Bureau of the Census (Geography Div)

US Post Offices & Branches affected or concerned

Veterans Administration

MD State: Motor Vehicle Admin & Roads Commission

Metropolitan Washington Council of Governments

Transportation Planning Board

PG County: Boards of Education & Election Supervisors; Building Inspection and Res & Dev Divisions; Dept of Public Works (Traffic Engr Sect); Finance, Health, Police & Social Services Departments; Sheriff's & Treasurer's Offices.

Municipal Offices of Incorporated Cities and Towns when affected or concerned.

Baltimore Gas & Elec Co; C & P Telephone, Potomac Elec Power & Washington Gas Light
Companies; and the Washington Suburban Sanitary Comm.



April 14, 1975 Mr. E. Victor Smullen County Roads Engineer Worcester County Roads Board P. O. Box 7 Snow Hill, Maryland 21863 Re: Highway Mileage - County Dear Mr. Smullen: As per your request of April 4th, we are attaching a Worcester County Road Index Map showing all numbers assigned as of January 1, 1975. You will note that we have discontinued the color coding of index maps in order to provide a reproducible index map for each county. This system allows this office to provide as many copies of the index maps that may be required for both the county and the SHA. In event you would require additional copies of this map, please do not hesitate to advise. Very truly yours, Thomas L. Cloonan, Chief Bureau of Highway Statistics TLC:daw Attachment

Age to the state of the state o

CARLTON E. MASSEY VICE-CHAIRMAN



OFFICE OF THE

# Morcester County Roads Board

P. O. BOX 7

SNOW HILL, MD. 21863

E. VICTOR SMULLEN - COUNTY ROADS ENGINEER

April 4, 1975

Mr. Thomas L. Clocnan, Chief Bureau of Highway Statistics Maryland Department of Transportation P.O. Box 717/300 W. Preston St. Baltimore, Maryland

Dear Mr. Cloonan:

We would like to have one large updated Worcester County Map which has been color coded and numbered showing latest additions to County System.

Your cooperation as in the past will be appreciated.

Yours truly,

E. Victor Smullen County Roads Engr.

EVS/th

MEMBERS

MARK O. PILCHARD WILLIS W. HUDSON ROLAND E. POWELL

APR 8 1975
BUREAU OF HIGHWAY
STATISTICS

Mr. James M. Wright April 3, 1975 District Engineer - District #2 Mr. Clyde P. Hyatt Bureau of Highway Statistics Highway Mileage - County We are forwarding for your information, approved copies of form H.P.S. 39 for the county roads listed below. These roads will be included in the improvement listings for the dalendar year 1974. Cecil County Co. 451 - Hazelmoor Rd. Co. 461 - Vinyard Dr. Co. 452 - Hollis St. Co. 462 - Nantuckett Dr. Co. 453 - Nancy St. Co. 463 - Vista Lane Co. 454 - Prince St. Co. 464 - Lisa Court Co. 455 - Bluefield Dr. Co. 465 - Scarlett Way Co. 456 - Yellowfield Blvd. Co. 466 - Rhett Court Co. 457 - Brownfield Loop Co. 467 - Rhett Lane Co. 458 - Redfield Dr. Co. 468 - Scarlett Court Co. 459 - Carriage Rd. Co. 469 - Willow Dr. Co. 460 - Patrick Ward Rd. mt Enclosures

STATE OF THE PARTY OF THE PARTY IS The state of the s A THE RESIDENCE THE PARTY OF THE POLICE OF PERSON LAST BALLERY OF STREET

March 18, 1975 Mr. Arnold L. Gardner District Engineer - District #5 Mr. Clyde P. Hyatt Bureau of Highway Statistics Highway Mileage - County We are forwarding for your information, approved copies of Form HPS-39 for the county roads listed below. These roads will be included in the improvement listings for the calendar year 1974. Calvert County - Co. 284 - Sunderland Park Lane Co. 285 - Papa's Lane Co. 287 - Warren Drive Co. 288 - Maxwell Lane Charles County - Co. 254 - Stavors Road Co. 496 - Mary Lane Co. 498 - Lawrence Drive mt Enclosures

The control of the co end Joseph Bond's Bonie - de chap - como ann 150

March 11, 1975 Mr. Arnold L. Gardner District Engineer - District #5 Mr. Clyde P. Hyatt Bureau of Highway Statistics Highway Mileage - County We are forwarding for your information, approved copies of Form HPS-39 for the county roads listed below. These roads will be included in the improvement listings for the calendar year 1974. Charles County - Co. 497 - Kent Drive St. Marys County - Co. 550 - Iris Lane Co. 551 - Ann Lane mt Enclosures

the court of the c The same of the property of the same of th

March 6, 1975 Mr. John B. Norris, Jr. Office of the County Engineer St. Marys County P. O. Box 351 Leonardtown, Maryland 20650 Re: Highway Mileage - County Dear Mr. Norris: In accordance with your request of February 28, 1975, we are enclosing the following: 1. A printout of the 1973 Master File Listing for all county roads. 2. An alfa and numerical listing of the roads within the county. The enclosed Master File is a listing of the roads credited to St. Marys County through December 31, 1973. A new printout of this county will be available sometime after July 1, 1975 indicating the roads that have been added into the County System during the calendar year 1974. In the event you would like to have a copy of the new listing, please advise and we will forward it to you after the first of July. Very truly yours, Clyde P. Hyatt, Chief Records Statistics Section Bureau of Highway Statistics CPH:mt Enclosures

DESCRIPTION OF THE PERSON The same of the sa

MOTHER COUNTY OF MARYLAND Office of the County Engineer A. Mary's County, Maryland COURTHOUSE JOHN B. NORRIS, JR POST OFFICE BOX 351 COUNTY ENGINEER LEONARDTOWN MARYLAND TELEPHONE: 475-9121 20650 February 28, 1975 Mr. Clyde P. Hyatt, Chief Records of Statistics Section Maryland State Department of Transportation P. O. Box 717 Baltimore, Maryland 21203 RE: County Road Index Dear Mr. Hyatt: We would appreciate you sending us a updated Road Inventory Master File for all County roads in St. Mary's County. We would also appreciate you sending us a List of County Roads by Road Name showing X and Y coord. and County Route numbers. Very truly yours John B. Norris, Jr. JBN:cp

MAR 5 1975

BUREAU OF HIGHWAY

STATISTICS

A DESCRIPTION OF THE PROPERTY OF THE PROPERTY

# MEMORANDUM

TO: Mr. John D. Raley, Jr.

Resident Maintenance Engr.

District 5

Prince Frederick, Maryland

FROM: Thomas L. Cloonan, Chief

Bureau of Highway Statistics

SUBJECT: Highway Mileage - County

In accordance with your request of February 26, 1975, we are enclosing a copy of Article 25, Section 144 of the Annotated Code of Maryland which points out the right of way criteria including certain exceptions in various counties.

DATE: February 27, 1975

In the event you have any further questions regarding this matter, please advise.

TLC:CPH:daw

Enclosure



## Office of

## The Carroll County Roads Department

County Office Building 225 N. Center Street Westminster, Maryland 21157

JOHN L. ARMACOST DIRECTOR OF PUBLIC ROADS TELEPHONE
WESTMINSTER AREA 848-4500
BALTIMORE AREA 876-2085

February 26, 1975

Mr. Thomas L. Cloonan
Maryland Department of Transportation
Bureau of Highway Statistics
Division of Planning and Programming
300 West Preston Street
Baltimore, Maryland 21203

Re: Road Name Changes

Dear Mr. Cloonan:

As a result of action taken by the Carroll County Commissioners the following county road name changes are being implemented in the Sykesville-Henryton area of Carroll County. The attached map indicates the new designations.


1. The section of roadway known as Marriottsville Road and beginning at State Route 32 proceeding easterly from said route for approximately 1.1 miles will now carry the designation of Arrington Road from said intersection to Marriottsville Road, F.A.S. 1052; a total distance of 3.04 miles.

It is noted in the Roads Inventory that Marriottsville Road proceeding from Route 32 indicates a distance of 1.01 miles. Arrington Road proceeding westerly from Marriottsville Road, F.A.S. 1052, indicates a distance of 2.03 miles. The short segment of Arrington Road at Gorsuch Switch Road indicates the name Slacks Road on the Metropolitan Area Map. This is incorrect. It is merely a part of Arrington Road and the mileage for the roads in question bears this out. Slacks Road has as its southern terminus with what is, in actuality, the intersection of Marriottsville Road and Arrington Road, coordinates X-816, Y-559.5.

2. Marriottsville Road in Carroll County, F.A.S. 1052, will be name changed by a number designation only after the present name, ie., Marriottsville Road #2. This section, of course, commences north at State Route 26 and proceeds southerly to the present designation of Baltimore County Road. No change other than indicated affects same.

Elintar # 32 Romeliffe

PRESEL 3/14/75 TO J.L. ARMACOST PBREACE



Mr. Thomas L. Cloonan Re: Road Name Changes February 26, 1975 Page Two 3. Baltimore County Road will become Marriottsville Road adding continuity to said road in Howard County to the south and Baltimore County to the northeast. Your implementation of the changes noted will be appreciated. Very truly yours, JOHN L. ARMACOST Director of Public Roads JLA:pc Enclosures cc: | Mr. Clyde Hyatt w/attachment Mr. E. R. Cueman

FEB 28 1975
BUREAU OF HIGHWAY
STATISTICS

. 60.

## MEMORANDUM

TO: Mr. John L. Armacost DATE: February 7, 1975

FROM: Clyde P. Hyatt


SUBJECT: Highway Mileage - County

Pursuant to our telephone conversation, I am enclosing a copy of a letter dated February 3, 1975 to Mr. Francis Laird regarding the jurisdiction of County Route 63 (Ralph Baumgardner Road).


In the event you have any questions regarding the enclosures, please advise.

CPH:daw


Enclosures



John L. Armacost, County Engineer Carroll County 180 Willis Street Westminister, Maryland 21157



January 24, 1975 Somerset County Roads Board Box 218 Westover, Maryland 21871 Re: Highway Mileage - County ATTENTION: Mr. Charles E. Bridell Dear Mr. Bridell: Reference is made to your inquiry as to certain roads on Smith's Island which do not meet the provisions of Section 145 of Article 25 of the Annotated Code of Maryland with regards to the 30-foot right of way widths, being eligible for participation in the allocation of the Highway Users Tax to Somerset County. After review of the Code and particularly the 1957 amendment which provided that the County Commissioners of Somerset County may build portions of roads less than the 30 feet on Smith's Island when the difficulty or cost in building the roads to a full 30 feet is unwarrantably great, we will accept the questioned roads as part of the Somerset County highway system and credit the mileage for the allocation of funds. We would, however, request that the roads on Smith's Island be reported on a separate HFS-20 Road Improvement Report (copies attached) with a notation as to the exception to the 30-foot requirement as provided in the 1957 amendment to the Annotated Code of Maryland. In the event I can be of any further assistance in this matter, please advise. Very truly yours, Thomas L. Cloonan, Chief Bureau of Highway Statistics TLC:daw Enclosures



January 17, 1975 Mr. Granville W. Wehland, Chief Bureau of Highways - Howard County 8950 Md. Route 108 Ellicott City, Maryland 21045 Dear Mr. Wehland: Re: Highway Mileage - County Reference is made to our meeting of Thursday, January 16, 1975 regarding transfer agreements conveying Tollhouse Road and Vollmerhausen Road Extended to the county for maintenance purposes. Looking through our files I have found agreements that have been executed by the County and the Highway Administration transferring both of these roads to the county; copies of the agreements are enclosed for your information. Upon completion of the road improvement report (HPS-20) it would be appreciated if you would also return the original report, inasmuch as we have assigned numbers to some of the new roads that appear on this report. If we can be of any further service, please do not hesitate to call upon us. Very truly yours, Clyde P. Hyatt, Chief Records Statistics Section Bureau of Highway Statistics CPH:mt Enclosures

of the second and the second s red committee of the state of the control of the co STREET PROPERTY

January 8, 1975 Mr. John L. Armacost Director of Public Roads 180 Willis Street Westminster, Maryland 21157 Highway Mileage - County Re: Dear Mr. Armacost: We are in receipt of a road improvement report (HPS-20) dated November 18, 1974 from the town of Union Bridge, reporting three (3) roads as being transferred from the Carroll County Roads System to the town as a result of the extension of the corporate limits; the three roads involved are as follows: North Main Extended - From the previous north corporate limits of Union Bridge to an area north of public school. From the previous east corporate limits Ladiesburg Road of Union Bridge to the new east corporate limits. From the previous east corporate limits Quaker Hill Road of Union Bridge to the new east corporate limits. In reviewing the road improvement report from your county, it was noted that the roads in question were not reported as being transferred to the town of Union Bridge. If indeed, the town of Union Bridge has title to the above named sections of road we must have verification from you. Enclosed is a copy of Form HPS-20 which must be completed and signed by you deleting these roads from the county roads system before they can be credited to the town. If you have any questions regarding this matter, please contact this office. Very truly yours, Clyde P. Hyatt, Chief Records Statistics Section Bureau of Highway Statistics CPH: PEB: mt Enclosure cc: Mayor and Council of Union Bridge, Md.