
Longly, Samuel (Of Benj.)

B 110 - 296 Comp. 1817 Heir - at - law


Balto. County



Longley, Wm. of Benj.


B 106 - 57 Def. 1817

Balto. City



Longly, Wm. (Of Benj.)

Baltimore



Longman, Christian (Margaret, wife)

B 108 - 320 Complainant 1795


Washington Co.



Longman, Margaret (Christian, husband)

B 108 - 320 Complainant

Washington Co.




B 37 - 341 (52acres)

Talbot



B 37 - 277 Plaintiff

Balto. Co.



1806 Long, Wm.


B 66 - 165 Purchased land for Bennett Walker

St. Marys Co.



No date. Longman, Danl., Son in law of Gabriel Parrot deposition of John Dick.

2 Chan. P. C. Folio 430




1697 Longman, Steven, ver Gabriel Parrott. Decree.

2 Chan. P. C. Folio 376



1699 Longman, Stephen, Heir of Danl., vs Gabriel Parrott. Deposition of John Walters of A.A. Co. Sworn before Phillip Hoskins, Thos. Greenfield.

2 Chan. P. C. Folio 428




1794

Longnecker, Peter

B 29 - 435


Bebtor.



1807 "Longs Pleasant Retreat"

Liber 70, f. 29


Baltimore Co.



B 43 - 124 Grantor

Member of the firm of Georgia Company.

Augusta, Ga.



1836 Longwell, John R. Editor-Carrolltonian

B 154 - 1105


Westminster, Carroll



Longwell, John K.


B 173 - 1052; B 177 - 660 Surety 1848-50

Carroll



1805 Loockerman, J.


B 66 - 87 Clerk



1829 "Look Up"

B 154 - 453

Allegany



Looker, Danl. & Mary

B 30 - 469 - 485 et al agt. Jacob Banker Estate.



B 50 - 309 Clerk

Talbot



B 46 - 61 Clerk



Lookerman or Soockerman, Wm.


B 122 - 322 Just

Just mentioned




B 38 - 115 Petitioner

Dorchester



Lookinbeal, John

B 39 - 594 Witness



B 43 - 48 Plaintiff


Fred.



"Loolys Chance"

B 174 - 220


Anne Arundel



1795 Loose, Barbara nee Hook


B 156 - 588 Grantee

Baltimore Co.



1804 Loos, Jacob

B 66 - 648 Administrator



1841 Loose, Jacob


B 156 - 588 Complainant

Baltimore Co.



Lope, Jacob


B 66 - 172 Purchaser



Creditor

B 170 - 144


Caroline



Lophelar, Jacob

B 33 - 571


Purchaser.



Lorah, & Usher

B 29 - 460


Debtors.



Lorah, Henry

B 29 - 443


Debtor.



Lorain, John


B 26 - 451

Witness.



B 28 - 145- 147, 154- 155


Deposition.



Loraine, John Jr.

B 28 - 183

Creditor.




Lord, Anna of Thomas Indenture-1795

B 161 - 573, 589 (Witness)

Somerset

1843



1767 Lord Avalon

B 63 - 817 Baron of Baltimore



1733 Lord Baltimore


Proclamation concerning a change in Commission to take testimony & etc.

5 Chan. I. R. # 2- Folio 625




1703 "Lord Baltimores Manor" in Talbot on Choptank report of Col. Thomas Simpson.

2 Chan. P. C. Folio 500




B 105 - 43

Baltimore City




1769 Lord Baron of Baltimore
B 65 - 273

Kingdom of Ireland



B 105 - 41, 43 B 42 - 142 (1712)

Baltimore City



Creditor


B 168 - 342



Lord, Elizabeth

Complainant

B 176 - 525



Lord, Elizabeth nee Carroll

Deceased

B 176 - 526




Complainant

B 176 - 525



Lord, Francis

B 161 - 574




B 58 - 756 Tract of land containing 80 acres.

Devised to John R. Bromwell by Edward


Bromwell, deceased. (No date)

Talbot



1843 Lord, Jacob of Thomas Deceased-1794

B 161 - 572




No Date Lords, Jas., Depositions before John Bullen & Foster Tarbutt about "Rich Neck."

3 Chan. P. L.- Folio 31



1843 Lord, Jemima (wife of Jacob) Witness

B 161 - 588



1843 Lord, John of Thomas Indenture-1795

B 161 - 572, 573




1848

Lord, John Henry Inf. Defendant

B 176 - 526

Dorchester




1848

Lord, Josiah of Elizabeth

Complaint.

B 176 - 525

Dorchester




Lord, Mary of Thomas Indenture-1800

B 161 - 572, 573

Somerset

1843




1787 Lord Mayor of London's Seal.

15 Chan. - Folio 134



Lord Proprietor, ag't John Newton, Mariner,-"Ne exeat provinciam"- May 22nd 1676.(1)Chan.C. D. 148.



Lord Proprietary,


ag't Ralph Elston-"Scire facias" to vacate patent renewed-May 23rd 1682 (1)Chan.C.D.369.

11

ag't John Pope upon "Scire facias" to vacate patent, Supa. Capt.Randolph Brandt and John Glew to testify Dec.3rd 1683.(1)Chan. C.D.382.

1 11

ag't John Blomfield, Supa. to account, July 19th 1670.(1)Chan. C.D.411.



Lord Proprietary, ag't Ralph Elston,-"Scire facias" as before,- May 23rd 1682.(1)Chan. C.D.336.

" ag't John Bailsy-"Scire facias" to vacate patent, -Supa.Randall Brandt and Robert Glue, -Apr. 7th 1683.(1)


Chan. C.D. 368.

11

ag't John Pope, Supa. in Chancery, Randall Brandt and John Glue upon" "Scire facias" to vacate patent, July


25th 1683.(1)Chan.C.D.

369.



1720 Lord Proprietor, agt. Edward Lloyd, a minorrby
Sarah Lloyd, His guardian. Dismissed without costs & patent recorded.

3 Chan. P. L .- Folio 501




1674 Lord Proprietor, agt Thomas Nicholas, Pat, vacated.

1674 Lord Proprietor, agt John Nichols. Pat. vacated.

1674 Lord Proprietor, agt John Edmonson & Edward Roe.
Pet. not to escheat lands surveyed for John Nerwood. Cause

continued.

2 Chan. P. C. Folio 55,56,57, - 78




1680 Lord Proprietor, agt John Hudson. Complt. demands judgment, return & Quashing of "Scire faceas". Ordered court issue Pat. for tract call ed "Johns Delight" to John Tench.

2 Chan. P. C. Folio245




1681 Lord Proprietor, agt Richard Pullen. Ordered
Deft. to appear in court. Ord.
Pat. granted for tract called
"Farley" be annulled & void &
emrolihent thereof be cancelled.

2 Chan. P. C. Folio 247




1680 Lord Proprietor, agt Ralph Elston. Ordered #
former writ & "Scire faceas"
Abated. Ordered resurvey of
Tract called "Anketill". & etc.
1680 Lord Proprietor, agt Robert Carvile, exect. Dani
Moy. Cause continued.

2 Chan. P. C. Folio 248 & 250 - 258,261,268 & 70



1681 Lord Proprietor, agt John Edmondson. Cause continued. Deft. given liberty to file now plea, & to pay all cost. & etc.

2 Chan. P. C. Folio 250,252,254,255256, & 260



1683 Lord Proprietor, agt Wm. Collins. cause continue 1683 Lord Proprietyr, agt John Bailey, Agreed.

2 Chan. P. C. Folio 266, 270 & 274



No Date Lord Proprietary

His letter to Chancelas Same Ogle upon want of officers in Chancery. His endorsement of Chancellor Ogles report & change in method of issuing Commissions.

5 Chan. I. R. # 2- Folio 610 & 614



1733/35 Lord Proprietary


agt. Stephen Bordley & others Ordered money from sale of lands brought into Court. Defts to be put in custody of Sheriff for not answering & Robert McClard & wife be part. ies to information. Ord. ## pleas overruled with costs. Moved by Rev. J. Henderson that Kingsmill Eyre be not a party but to pay costs. Com. of Rebellion agt. Bordley.

5 Chan. I. R. # 2- Folio 431,630,637,642,648 & 720-769



1735 Lord Proprietary agt. John Rider & others. Com. issued.

5 Chan. I. R. # 2- Folio 648



1736/37 Lord Proprietary agt. Stephen Bordley & other William Cumming asks to - prove exhibits.


6 Chan. I. R. # 3- Folio 33 & 117



1737/38 Lord Proprietary

agt. Charles Carroll. Information & Subpa. issued.
Demurrer of Deft. to be argued by Daniel Dulany. Demurer overruled & Deft. pay cos Usual process issued.

6 Chan. I. R. # 3- Folio 121, 134, 239, 423 & 452



1737/38 Lord Proprietary


agt. Parker, Syne, Kirkwood, Jones & Miles. Answer, Attachment & Subpa. Dedimus to Thomas Grant & Alexander Magruder to take Miles answer.

6 Chan. I. R. # 3- Folio 133, 189 & 422



1737/38 Lord Proprietary agt. George Thorold. Information & answer. Referred to Master.


6 Chan. I. R. # 3- Folio 133, 206 & 423



1748/51 Lord Proprietary

agt. John Chas & Wm Digged exects. Information & subprissued. Subparenewed to Balto Co. agt John Digges. Abated by death of Complt.


8 Chan. I. R. # 5- Folio 512, 553 & 641



1753/55 Lord Proprietary

At relation of Thos. Redder agt Thos. Spalding. Information subpa issued & ret cepi. Hearing uppn information ans unless repl be filed before next Court. Genl Replication.

8 Chan. I. R. # 5- Folio 976, 1179 & 1199




1747 Lord Proprietary agt. Philip Thomas exect Saml Chew . Information subpa issued returned. Com. to Merchant: of London, John Hanbury, John Philpot, Wm Hunt etal. Bill recites that Chew was a debor of John Hyde Merchant as per bill rendered by H. Darnall Atty General. Subpa agt ans. for deft states that said Chew died, & appointed his son Saml Chew of Q. A. Co., executor. Decreed that Philip Thomas be enpowered to sell the property left by Saml Chew Sr. to Saml Chew Jr., to be devoted to paying Hydes claim which property them in his hands of Henerietta Maria Lloyd Chew, Daughter of Philmeon & wife of D. Bulany provided it does not inte -fer with her marriage a testator die both father & Hu

Husband.
8 Chan. I. R. # 5- Folio-131,239,255,596,595,609



1751/53 Lord Proprietary At instance of Henry Keene agt Richard Tabman. Abated by Complts death. Scire - facias issued. Agreed.


8 Chan. I. R. # 5- Folio 652, 813 & 1083



1760 Lord Proprietary At Relation of Thos. Reeder agt.
Thomas Spalding. Bill for vacation grant be Deft. Supa. agt.
Deft. Report of Comm. & Decree


that cause be dismissed.

9 Chah. B. T. # 1- Folio 177, 181 & 183




1767/68 Lord Proprietary agt. Jacob Vanport, Alex.
Pinkerton & Jethro Baker.
Sci. Vanport. Finkerton dead
Vanport & Finkerton dead.

11 Chan. D. D. # 2- Folio 4 & 37




1767/68 Lord Proprietary agt. John Trammrll. Attach. issued. Sci. fa.

11 Chan. D. # 2- Folio 14, 59 & 101



1771 Lord Proprietary agt. Jethro Baker. Vansant & Pinkerton dead.


12 Chan. W. K. # 1- Folio 2



1771/73 Lord Proprietary


agt. Jacob Vanport & Alex. Finkerton. Scifa- Vanport dead. Scifa. Pinkerton - dead. Defts. dead. Abated by death of G. Garrett.

12 Chan. W. K. # 1- Folio 2, 33 & 120



1771/73 Lord Proprietary agt. John Trammel. Attach. issued if wanted. Ordered Attachment. Struck off.

12 Chan. W. K. # 1- Folio 3, 34 & 149



1843


Lord, Thomas

Testator-1792

B 161 - 591

Somerset





Complainant

B 176 - 525


Dorchester





В 32 - 63- 103

Of John Weems.




1795

Lorhe, Thomas

B 31 - 301


Debtor.



Lorman, Alexander of William

```
B 146 - 78 Complainant 1833
B 163 - 110 Defendant 1836
- 124 Grantor 1834
- 128 Grantee 1831
- 130 Complainant 1835
- 174 Defendant 1841
- 214 Purchaser 1835
B 171 - 209 Complainant 1847
B 178 - 830 Indenture
```

Baltimore City




"Lorman Alley" North side

- 180 ft. East from Collender Alley

B 178 - 847 Site of two lots sold to James Bryan

Baltimore City



"Lorman Alley" North side
- 224 ft. East from Collender Alley
Site of two lots sold
to George Porter

B 178 - 847

Baltimore City



Grantee

B 178 - 1154


Baltimore Co.



```
B 117 - 299 (1797)
B 133 - 199 Grantee (trust) 2/13/1822
- 200 Defendant 1825-26
B 138 - 725 Executor of Wm. Evens, Defendant 1823-29
B 144 - 535 Grantor 1818
B 146 - 78 Complainant 1831-33
B 155A - 168 Grantor
B 163 - 110 Defendant 1836
(next)
```



```
B 163 - 124 Grantor 1834
       - 128 Grantee 1831
       - 130 Complainant 1835
       - 174 Defendant 1841
      - 214 Purchaser 1835
      - 220 Died 1842
B 167 - 259 Lessor
B 173 - 128 Grantor 4/8/1826
  118 - 497 Comp. 1821
       499 Deed 1816
Baltimore City
```



Lorman, William

B 32 - 387

Witness.



B 109 - 412 Purchaser B 60 - 12 Defendant 1803



Complainant Deceased

B 171 - 209, 550 B 105 - 55 Tenant 1795 Baltimore City




Lorman & Son, William

B 163 - 148

Purchaser - 1835


Baltimore City



1787 Losowick, Hughet


vs. George Dickson. Supa. - served.

16 Chan. - Folio 57



1789 "Loss & Gain" Tract leased by Jas. Chapline to Robt. Hoofman.


16 Chan. - Folio 478



"Lost Britches"

B 168 - 153

Montgomery



1788 "Lost Harchet" Tract in Montgy. Co. held by Robt. Briscoe/


16 Chan. - Folio 96



1793 "Lost Inkhole" or "Lost Inkholder"


B 65 - 163 Tract of land - 165 " " 1793

Montgomery Co.



1793 "Lost Jackett", Part of


B 65 - 163 Tract of land



"Lost Sheep"

B 118 - 669


Conveyed to Jacob Staley in turn granted to John & Joseph Staley



"Lot 52"


B 28 - 38

of George Lux.



1791 Lot adjoining William Taylor


B 22 - 442 of John Boyd.



"Lot Bought of Cooke"


B 32 - 155

Of Fielder Bowie.




Bought of Wm. Dallam. 1791 "Lot 11 John Day. "Lot 11 Ely Dorsey. "Lot 11 John Beale Howard" "Lot 11 Dr. Thos. Lingan in Joppa" 11 "Lot Miller" "Lot 11 Benj. Rictets" 11 "Lot Benj. Rumsey. II "Lot Thos. Waltham" "Lot 11 Col. . Wm. Young" 11 "Lot 11

B 21 - 678 - 679



1791 "Lots in Annapolis

B 20 - 638 of Jas. Maccubbin.




"Lot in Annapolis"

B 27 - 306

B 32 - 577


of Henry Sibell.

of John Davidson. (1795)




B 24 - 1, 2, Tract of Thos. Russell.

- 18 Sold by William Goodwin.




B 27 - 52 - 93

of Basil Waring. of Henry Bradford.




1719 Lot in Cambridge, Depositions before Henry Trippe, Tobias Pollard, John Meekins & John LeCompt of Dorshester for John Clements.

3 Chan. P. L.- Folio 580




B 32 - 577

of John Davidson.




B 34 - 511

Of D. Morgan.



B 24 - 540


Tract of John Barnaby.



"Lots In Frederick"

B 30 - 161


of Valentine Adams.



"Lots In Georgetown"

B 27 - 38

of Normand Bruce.



"Lots In George Town"

B 32 - 1


Of Rich. Thompson.



"Lots on Hanover Street"

B 30 - 231


To C. Zollickoff.



"Lot In Harrison's Marsh"

B 36 - 319


Of George Francisoans. (Part 2)



"Lots In Liberty"

B 36 - 287


Of Philip Fishburn. (Part 2)



"Lot in Lower Marlborough"

B 22 - 244


of John Slater



Lot in Marlborough

B 20 - 604


of Bernard Shanley.



"Lots In Pa."


B 29 - 431

of Donaldson & Smith.




B 35 - 123

Of Thos. Howard Ridgate.



1795 "Lot In Vienna"


B 32 - 204 Of Joseph Shaw.



"Lot Of Chestertown"


B 34 - 225

Of Jacob Falconer.



"Lots of Ed. Fotteral"


B 25 - 199 -----Heirs, British.



"Lots Of Fell Point"

B 34 - 438


Of John Bond.



"Lot Of Robert Ferguson"


B 32 - 155

Bought of Firlder Bowie.




B 25 - 71

Tract of Robt. Sands.



B 25 - 199 British.




"Lots On Baltimore"

B 36 - 287...

(Part 2) 0


Of Philip Fishburn.



"Lot on Charles Street"

B 28 - 711

of H. Dorsey Gough.



"Lot On Cheapside"


B 35 - 1

Of John McAllister.



1794 "Lots on Fells Point"


B 29 - 160 of John Sterett.



"Lot On Fells Point"

B 35 - 1


Of John McAllister.



"Lots On Fell Point"


B 37 - 383

Deed.



1789 "Lot On Fell's Point" Held by Jonathan Hudson.


17 Chan. - Folio 208



"Lot On Gay Street"

B 25 - 90, 93 - 94 Tract of Hugh Young.


1792



"Lot On Gay & Fredk. St."

B 27 - 376

of Ed. Plowman.




"Lot, Gay & Water Sts."

1794


B 29 - 357- 360 Bought by Jos. Sterett, Surety.

- 358- 360 Bought by John Spear.




B 26 - 244 Tract of Jas. Boyle.

1793



1794 "Lot on King George St.Balto."


B 29 - 451 Bought by S. Johnson.



"Lot on Water St."

B 26 - 235

Tract of Jno. Moale.



"Lots on Water Street"


B 29 - 161

of John Sterett.




B 37 - 349

Of Thos. Harrison.




B 29 - 358 Bought by Saml. Sterett, R. Gittings, Surety.

- 358-360 Bought by Saml. Smith.




1794 "Lot # 2" (Part of Indian Lands)

B 29 - 154 of Levin Kirkman.



1794 "Lot # 163, Balto."


B 29 - 357-360 Bought by Wm. Godman, Lyde Godman, Surety.



"Lot # 3, 4, 5, 6"


B 30 - 226

of M. M. Tripolet.




"1 Lot # 56"

B 29 - 358 - 360 Bought by Andrew Van Bibber.




1794 "Lot # 8, 9, 10, 11, 12"

B 30 - 225- 226 of M. M. Tripolet.




1794 "Lots Nos. 12,10,8,6, 4 & 2, Tripolet's Alley"

B 30 - 230 To C. Zollickoffer.



1794 "Lots Nos. 13,11,9,7,5,& 3, Teipolet's Alley"

B 30 - 231 To Mary Killen.



"Lots on Fells Point"

B 29 - 160


of John Sterett.



1794 "Lot, Gay & Water Sts."

B 29 - 357- 360 Bought by Jos. Sterett, Surety.

- 358- 360 Bought by John Spear.



"Lot # 612"

B 29 - 357

Groundrent bought by Saml. Smith.




"Lot On Gay & Fredk. St."

B 27 - 376 of Ed. Plowman.



B 30 - 161


of Valentine Adams.



"Lots in Georgetown"


B 27 - 38

of Normand Bruce.



B 30 - 231


To C. Zollickoffer.



"Lot on King George St. Balto."

B 29 - 451

Bought by S. Johnson.



B 29 -431


of Donalson & Smith.



"Lot in Piscataway"

B 26 - 400

Tract of Thos. Clagett.



1794 "1 Lot Pratt Street" 11 Lot Pratt East"


B 29 - 358 - 360 Bought by Wm. P. Matthews, R. Gittings, Surety.



"Lot In Vienna"

B 29 - 145

of Cuthbert Heron.




" Lot Pratt Street"


B 29 - 358 - 360

1794

Bought by Wm. P. Matthews, R. Gittings, Surety.




B 22 - 451 of H. S. Middleton.




"Lot # 4, "Bounty Farm"

B 36 - 1- 7 (Part 2) Of C. Adams.




1798 "Lot # 12 "Tanaytown"

B 36 - 240 Of John Hughes. (Part 2)



1796 "Lot 13 Of"Taskers Chance"

B 35 - 331 Of C. Baker



1796 "Lot # 14 In Cambridge"

B 35 - 17 Of Joseph Dawson.




"Lots ----21,23,25,27,28"

B 26 - 105 Bought by Thos. Harrison.



B 26 - 304 Tract of H. Dorsey Gough.



B 37 - 339


Bladensburg of Thos. Hewitt.



"Lot # 50"

B 34 - 335


Of Eli Vallette



"Lot # 53"

B 34 - 220

Of Richard Rogers.



"1/2 Lot # 56, East Side"

B 29 - 358- 360 Bought by Andrew Van Bibber.


1794



"Lot # 59"

B 34 - 405


Of Thos. Harrison.




"Lot # 59 & 60"

B 34 - 654

Of John McFaden"



B 36 - 138 (Part 2) Of Francis Dawes.




B 24 - 182 Tract of Van Bibber.



1796 "Lots # 335 % # 363"

B 37 - 5 Of Bryan Philpot.



"Lot # 404"


B 34 - 630

Of Valentine Murray"



1794 "Lot # 612"

B 29 - 357 Groundrent bought by Saml. Smith.



1792 "Lots Quarter"

B 25 - 221 Tract of Col. Ed. Sprigg.



"Lot Second Street"

B 29 - 359- 360 Bought by Mr. John Munnikhyson.



B 29 - 161

of John Sterett.



B 29 - 358 B ought By Saml. Sterett, R. Gittings, Surety.


- 358-360 Bought by Saml. Smith.



"Lot In Vienna"

B 29 - 145

of Cuthbert Heron"




"Lot (the)" (originally a part of Todds Harbour) - End E. line St. John's College Green, on said line and Dorsey's Creek

B 128 - 235 &c. Patented to Wm. Alexander 1797.
Conveyed by Wm. Stewart, trustee
of David Ross, Insolvent, to Fredk.
Wells 3/4/1824

- 240 Decreed to be recorded 12/20/1825

Annapolis



"Lot (the)" "Lewis Green" and "Wells Water" - on or near Dorseys Creek

B 120 - 45 Part of real estate of which Daniel Wells died seized, sold to Frederick Wells 2/21/1822

Annapolis



"Lot (The)" - $1\frac{3}{4}$ acres

- B 134 707 Surveyed for Wm. Alexander 10/10/1796 and patented to him 4/26/1797
 - 703 Sold by John Wells and Absolom Belmear Trustees for sale of real estate of Daniel Wells, to Frederick Wells 2/28/1822
 - 708 Sold to John Randall 9/14/1827

Annapolis



1836 "Lot" and "Graveyard" - $1\frac{1}{2}$ acres
B 154 - 630 Sold to Barzillai Slacum
Dorchester




Lothem, John

B 59 - 182 Newspaper Publisher Baltimore Telegraph
202 " " 1896

Baltimore City

1805



Lotman, Nicholas

Cecil



1759 Lothian, Alexander agt. John Stevenson, adm.
Bill & Supa.

1760 " " s. William Hungerford Jr.,

Attach issued. Attach renewed

9 Chan. B. T. # 1- Folio 157, 213 & 254



1761 Lothian, Alexander vs. William Hungerford. Jr. Bill ordered attach.

10 Chan. D. D. # 1- Folio 6



1793

Lothram & Jordan

B 26 - 300


Creditors.



Lot # 1

B 105 - 617 Pitt and Potters Street

Baltimore, Md.



1799

Lot 1,


B 44- 265, near Gay St.

Dock,



1807 Lot #1 (of "Chatsworth")

Liber 69, f. 242




Lot # 2

Potters Street


B 105 - 603

Baltimore, Md.




Lot # 3 Baltimore St.

B 105 - 114




Lot # 3 Potters Street

B 105 - 558




B 105 - 547




Lot # 4 Hartways Alley

B 105 - 121




"Lot on W. side Harbor and North of Maryland Chemical Works

B 139 - 181 Allotted to George Howard 6/2/1829




"Lot W. side Harbor" 82'6" N.W. from locust post in division line between Md. Ehmical Works & John E. Howard's ground, etc.

B 139 - 186, 194 Allotted to Benj. C. Howard 6/2/182




"Lot W. side Harbor and N. of Md. Chemical Works" in line of David's Fancy 154'2" N.E. from Locust post dividing Ehemical Works from John E. Howard's land, etc.

B 139 - 236, 245 Allotted to Wm. G. & Shphia Reed 6/2/1829




"Lot W. side Harbor & N. of Md. Chemical Works" - in line David's Fancy, 225'8" from locust post division between Chemical Works & John E. Howard, etc.

B 139 - 211, 221 Allotted to James Howard 6/2/1829




"Lot on W. side Harbor and north of Md. Chemical Works" - 297'6" N.W. from locust post dividing Chemical Works from John E. Howard's ground, etc.

B 139 - 249, 260 Allotted to James H. McHenry 6/2/1829



"Lot on W. side Harbor and north of Md. Chemical Works" 369'2" N.W. from locust post dividing Chemical Works from John E. Howard's land, etc.

B 139 - 264, 272 Allotted to John E. Howard, Jr. 6/2/1829




"Lot on W. side Harbor and N. of Maryland Chemical Works" 440'10" N.W. from locust post dividing Chemical Works from John E. Howard's land. etc.

B 139 - 224, 233 Allotted to Charles Howard 6/2/1829




B 176 - 466

1848




"Lot No. 1" - Bel Air Market & Ensor St

B 174 - 87



"Lot #1" - Columbia St.


B 138 - 267 Part of real estate of Lawson Alexander sold to John Miller 1829



"Lot #1 (Ridgely's Plat)" - E. side Jones Falls on S. E. side Fell St.


B 140 - 499 Mortgaged by Nicholss Brewer to Geo. and John Hoffman Nov. 27, 1820.

- 501 Decreed to be sold 1829



"Lot #1 and part of #2" (being parts of Coles Harbour or Todds Range) - E. corner of President and Queen Sts., etc.

- B 116 529 &c. Leased by John Hillen to Enoch Betts 3/19/1801 for 99 yrs. Mortgaged by said Betts to the Union Bank of Maryland 3/24/1819
 - 536 Sold to Isaac Tyson, Jr., 12/13/1820



1799

Lot 2,

B 44- 265, near Gay St, Dock,


Baltimore



"Lot #2 of Baltimore Water Company's Land" - beginning at N.W. corner of Lot 22 (27'6" x 120')

B 180 - 773 Leased for 99 yrs. by Baltimore Water Co. to James Boyd and Joseph White 9/1/1815. Boyd assigned his interest to White 9/10/1817. 1/3 each assigned by John to Joseph & C. P. White 3/25/1835. Mortgaged by John C., Joseph & C. P. White to Henry White 5/1/1843


Balto. City



"Lot #2" part - Bond St. 30 ft. back to Strawberry Alley

B 113 - 147 &c. Conveyed in trust from Wm. McMechen to Samuel Moale and James P. Boyd 4/5/1815

Fells Point, Baltimore City




B 174 - 87



1846

"Lot No. 2" - 8a, 3r, 18p. - Baltimore Company's Land

B 170 - 332



Lot # 2 Ridgelys Great Park (Part of)
B 108 - 598

Howard



1799

Lot 3,

B 44- 265,


Baltimore



"Lot No. 3" - Bel Air Market


B 174 - 87

1848




Lot # 3 Ridgelys Great Park (Part Of)
B 108 - 600

Howard




"Lot #3 of Wm. Spear's heirs real estate"
- N. side Wilks St., 49 ft. W. from N.W. corner of Wilks & Apple Alley (25 x 120 ft.)
To be left open at width of 30 ft.

B 180 - 525, 526 Conveyed to Dorcus Patterson by Louis B. Smith 6/6/1805. - 533 Sold to Wm. Davy 6/25/1835




B 43 - 379

Baltimore



B 176 - 1083



1799


Lot 4,

B 44- 265,



1848 "Lot No. 4" - Bel Air Market


B 174 - 88



Lot # 4 Paternal Gift

B 108 - 601

Anne Arundel



1798

"Lot # 4, "Bounty Farm"

B 36 - 1- 7 (Part 2) Of C. Adams.




"Lot #5 of Baltimore Water Company's Land" - 188'6" from corner of Holliday and Bath Sts. (30' x 95')

B 180 - 773 &c. Assigned by Wm. Lorman to Joseph White and James Boyd 9/29/1815.

Boyd's interest assigned by him to John White 4/14/1818. 1/3 & assigned by John to Joseph & C. P. White 3/25/1835. Mortgaged by said Whites to Henry White 5/1/1843

Balto. City



Lot # 5 South side of Conewago St.

B 105 - 122




B 105 - 615



Lot # 5 Snowdens Range (Part)

B 108 - 604 Description of tract


Anne Arundel



1799

Lots 5,6,

B 44- 265, Pratt St.




Lots #5, 6, 7, 8, 9 and 12

B 43 - 380 Conveyed to John Smith and Joseph Williams by Frederick Yeiser

Baltimore

1793



Lot # 6, South side of Conewago St.


B 105 - 122



"Lot #6 of Whetstone Point" 1 a, 3 r. 15 p.


B 142 - 66 Leasehold property mortgaged by Wm.
Gist to Christian, David and Samuel
Keener April 5, 1828, subject to
mortgage of George Warner dated Oct.
14, 1826.

- 75 Decreed to be sold 1830



Lot #6 Potters Street

B 105 - 590




"Lot No. 6" - S. dide Baltimore St., 116 ft. W. from S.W. cor. Eutaw & Balto. Sts. (22 x 65 ft.) together with lot in rear fronting on 20-ft. alley

B 139 - 224, 230 Warehouse & above lotsallotted to Charles Howard 6/2/1829




B 176 - 735



Lot #7 Conewego Street


B 105 - 114



Lot # 7

Necessity Alley and Potters Street

B 105 - 524



"Lot #7" - Spears Wharf




B 42 - 373 Charles Street



"Lots Nos. 7 to 14 and Nos. 40 to 64 incl." in Fells Addition to Baltimore, fronting on Market St., Fells Point, Dulany or Baltimore St. extended and Hampstead Hill St.

- B 116 144 &c. Conveyed in trust from Thomas Yates to Gabriel Wood and Edward Harris 12/23/1800
 - 150 Decreed to be sold 3/16/1820




Lot #8 Potter Street

B 105 - 577




Lot #8 N. side of Hampstead Hill St.

B 105 - 114




"Lots Nos. 8, 9, 18, & 55"
- Baltimore & Fayette Streets

B 169 - 138




B 42 - 372 Fronting on Charles Street

Baltimore Town




"Lot No. 9"

B 172 - 383




B 105 - 642




Lot #9, Part of Fells Prospect N. side of Hampstead Hill Street

B 105 - 122



"Lot #9 of Wm. Spear's heirs real estate"
- E. side Bond St., 20 ft. S. from S.E. cor. of Bank & Bond Sts., S. on Bond 21'3" to #8, E. on #8 90 ft. to Swan Alley, to be left open the width of 10 ft., etc.

- B 180 526 Conveyed to Dorcas Patterson by Louis B. Smith 6/6/1805.
 - 533 Sold to John G. Gittings 6/25/1835 together with John White




"Lots 9, 10, 11, 12, 13, 14, 15, 16, 17, 18, 19 & 20

B 175 - 69



1796 "Lots # 9 & # 13 - In Fredk."

B 35 - 326 Of Baker.




B 47- 179 Fronting on Rogers Alley.




Liber 71, f. 500

Baltimore Town



**Itot No. 10" (part of Mount Royal)
- 1 acre

B 162 - 113




Part of "Maryland" Lot #10

300 acres

B 105 - 247


Fred. Co.



"Lots #10, 11 & 12"
- Whetstone Point


B 167 - 886

(See plat on page 910A)



Lot # 10 N. W. Intersection of Gough Street


B 105 - 115 part of original town Lot #673



"Lots #10, 11, 12 & 13" bounded on the N. by Dark Lane, E. by Courtland St., S. by New Church St. and W. by St. Pauls Lane - 100 x 100 ft.


(next)

B 119 - 167 &c. Lot #13 and part of #12 at S.W. corner of Lot #13 at corner of New Church St. & St. Pauls Lane (30 x 100 ft.) conveyed thru bond from Benj. and Samuel Williams to John B. Davidge 5/7/1807 38 ft. on New Church St. at 30 ft.




B 119 - 167 &c. from S.E. corner of New Church St. & St. Pauls Lane running back to Dark Lane same width 100 ft. conveyed from Benj. & Samuel Williams to Wm. H. Winder 5/9/1807 3 feet of said 38 ft. on W. side of said lot towards Dark Lane by 39 ft. given up by agreement to John B. Davidge by said Winder. Wm. H. Winder assigned his interest to Walter Dorsey 6/26/1812

(next)



- B 119 169 Assigned by Walter Dorsey to Henry
 Didier, Jr. 11/1/1814. John B. Davidge
 assigned his part to Walter Dorsey
 6/20/1812 who assigned same to Henry
 Didier, Jr. 11/1/1814.
 - 169 &c. Decreed to be conveyed from heirs of Benjamin and Samuel Williams to Henry Didier, Jr. 3/16/1816
 - 170 &c. Lot #13 and part of #12 (30 x 100 ft.) conveyed from heirs of Benj. and Samuel Williams to Henry Didier, Jr. 11/13/1816 (next)



B 119 - 173 &c. Part of New Church St. at 32 ft.
from N.W. corner of same & Courtland
St. fronting 38 ft., N. 63'3", E.
3 feet. S. to Dark Lane, E. 35 ft.
and with a straight line to beginn.
conveyed from Benj. & Samuel
Williams to Robert Carey Long
7/6/1808.

- 180 &c. Part at a point 60 ft. 3 in. from N. side New Church St. and 30 ft. from E. side St. Pauls Lane and thence N. 39 ft. 9" to Dark Lane, (next)




B 119 - 180 &c. E. on S. side Dark Lane 3 ft.
S. 39'#2, then W. 3 ft. to beg.
decreed to be conveyed from heirs
of Benj. and Samuel Williams to
Jacob Schley 8/16/1822




B 42 - 371

Baltimore Town



Lot #11, Market Street
Part of Fells Prospect


B 105 - 122



"Lots 11, 12, 13, 14 & 15 in Ridgely's
Addition to Baltimore" - bounded on East
by John St., on No. by Ostend, on West by
Ridgely and South by Patapsco River

B 149 - 31 &c One-fourth part mortgaged to Pres. & Directors of Mechanics Bank of Balto. October 19, 1821.

- 32b Sold to Hugh W. Evans and Joseph Todhunter



"Lot #12" S.W. corner of Granby and Polleys St., S. on Granby 20 ft., E. 100 ft. to a 10-ft. alley, etc.

- B 134 944, 945 Part of real estate of Daniel Bowley, sold by Thomas Buchanan to Henry Server and mortgaged by said Server to George Pollard 9/25/1813
 - 948 Decreed to be sold 1827




Lot #12, Bond Street

B 105 - 115




Lot #12 Bond Street

B 105 - 115




B 43 - 128 Commonly called Hardenburgh Patent 12,650 acres

Ulster Co. N.Y.



"Lot #12 - Spears Wharf"

B 180 - 525 (1814)



B 36 - 240, Of John Hughes. (Part 2)



1696

"Lot 13 Of "Taskers Chance"

B 35 - 331

Of C. Baker.



Lot #13 Fells Point


B 106 - 103 Ment.

Balto. City



"Lot #13" W. side Bond St.


B 141 - 173 Bequeathed by Wm. Trimble to his son William after death of his wife, by will August 17, 1809



1831 "Lot #13" - W. side Gay St.

B 150 - 49 &c R.E. of Wm. Buchannan allotted to Sidney Buchannan May 18, 1818.

Mortgaged to Philip E. Thomas May 18, 1831



"Lot #13 of Wm. Spear's heirs Real Estate"
- S. side Bank St., 40 ft. W. from S.W. cor. of same & Apple Alley., W. on Bank 20 ft. to #12, S. on #12 150 ft. to Warren St. to be left open the width of 30 ft., E. on Warren St. 20 ft. etc.


B 180 - 526 Conveyed to Dorcus Patterson by Louis B. Smith 6/6/1805.

- 533 Sold to Thomas N. Neilson 6/25/1835



Lot #13 Potters Street


B 105 - 609



Lot #13


Fells Addition to Baltimore Town

B 105 - 123




"Lot #13 - Spears Row" W. side, 440 ft. 9 in. S. from S.W. cor. of Pratt St. & Same (30 x 104 ft.)

B 180 - 525 Conveyed by Wm. Buchanan to Dorcus Patterson 3/29/1802



Lot #14 Bond Street

B 105 - 123



"Lot # 14 In Cambridge"

B 35 - 17

Of Joseph Dawson.




1787

Lots # 14 and 15

B 40 - 393 East side Jones Falls


Baltimore Md.



Lot #14 Bartons Wharf

B 106 - 102, 103, 106 Near or adjoining Fells Pt.


Balto. City



"Lots No. 15, 16, 17, 22, 23, 24"


B 174 - 622

1848



Lot #15 N.W. Intersection of Eutaw and Lombard Sts.


B 105 - 70



Lot #15 Fells Point


B 106 - 103 Ment.

Balto. City



Lot #15 S. side of Wilkes Street


B 105 - 115



Lot #15, 16, 17 & 24


W. side of Frederick St.

B 109 - 298, 299



Lot #16 West side of Eutaw Street

B 105 - 78



"Lot No. 16 of John O'Donnell's R. E." - E. side Frederick St. - 25ft. 9 in. North from N.W. corner of Warehouse, being 91 ft. 3 in. North from Pratt St.


B 148 - 76, 77 Real Estate of John O'Donnell allotted to Elliott O'Donnell 1815, and conveyed by him to John and Columbus, in trust, May 3, 1823.

- 96 Conveyance voided as to John O'Donnel




"Lots #16, 17, 18 and 19" of real estate of Henry Stevenson, being part of Salisbury Plains - fronting on Nelson St. each 26 ft. and running back 140 ft. to Duncan St.

- B 133 689 To be held by Cosmo G. Stevenson under deed of partition between him and Thomas K. Carroll and wife 6/7/1825.
 - 694 Lots 16, 17 and 18 sold to Henry Ewing 7/6/1827



"Lot #17 on Fells Point"


B 117 - 231 Part of real estate (ground rent) of John Bond deceased sold to Wm. Trimble 3/22/1796



"Lots Nos. 17, 18, 28 to 34 incl." - Fells Addition to Baltimore - binding on Market and Dulany Sts., Apple Alley and Hampstead Hill St.


B 116 - 144 &c. Conveyed in trust from Thomas Yates to Gabriel Wood and Edward Harris 12/23/1800 (occupied by Charles Myers)

- 150 Decreed to be sold 3/16/1820




Lots No. 17, 18, 19, 24, 25, 26, 27 and 28
West side of Caroline St.

B 105 - 124




B 105 - 70



"Lots Nos. 17 and 18" - W. side Bond St.

- B 141 168, 173 Houses and lots bequeathed by Wm.

 Trimble to his son John after death of his wife, by will August 17, 1809. At. death of John, same to go to his children.
 - 176 Sold at fieri facias sale to Wm.
 Trimble January 14, 1824, and conveyed
 by Sheppard C. Leakin, Sheriff, to Wm.
 Trimble June 3, 1824



"Lot #18 - Fells Point" part
- W. side Bond St. to water of the Basin
or N.W. branch Patapsco


B 116 - 591 Conveyed by Lawrence Seduc to Nicholas Stansbury 6/27/1806. Mortgaged by said Stansbury to Union Bank of Maryland 1/4/1820 (being same part conveyed by Jesse Fearson to said Seduc 10/8/1801).

- 595 Decreed to be sold 12/16/1820



Lot No. 18 Situate on Hartways Alley

B 105 - 78



"Lot #18 - Fells Point"

- B 117 231 Part of estate of John Bond, deceased.
 Ground Rent sold to Patrick Bennett
 3/22/1796
 - 256 Conveyed by Sheriff to Wm. Matthews 9/15/1785
 - 259 Granted by Matthews to Josias C. Hall 9/16/1785




Lot #18 Sharpe St., E. side of

B 106 - 1 Property mortgaged by Christian Brensinger, et al


- 5 Description

Balto. City



1832 "Lot #18" - W. side Frederick St. - 226 ft. S. from S.W. corner of Frederick and Water Sts.

B 150 - 49 &c R.E. of Wm. Buchannan allotted to Peg. Buchannan May 18, 1818; Mortgaged to Philip E. Thomas May 18, 1831.



"Lot #18" W. side Spears Row 590'9" S. from S.W. cor. of Pratt St. & same (30 x 104 ft.)


B 180 - 525 Conveyed by Wm. Buchanan to Dorcas Patterson 3/29/1802



"Lots Nos. 18 and 19" at $B_{\rm o}$ nd and Thames Streets, N.W. corner

- B 113 19 Leasehold conveyed in trust from Margaret Stewart, with consent of her husband, to John O'Donnell 6/4/1803
 - 20 &c. Mortgaged by O'Donnell, James and Margaret Bond to Robert Oliver 7/7/1804.
 - 27 Owned in fee simple by Henry Thompson who agreed to have it sold.
 - 32 Part of #18 and Lot #19 sold to John Lee and Archibald Kerr 1/12/1822


Fells Point, Baltimore



"Lots Nos. 18 and 19" at S.E. corner of Polly and Exeter Sts.


B 116 - 65 Part of real estate of Stephen Vickery, Deceased.

- 73 Decreed to be sold 5/15/1820



Lot #19 Situate on S. side of Conawago St.

B 105 - 78



"Lot #19 - Fells Point"


- B 117 231 Part of real estate of John Bond deceased. Ground Rent sold to James Stewart 3/22/1796
 - 256 Conveyed by Sheriff to Wm. Matthews 9/15/1785
 - 259 Granted by Matthews to Josias C. Hall 9/16/1785




"Lot #19" - West side Frederick St. - 248 ft. S. from S.W. cor. of Frederick and Water Sts. (22 x 77 ft.)

B 150 - 50 &c R.E. of Wm. Buchanan allotted to Sidney Buchanan May 18, 1818.

Mortgaged to Philip E. Thomas May 18, 1831




B 43 - 395 South side of Beaufort Lane, part of "Coles Harbour" or Todds Range"



Lot # 20, Wilk Street


B 105 - 116



1801

Lot #20 Potter Street


B 105 - 584



"Lots # 20, 21, 22 & 23 of John O'Donnell's R. E." - E. side Frederick St. Dock on South side Pratt St. at S.E. corner of O'Donnell's Wharf & Pratt St.

B 148 - 76, 78 R. E. of John O'Donnell allotted to Elliott O'Donnell 1815 and by said Elliott conveyed in trust to John and Columbus May 3, 1823.


- 96 Voided as to John O'Donnell 1832.



1844

"Lots Nos. 20, 21, 22 & 23"
- East side Frederick St. Dock and South side Pratt St., beginning on E. side of O'Donnells Wharf & south side of Fratt Street


B 163 - 839



Lot #21 Situate on Conawago Street


B 105 - 79

Baltimore



Lots #21, 22 Chases Plat 24


B 107 - 481, 483 489



"Lot #21 and 22" 59 ft. from corner of Pratt & Concord Sts., W. side Liffey, heretofore Jones Falls, etc., fronting 55'

B 125 - 184 &c. Leased from Sam. Chase to Lewis
Hart 10/1/1806. Assigned by Saml.
Moale to Wm. Snuggrass 2/16/1822.
Mortgaged by Snuggrass to Hannah
Kilty Chase 2/16/1822.


- 190 Sold to Nicholas G. Ridgely 12/20/1824



Lot #22

Liber 71, f. 648


Baltimore Town



Lot #22 N. Side of Hampstead Hill St.


B 105 - 70

Baltimore




"Lot #22 - Fells Point"

- B 117 231 Ground rent sold to James Beeman 3/22/1796
 - 256 Conveyed by Sheriff to Wm. Matthews 9/15/1785
 - 259 Granted by Matthews to Josias C. Hall 9/16/1785




"Lot #22 of Baltimore Water Co.'s Land"
- N.E. cor. of a 10-ft. alley and 228'6"
N. from N.E. cor. of Bath & Holliday Sts.,
N. on E. line of Holliday 27'6" and
running back 120 ft. to W. side Jones
Falls, etc.

B 180 - 773 Leased for 99 yrs. by Balto. Water
Co. to James Boyd and Joseph White
9/1/1815. Boyd assigned his interest
to John White 9/10/1817. 1/3 assigned
by John to Joseph & C. P. White
(next)



"Lot #22 of Balto. Water Company's Land"


B 180 - 773 3/25/1835. Mortgaged by Joseph White, John C. & C. P. White to Henry White 5/1/1843



"Lot #22 of Ridgely's Delight" 85 ft. from S.W. corner of Lot #21

B 143 - 287 &c., 663 Lease assigned by David Stewart to Francis Kinnier July 22, 1828. Heretofore assigned to said Stewart by James Corrie and Robert Elliott. Mortgaged by said Kinnier to Charles W. McLane April 23, 1829. Frances Kinnier intermarried with James C. Murray between 1829 and 30. (over)

B. Ctty



"Lots #22 and 23" (part of Ridgely's Delight" - at S.E. corner of Keerl's Lane and Fayette St.

B 124 - 83 Two houses and lots being real estate of Philip Thomas seized by sheriff 1824 - 84 Sold to Samuel Keerl 1824 at fieri facias




"Lots Nos. 29 & 30" parts of - East side Jones Falls at N.W. side N. Gay (formerly Bridge Street, 124 ft. S. 59 degrees West from S.W. corner of Gay & High Sts.

B 148 - 602 R. E. of James Wilson conveyed by
Mary, his widow, and by their children
to John Rose, through bond, July 20,
1829. Being same ground assigned by
Jonathan Rutter to James Wilson April
16, 1802. (over)



"Lots Nos. 29 & 30" parts of - E. side Jones Falls, etc.

B 148 - 608 Decreed to be deeded by Wm. Gatchell, Trustee, to John Rose 1832



1848

"Lots No. 29, 37 & 38"

B 174 - 603



B 43 - 396 West side of Calvert St. Part of "Coles Harbour" or "Todds Range".

Baltimore



Lots #30 and 31.

B 43 - 456

Bladensburg



B 37 - 339

Bladensburg of Thos. Hewitt.




1797 Lot no. 30

B 67 - 815 Certificate

Balto.



Liber 70, f. 29



"Lot No. 30" Part of

B 174 - 603



Lot #30 Pitt and Porter Sts.

B 105 - 530




B 43 - 405 West side of Calvert St. Part of "Coles Harbour" or "Todds Range".



"Lot # 31 In Baltimore"


B 36 - 300

(Part 2) Of Sebastian Fleury.




1803 Lot #31 Liberty St and Necessity Alley

B 105 - 549



"Lots Nos. 23, 24, 81 and 82" 1834 "President St." Easternmost side - 150 ft. S. from S.E. cor. of Fawn (formerly York) St. and President St. - South on E. side President to Wilkes St., East on No. side B 153 f 204 & Wilkes to a 10-ft alley, No. on W. side of said alley to intersect a line drawn E. 205 parellel to Fawn St. from beginning and reversing said line, bounding W. thereon to beginning. (next)



B 153 - 206 &c Allotted to Rebecca Maria Wirgman, daughter of Daniel Bowley. Leased to Moses Merrill Mar. 16, 1833 by Mrs. Wirgman. Mortgaged by said Merrill to John Cross March 16 and Nov. 15, 1833. Mortgaged to Geo. F. R. Waesche and Chas. Despada December 12, 1833.

> - 212 Sold to John Cross May 29, 1835



Lot #23 (Part of)

Fells Prospect N. side of Hampstead Hill St.

B 105 - 79




Lot #24 N.W. intersection of Gough and Market Sts.

B 105 - 71 Being part of the original lot #673




1795 Part of lot 24,

B 48- 312, Owned by James Long




"Lot No. 24"

B 176 - 465




West side of Calvert St. Part of B 43 - 395 "Coles Harbour" or "Todds Range"




Lot #25 (Part of) Fells Prospect

B 105 - 79 Situate on Market St.




B 105 - 648




1801 Lot #25 (Part of)

B 105 - 581 Green Street



"Lot #25" part - at N.E. corner of David Mustbergers lot, binding on N. Charles St. 30 ft., W. to Liberty Lane, on said Lane 30 ft., etc. (being the whole 27 ft. of Ge. Buchanan's lot and 3 ft. added thereto bordering on W. side Buchanan's lot)

B 132 - 193 Parts conveyed from Eleanor Croxall to Geo. Buchanan 2/6/1804; Eleanor Croxall (wife of James) 9/21/1795, and from James Croxall to David B. City Mustberger 7/31/1799. (next)




B 132 - 188 Conveyed from Sarah Stewart, widow. MI Elias Glenn, Robert C. Long. trustees under the will of Richardson Stewart, and President and Managers of Baltimore Dispensary, thru their attorney John Kemp to Samuel H. Moale, in trust - 1/3 for the use of Geo. Buchanan, and remaining 2/3 for use of Eleanor C. Moale and Mary Gettings 11/13/1822. Jacob and James Douglass conveyed their interest to said Moale for same purposes 10/23/1822.


(next)



B 132 - 188 Mary Gettings conveyed her interest to Samuel H. and Eleanor C. Moale 11/13/1822. George Buchanan conveyed his interest to David Hoffman, who conveyed same to John Glenn 6/27/1826 Eleanor C. Moale contracted to sell her interest to John Glenn




B 132 - 193 Decreed to be conveyed from Eleanor C. Moale, for self and as guardian of Samuel H. Moale, to John Glenn on fulfillment of contract 2/6/1827




1831 "Lot #25" - W. side Frederick St. Dock - 738 ft. 9 in. from S. side Water St. -65 x 180 ft.)

B 150 - 49 &c R.E. of Wm. Buchanan allotted to Peggy Buchanan in 1818. Mortgaged to Philip E. Thomas May 18, 1831




1795, Lot 26,

B 48- 312,



1832 "Lot #26" - W. side Frederick St. Dock - beginning S. side Frederick St. Wharf South 918 ft. 9 in. from S. side Water St.

B 150 - 49 &c R.E. of Wm. Buchannan allotted to Sidney Buchannan May 1818; Mortgaged to Philip E. Thomas May 18, 1831



Lot # 26 Baltimore City


East from the corner of Baltimore Street and McClennen Street formerly known as "Ten Foot Lane."

B 108 - 182

B 106 - 82




B 105 - 650



Lot #26 Balto. City


B 106 - 325 E. from the corner of Balto. & McClennan St.
Formerly known as Ten Feet Lane



Lot #26 and 27 Situate on Bond St. and Strawberry Alley


B 105 - 80 Being the whole of lots #619

Baltimore -




1788 Lots---26, 27 & 54---in Balto. City--held by William Neill.

16 Chan. - Folio 203



B 42 - 264 Owned by Edward Fell

Baltimore Town



B 105 - 645



B 105 - 650



"Lot #27" part

B 133 - 620 &c. Conveyed to John Smith and Harris by Samuel Ridout and John Randall 7/7/1817. Mortgaged by said Smith to Benjamin Harwood 4/8/1824

Annapolis




B 43 - 404 West side of Calvert St. Part of "Coles Harbour" or "Todds Range".



"Lots Nos. 27, 28, 29, 30 and 44 of Henry Stevenson's real estate called "Salisbury Plains" - each fronting 24 ft. on S. side Parnassus Hill St. and running back with parallel depths of 100 ft. between Duncan St. and alley


B 133 - 689 &c. To be held by Cosmo G. Stevenson under deed of parition between him and Thos. K. Carroll & wife 6/7/1825




Lots # 28, 32, 36

Baltimore City

B 108 - 74




B 43 - 396 West side of Calvert St. part of "Coles Harbour" or "Todds Range".




Lot #28

Liber 70, f. 121




Liber 71, f. 648

Baltimore Town



- of Thomas Parkin's Estate) being part of Rich Neck and Howard's Timber Neck
- B 155A 250 Sold to John Walraven 1803; Relinquished to Samuel Chase; Sold by Chase to Wm.
 Thompson 1808; Conveyed in Trust to
 Thomas Lytle 1815
 - 256 Decreed to Jane Thompson 1836




Lot #28 Bond and Wilkes St.

B 105 - 80




B 43 - 405 N.W. intersection of Calvert St. and Beaufort Lane. Part of "Coles Harbour" or "Todds Range".



Lots #29, 30, 31, and 32

West side of Caroline St.

B 105 - 116




B 42 - 328 German Lane and Hanover Lane

Baltimore Town



Liber 70, f. 29



Liber 68, f. 272



B 105 - 516




"Lot #29" part N.W. side 12-ft. alley, 26 ft. from N.W. corner Lot #30 and on S. side High St., 22 ft. S.W. 90 ft. to another part of Lot 329, S. 22 ft. to said 12-ft alley, N.E. onsaid alley to beg.

B 121 - 555 &c. Conveyed by Wm. Rodenhamer to Wm. Stansbury 3/30/1814/ Mortgaged by said Stansbury to Union Bank of Maryland 7/27/1822

- 564 Sold to Thomas Ellicott 10/21/4824

Old Town, Baltimore




Lots No. 29 and 30 S. side of Wilkes Ave.

B 105 - 71

Baltimore

)



"Lot # 31 of John O'Donnell's R. E." - E. side Frederick St. Dock, on E. line of O'Donnell's Wharf at S.W. of Brick Inspection Warehouse, $917\frac{1}{2}$ ft. from Pratt St.

- B 148 78 R. E. of John O'Donnell allotted to Elliott O'Donnell 1815 and by him conveyed in trust to John and Columbus May 3, 1823.
 - 96 Voided as to John O'Donnell



"Lot No. 31" East side Frederick St. Dock
- on E. side O'Donnell's Wharf, 9172 ft.
south from Fratt Street


B 163 - 839



1845

"Lots 31, 32, 33, 36, 37, 38, 50 & 53"
- Whetstone Point


B 167 - 901



"Lot # 31 In Baltimore"

1803

B 36 - 300 (Part 2) Of Sebastian Fleury.




Lot #31, 32, 33, 34, and 35 Situate on Fleet St and Strawberry Alley

B 105 - 80



B 43 - 396 Calvert St. and St. Paul St. Part of "Coles Harbour" or "Todds Range".



Lot #32 Liberty St. and Necessity Alley


B 105 - 611



"Lot No. 32" (Baltimore Town Plat)
- E. side Hanover St., 116 ft. south
from North corner of said lot

B 162 - 115, 142

Sold to Reverdy Johnson




B 43 - 405 South side of St. Paul St. Part of "Coles Harbour" or "Todds Range".



Lot #33 Caroline and Fleet Sts.

B 105 - 124



B 105 - 568



"Lot #33 of ground lately belonging to Trustees for the Poor of Baltimore City & County" - E. side Howard St. (S. half)

B 173 - 957 Leased by John T. Brown and others to Beale Randall, J. Coates & T. R. Hand 4/22/1834



"Lot #33" part, being part of "Sheredines Discovery" (distinguished upon a plat of the residue of Lot #33 by No. 5) - W. side road leading from Baltimore to York. Pa. - 154 acres. 25 perches.

B 180 - 526 Conveyed by Wm. Buchanan to Dorcas Patterson 5/1/1803.

- 533 Sold to Wm. & Saml. McDonald 6/25/1835



B 43 - 396 South side of St. Paul Street. Part of "Coles Harbour" or "Todds Range".




Lot #34 West side of Caroline St.

B - 105 - 117




B 108 - 388 Ment. in description



"Lot #34 of John O'Donnell's R. E."
- S.W. side of Harrison St., 134 ft. N.W. from angular point of said St. and corner of Lot 182.

- B 148 76, 78 R. E. of John O'Donnell allotted to Elliott O'Donnell 1815 and by him conveyed to John and Columbus May 3, 1823.
 - 96 Voided as to John O'Donnell



B 152 - 65, 70 &c

1834

Mortgaged to General Insurance Co. of Md. by Thomas N. Neilson August 14, 1833. Conveyed to said Neilson thru bond by Louis Marchant July 21, 1831. Leased by William Patterson to Fredk. Delaporte Dec. 30, 1780. Louis Marchand became entitled to same as Admr. of Francis Delaporte,

Baltimore City

(next)



1834


- 72 &c
- 73
- 76

who was the legal representative of Frederick Delaporte
Assigned by General Insurance Co. of Md. to Wm. J. Cole May 6, 1834

Assigned by Wm. J. Cole to Chas. F. Mayer, May 10, 1834.

Neilson's int. assigned to Henry Yates & Archibald McIntzer


February 4, 1835



"Lot #34 Fells Addition to Balto. Town"
- N. side Black (formerly Queen) St., 187
ft. to an Avenue on S. side City Dock also
E. 120 ft. from Point St., E. on Black St.
60 ft., N. to Water St., etc.


B 161 - 113, 117 (site Union Baking Company). Sold to American Life Insurance & Trust Company. 1843
B 179 - 610, 624 One part leased to George R. Cinnamond and other to Thomas N. Neilson 2/21/1851.

(next)



"Lot #34 Fells Addition to Balto, Town"


B 179 - 620 &c. Conveyed by Geo. F. Talman, Richard Wilson and others to Wm. Morris 12/23/1850. Reversion and fee in lot granted to Henry Patterson in deed of partition, where it was distinguished as Lot #63, between Joseph W. Patterson & wife. Edward Patterson & wife, George Patterson and Henry Patterson 3/15/1838 and (next)



"Lot #34 Fells Addition to Balto. Town"

B 179 - 620 &c. in deed from Wm. F. Johnson and others 2/26/1841. Conveyed to Wm. Patterson from Jacob W. Giles 2/2/1798 and 5/3/1821; leased by Wm. Patterson, renewable forever, to Fred. Deleplate 12/30/1780.

- 640 Ground rents sold to Geo. Morris 9/23/1851



1844

"Lot No. 34" S.W. side of Harrison St. - 134 ft. N.W. from the Angular point of said St. from corner of Lot 182.


B 163 - 839




1847

"Lot No. 34"

B 171 - 161




B 105 - 613




Lot #35

B 43 - 405 South side of St. Paul St. Part of "Coles Harbour" or "Todds Range".




Lot #35, 36 and 37 Petticoat Alley and Hammond Alley

B 105 - 125



Lots #35, 39 & 43 Baltimore City

B 108 - 74




Lot #36 West side of Hanover St.

B 105 - 81 Part of the Original lot in Baltimore Town



B 43 - 396 South side of St. Paul St. Part of "Coles Harbour" or "Todds Range".



Lot #36 Necessity Alley and Potters St.


B 105 - 514



"Lot No. 36" (called Morrison's Wharf) - at N.E. cor. of Goodman St. and Guilford Alley - So. on Goodman 26'8" E. 75 ft., N. 26'6" to Guilford Alley, W. on said alley to beginning.

B 145 - 377 Assigned by Randle H. Moale, Joseph Barbine and wife to Foster Maynard April 27, 1816. Said Maynard assigned same to Edward Evatt July 13, 1818.

- 384 Sold to Edward and John Evatt 1833.




1830 "Lot #36" - N.E. cor. of Madison and Charles Sts. - N. on Charles 160 ft. to lot 37, E. on Lot 37 184'3" to Lovegrove Alley, S. on said alley 160 ft. to Madison St., W. on Madison 184-3"

B 152 - 23, 24 R.E. of John Eager Howard allotted to George Howard June 2, 1829. Mortgaged to Thos. Edmonson, Jr. April 22, 1830.

Sold to J. J. Cohen, Jr. & Bros. - 30

B. City



1850

"Lot No. 36" part of - High Street

B 178 - 91



B 43 - 405 N. E. intersection of Courtland St. and Beauford Lane. Part of "Coles Harbour" or "Todds Range".




B 105 - 575



Lots #37, 38, 39, 44, 45, 46, 47 and 48

West side of Caroline St.

B 105 - 81



Lot #38 Aliceanna St. at Caroline

B 105 - 117




B 105 - 593



"Lot No. 38 of John O'Donnell's R. E.) - on North side of North branch of Patapsco at 2nd boundary of Philipsburg, adjoining Hogs Norton, Rutters Folley, Gorsuch - 483 acres, exclusive of Herring Pond


B 148 - 76, 79 R. E. of John O'Donnell allotted to
Elliott O'Donnell 1815 and conveyed
by him to John & Columbus in trust
May 3, 1823.

- 96 Voided as to John O'Donnell 1833



"Lot #39" part (36 x 45 ft.)

B 143 - 37 House and lot where Thomas Cooper lived prior to 1804 and bequeathed by him to Rev. Joseph G. J. Bend and Wm. McCreery 1804 in trust.



Liber 71, f. 480

Baltimore Town-Bowley & Yates Addition to



Lot #39 (E. of Charles St.)

B 106 - 261


Balto. City



Lot #39 Charles Street

B 105 - 889






Lot #39 West side of Caroline St.

B 105 - 125



1742 Lots #40, 41, 42, 43 Wilkes Street

B 105 - 71






Liber 71, f. 480

Baltimore Town-Bowley & Yates Addition to




Lot #40 Fleet and Aliceanna Street

B105 - 125











1800



Lot #40 Pitt and High Sts.

B 105 - 595




B 42 - 372 Charles Street at Baltimore St.

Baltimore Town



Lot #11 Fleet Street

B 105 - 117




B 43 - 395 South side of St. Paul St. Part of "Coles Harbour" or "Todds Range".




"Lot #41- Fells Point" at corner of Lot #42 on Philpot St. and bounding on Philpot St. to Point St., On Point St. to the Water, on the water to Lot #42, on said lot to beg.


B 121 - 608 &c. Lot and wharf conveyed by Isaac
Van Bibber to Isaac Sutton 6/15/1807
Mortgaged by George Weems and Sarah
his wife, daughter of Isaac Sutton,
to Thomas Kelso 1/29/1816.
(next)

Baltimore City



- B 121 610 &c. Conveyed by John Kelso, Trustee, to Thomas Kelso 2/1/1816
 - 612 &c Deed of trust from George Weems and Sarah his wife to John Kelso 2/24/1812
 - 616 Sold to Thomas Kelso 7/22/1823







Lot #42 Fleet Street and Petticoat Alley

B 105 - 125




"Lot No. 42 of Upton Court" - 6 acres - Patapsco River

B 144 - 584 &c. Conveyed to Jeremiah Sullivan by
- 589 &c. Solomon Etting May 4, 1815.

Assigned to Pres. & Dirs. of Commercial & Farmers Bank July 20, 1819,
July 11, 1820.


Baltimore Co.



"Lot No. 42" - Hanover St.

B 163 - 874


1844




1847

"Lot No. 42"


B 172 - 291



B 43 - 405 Charles St. and St. Paul St. Part of "Coles Harbour" or "Todds Range".




B 43 - 396 East side of Charles St. Part of "Coles Harbour" or "Todds Range".




Lot #43 Fleet Street

B 105 - 118




Lot #44 Baltimore St. & German Lane

B 105 - 118



"Lot #44" Exeter St.


B 179 - 369 Sold to Thomas Boyle (being part real estate of Patrick Ward, deceased)
June, 1851. Plat





"Lot #44" part - W. side Light St.

B 180 - 840 Conveyed by Geo. Russell to Miles Littlejohn prior 1847




"Lot #44" part - W. side Light St. (25 x 160 ft.)

B 180 - 839 &c. Conveyed by Saml. J. Donaldson, trustee, to Joseph Hiskey 4/15/1844.

Mortgaged by said Hiskey to Joseph
J. Speed 4/8/1847


- 845, 848 Sold to Josiah Lee 1848





Lot #45 S. Side of Baltimore St.


B 105 - 136



1793 3 Lot #45,46,47,48,49 and 50.

B 43 - 406 - 397 East sode of Charles Street.

Part of "Coles Harbour" or "Todds
Range".



Lots # 45 and 46


Potter and McElderry St.

B 105 - 426



"Lots Nos. 45 and 46 of Henry Stevenson's real estate called "Salisbury Plains" - fronting 27 ft. on Duncan St., and running back 140 ft. to and alley

B 133 - 689 &c. To be held by Cosmo G. Stevenson under deed of partition between him and Thomas K. Carroll and wife 6/7/1825




B 42 - 260 Ann Street and George Street

Baltimore Town




Lot #46 S. side of Baltimore St.

B 105 - 126




"Lot #46" Exeter St.

B 179 - 369 Sold to A. B. Cross (being part real estate of Patrick Ward, deceased)
June, 1851. Plat



"Lot #46" (being part of Yates his Forbearance and part of Baltimore Iron Works Co.'s lands) - $64\frac{3}{4}$ a, W. edge Hammonds Ferry Road.

B 142 - 627 &c. Allotted to Abraham Van Bibber, who devised same to Washington Van Bibber. Sold by Thomas L. Emory, Trustee, to Luther Martin Sept. 15, 1813. Sold by John Stevenson, Sheriff, to Wm. G. McCluer to satisfy judgment of Washington Van Bibber Feb. 20, 1821. (over)




B 142 - 627 &c. McCluer sold his interest to James Campbell. Conveyed by John Stevenson, Sheriff, and Thomas L. Emory, Trustee, to Archibald Campbell August 22, 1821. Arch'd Campbell died in 1822 leaving a widow and one child, viz. Caroline - 633 Sold to Wm. Gist 1831



Lot #47 Baltimore Street

B 105 - 118



"Lot #47 of Daniel Deady's Real Estate (25 x 44 ft.)

B 131 - 339, 340 Leased by Christopher Johnson, as trustee of estate of Daniel Deady, to Wm. J. Alcock 8/21/1804. Ground rent allotted to Elizabeth Mitchell 21/5/1827




"Lot #47" part - on W. side Jones Falls,
S. side Baltimore St., W. 104 ft. from
N.E. cor. of whole lot bet. Baltimore &
Calvert Sts., W. on Baltimore 20 ft., S.

B 131 - 288 &c. Leased for 99 years from John Mercer
to Upton Sheredine 9/24/1763 and by
in 1809. Sold by James Hutton,
property of David Brown, who died
surviving executor of David Brown,
to John McKim, Jr. and conveyed to


288 * perisonal and conveyed to

288 * perisonal and conveyed to




"Lot #47" part - on W. side Jones Falls, S. side Baltimore St., W. 104 ft. from N.E. cor. of whole lot bet. Baltimore & Calvert Sts., W. on Baltimore 20 ft., S. 65 ft. etc.

B 131 - 288 &c. Leased for 99 years from John Mercer to Upton Sheredine 9/24/1763 and by sundry conveyances became the property of David Brown, who died in 1809. Sold by James Hutton, surviving executor of David Brown, to John McKim, Jr. and conveyed to next



B 131 - 288 &c. Him 7/9/1825


- 294 Decreed to be conveyed from Jane Johnson and children to John McKim, Jr. 3/18/182



"Lot #47" at corner of Market & Calvert Sts. binding on Baltimore or Market St. 20 ft. parallel with Calvert 35 ft., etc.


B 121 - 511 &c. Occupied by Geo. Williamson and mortgaged by George Lindenberger to Bolton Jackson 6/17/1819

- 522 Sold to Eliza Lindenberger 8/1/1823



Lot #48 E. side of Hanover St.


B 105 - 119



"Lot #48 of Fells Point (hitherto called "Browns Shipyard")


B 134 - 347 Lot and premises mortgaged by Philip Rogers to George Hoffman 3/7/1825 (conveyed by Baruch Fowler, trustee, to Philip Rogers 11/27/1816).

- 349 Decreed to be sold 1827




Lot #49 E. side of Hanover Street

B 105 - 127



"Lot #49" Fells Point (being part of "Fells Prospect") on or near Philpot St. E. 60 ft., W. to the river

- B 142 566 &c. Conveyed by James Fortune to Wm. Wyse Feb. 17, 1801, who died in 1814.
 - 537 &c. Rachel, widow, John M., Wm. A. and Eliza Wyse assigned their int. to George Riston May 16, 1822



"Lot No. 49" part - W. side Jones Falls on Calvert St. (18 x 30 ft.)

B 148 - 390 &c Sold to Joseph Goldthwait by John
Denny Oct. 23, 1810. Assigned in
trust to Isaac Dorsey May 2, 1818.
- 392 Assigned in trust to Isaac Phillips
Oct. 16, 1826.


- 425 Cancelled July, 1832



"Lot #49" - Philpot St.

B 138 - 293 3/8 sold to Geo. Riston 1829


Fells Point, Baltimore City



Lots #49, 50, 51 and 52

Situate on the West side of Caroline St. & Hammonds
Alley

B 105 - 72



"Lots 49, 50, 51, 52, 53, 54 & 55"


B 175 - 70

1848



1795, Lot 50,


B 48- 312,



"Lot # 50"


B 34 - 335

Of Eli Vallette.




Lot #50 West side of Hanover St.

B 105 - 127



"Lot #50 of Daniel Deady's R.E." - adj. Bond's Pleasant Hills

B 131 - 367, 368 Leased by Chris. Johnson, trustee
B 132 -235 of estate of Daniel Deady, to
Henry Greene 5/27/1809. Ground
rent allotted to Gunning F. Bedford
2/5/1827




B 153 - 240, 241 &c Assigned to James Long by Andrew Buchanan Nov. 25, 1795.

Conveyed to Joseph G. J. Bend & Wm. Wilson October 5, 1803.


- 257 Sold to Marcus Denison December 3, 1834



- "Lots $#50\frac{1}{2}$ and 51 of Fells Point" Philpot St. to the water
- B 134 347 Conveyed by George Wells to Philip Rogers 8/18/1770 and mortgaged by said Rogers to George Hoffman 3/7/1825
 - 349 Decreed to be sold 1827



Lot # 51 S. W. corner of Baltimore St.
B 108 - 387, 415




"Lot #51" 36 ft. S. from S.W. corner of Baltimore & South Sts. along South St. 25 ft., W. 63 ft., N. 11 ft., E. 18 ft., N. 14 ft. and to beginning.


B 114 - 27 &c. Conveyed to Robert Aitken from Jacob Mohler 9/27/1818 and Michael M.

Morton and wife 6/1/1818. 4 granted by said Aitken to James Taylor 3/1/1819


(next)



- B 114 19&c.Mortgaged by Robert Aitken to Elias Glenn 6/2/1818
 - 26 Sold to David Burke 4/3/1821




B 43 - 397 West side of Courtland St. Part of "Coles Harbour" or "Todds Range".



Lot #51 and 52


West side of Hanover St.

B 105 - 119



Lots #51, 52, 53, 54 Located on West side Liberty and McElderry Sts.

B 105 - 423



Lot 52,

B 44- 349,


40 acres,



"Lot #52" W. side Jones Falls
- Franklin Lane (35 x 38 ft.)

B 137 - 259 &c. 2/3 conveyed by John H. Speck to Wm. A. Speck 3/23/1820. Mortgaged by Wm. A. Speck to Ashton Alexander 5/17/1820

- 265 Descended to Wm. A. & John H. & widow of Henry Speck as heirs of Henry. Said widow married Wm. Southard, who both assigned their int. to John H. Speck 3/27/1801



1832 "Lot #52" part - 3\frac{1}{4} acres
- Whetstone Point


B 145 - 97 Part of R. E. of George Poe sold to Philip R. J. Frieze



"Lot #52 of John O'Donnell's R. E. "
- S. E. cor. of Water & Frederick Sts.

B 148 - 76, 81 R. E. of John O'Donnell allotted to
Elliott O'Donnell 1815 and conveyed
by him in trust to Columbus and John
May 3, 1823.


- 96 Voided as to John O'Donnell 1832



"Lot #52" part - Water St. at corner of same and Franklin Lane

- B 120 358 &c. Conveyed by James Hutchins to Henry Speck 5/10/1794. Mortgaged by Wm. A. Speck to John Gould 5/31/1820
 - 360 &c., 367 &c. Mortgaged from Wm. A. Speck to John Gould 7/10/1820; 11/16/1820
 - 369 Mortgaged from Wm. A. Speck to John Gould 6/5/1821.

(next)



B 120 - 373 &c. Mortgaged assigned by John Gould to John N. Woodward 11/10/1821

- 386 Sold to John Hillen 10/21/1822
- 389 Set aside 7/16/1823
- 390 Sold to John N. Woodward 8/21/1823
- 394 Set aside 10/22/1823




1844

"Lot No. 52"


- S.E. corner of Water & Frederick Sts.

B 163 - 841




"Lot #52" part - S. side Water St.

- B 120 364 &c. Assigned by James Hutchins to Henry Speck 6/2/1795. Mortgaged by Wm. A. Speck to John Bould 9/4/1820
 - 367 &c., 369 &c. Mortgage from Wm. A. Speck to John Gould 11/16/1820, 6/5/1821
 - 373 &c. Assigned by Gould to John N. Woodward 11/10/1821 (next)



- B 120 386 Sold to John Hillen 10/21/1822
 - 389 Set aside 7/16/1823
 - 390 Sold to John N. Woodward 8/21/1823
 - 394 Set aside 10/22/1823



"Lot No. 52" part of
- fronting 25 ft. on N. side Water St.,
N. 80 ft., W. 25 ft. to Lot 51, South
on that lot to beginning

B 157 - 771



Lot #53 Baltimore City

- B 106 39 Property agreed to be sold by Mathew Steene to Edwd. McCabe 1810
 - 40 Situate on the N. side of the road to the city of Washington and the nearest to the city of Balto.
 - Al




B 34 - 220

Of Richard Rogers.




B 43 - 406 Courtland St. and Beaurand Lane. Part of "Coles Harbour" or "Todds Range".




Lot #53 Situate on Caroline and Fleet Sts.

B 105 - 82




Lot #53 West side of Hanover St.


B 105 - 127



B 41 - 627 Fells Point (Owned by Nicholas Slubey)




B 43 - 406 St. Paul Lane and St. Paul Street. Part of "Coles Harbour" or "Todds Range".




Lot #54 South side of Conewago St.

B 105 - 119




Lot #54 Situate at the S.W. Intersection of Caroline and Fleet St.

B 105 - 72




Lot #55, 56 and 57 Situate on Petticoat Alley and Hammonds Alley

B 105 - 82




Lot #55 Liberty St. & Necessity
Alley

B 105 - 434



Lot #55, and 56 S. side of Conewago St.

B 105 - 120




B 43 - 397 North side of St. Paul St. Part of "Coles Harbour" or "Todds Range".



Lot #56 Liberty St. & Necessity Alley


B 105 - 624



"Lot #56 of John O'Donnell's R. E." - North side Pratt St., E. 1382 ft. from Frederick St.

B 148 - 76, 81 Leased by John O'Donnell to Simon Sheehee, being part of R.E. of said John O'Donnell allotted to Elliott O'Donnell 1815 and conveyed by him in trust, to John Jr. & Columbus May 3, 1823.

- 96 Voided as to John O'Donnell 1832



1844

"Lot No. 56"


- North side Pratt St., East 138 ft. 6 in. from Frederick St.

B 163 - 841



"Lots #56, 57, 58, 59, 60, 61 and 62 of Henry Stevenson's real estate called "Salisbury Plains" - fronting on the N. side Parnassus Hill St. and running back 90 ft. to Stevenson Alley

B 133 - 689 &c. To be held by Cosmo G. Stevenson under deed of partition between him and Thomas K. Carroll and wife 6/7/1825.



B 37 - 349

Of Thos. Harrison.



1796


"Lot # 57 In Baltimore"

B 37 - 369


Of Wm. Adams.



Lot #57 E. side of Forest Lane
B 105 - 128 Part of original Town lot #159
Baltimore




B 43 - 406 South side of Beaurand Lane. Part of "Coles Harbour" or "Todds Range".




Lot #57 Liberty St. & Necessity Alley

B 105 - 624



"Lot #57 - Fells Point" part

- B 117 231 Part of real estate of John Bond deceased. Ground Rent sold to Wm. Weatherly 3/22/1796
 - 256 Sold by Sheriff to Wm. Matthews 9/15/1785.
 - 259 &c. Granted by Wm. Matthews to Josias C. Hall 9/16/1785



"Lot #57" - at N.W. cor. of Charles and Madison Sts. - N. 160 ft. to lot 58, W. on lot 58 150 ft. to Morton Alley, on said alley S. 160 ft. to Madison, and on Madison East to beginning

B 151 - 23, 24 R.E. of John E. Howard allotted to Geo. Howard June 2, 1829; Mortgaged to Thomas Edmondson, Jr., April 22, 1830. (over)



1833 "Lot #57" - at N.W. cor. of Charles and Madison Sts. -

B 151 - 31 Part sold to Samuel D. Walker (30x160)
- 32 Two parts sold to Samuel O. Hoffman
(30 x 160 and 60 x 160 ft.)



"Lot #57 of Daniel Deady's R.E."

B 131 - 395, 396 Part assigned by David Williamson to Daniel Deady 2/4/1795 and other part assigned by Peter Fowble and Christian Wine to Daniel Deady 7/6/1793. Alotted to Henrietta A. Bedford 2/5/1827




"Lot #58 of John O'Donnell's R. E." North side Pratt St., E.1112 ft. from Frederick St.

B 148 - 76, 82 Leased by John O'Donnell to David
Allmond May 21, 1800, being part of
said O'Donnell's R.E. allotted to
Elliott O'Donnell 1815. Conveyed
in trust by Elliott to John and
Columbus O'Donnell May 3, 1823.

- 96 Voided as to John O'Donnell 1832



B 43 - 397 Courtland St. Being part of "Coles Harbour" or "Todds Range".



Lot #58 Situate on Aliceanne and Caroline Sts.

B 105 - 73




1839 "Lot No. 58" E. side South St.

B 155A - 260 Contracted to be Sold by Nicholas
Cornelius to Jeremiah Tittle 1832;
Granted by Richard Benson to Nicholas
Cornelius 1809; Decreed to be conveyed to Jeremiah Tittle




Lot #58 E. side of Forest Lane

B 105 - 128




B 105 - 622



"Lot No. 58"

- North side Fratt St., E. 1112 ft. from Frederick St.


B 163 - 841



Lot #58 Thames St. on Fells Pt.

B 107 - 395 Owned by Wm. Weatherby Sr. Sold to James Biays

Balto. City



Lot #59 S. side of Barnit's Street

B 105 - 120



B 105 - 564




Lot #59 West side of Caroline St.

B 105 - 82



1842 "Lot No. 59" part of - E. side Jones Falls


B 158 - 180



"Lot # 59"

B 34 - 405


Of Thos. Harrison.



"Lots # 59 & 60"

B 34 - 654

Of John McFaden.




Lot #60 South side of Barnitz Street B 105 - 128 Part of Town Lots #159 and 160



Lot #60


B 43 - 128 Formerly called Great Lot #1

Ulster Co. N.Y.




Lot #60 Liberty St.

B 105 - 596




Lot #60 Fleet St. and Aliceanna


B 105 - 83



Lot No. 61 North side of Barnits Street B 105 - 129 Part of Town Lots #159 and 159




B 105 - 579




"Lots Nos. 61 and 62" 1/2 of
- beginning at corner of S.E. side of
Thames St. and N.E. side of Bond St.

B 155A - 23 Willed to George & Henry Patterson in Trust 1836




1836 "Lots Nos. 61, 62, & 63" 1/2 of - S.E. side of Thames St. (formerly Fell St.)

B 155A - 22 Willed to Henry Donnel Hunter in Trust




Lot #61 and 63 Situate on Fleet St.

B 105 - 73



B 105 - 599




Lots No. 62 and 63 North side of Barnits St.

B 105 - 129




Lot #62 Fleet St. & Petticoat Alley

B 105 - 83




- "Lots #62, 63, 74, 65 & 66"
 W. side Cathedral St., N. side Bishop St.
- B 129 289 Real estate of which Janetta R. Stevens died seized of in 1821
 - 299 Bequeathed to Janetta Davidson and Mrs. Eliza Geddes by Janetta R. Stevens 1817
 - 301 Plat
 - 306 Part of lot #66 sold to Geo. Wells, Lots 62, 63, 64 and 66 and #65 being part of leasehold sold to Thomas H. Hall 6/18/1825

Annapolis



1833 "Lot No. 63"


B 148 - 622 Leased to John Lynch



1801


Lot #63 Liberty Street

B 105 - 512




Lot # 63 on New Forrest Road
B 108 - 93 Ment.

Baltimore Co.




"Lots #63, 64 and 65 of Henry Stevenson's real estate called "Salisbury Plains" - fronting on N. side Stevenson St.


B 133 - 689 &c. To be held by Cosmo G. Stevenson under deed of partition between Thomas K. Carroll and wife and Said Stevension 6/7/1825



B 43 - 398 East side of Courtland St. Part of "Coles Harbour" or "Todds Range".




B 105 - 560




Lot #64 Situate on Baltimore St. and German Lane

B 105 - 74




Lot #64 West side of Charles St. and South side of Barnits Street

B 105 - 120



B 43 - 405 East side of Courtland St. Part of "Coles Harbour" or "Todds Range".




B 105 - 633




1832 "Lot No. 65" South side Second St.

B 148 - 83



1833 "Lot No. 65"

B 148 - 622 Leased to Margaret McAllister
Baltimore City



Lot #65 South side of Baltimore St.

B 105 - 83 Being part of Lot #30 in the original Baltimore Town




1796

"Lot # 65 Of Jones Farm"

B 36 138

(Part 2)

Of Francis Dawes.



Lot #66 South side of Baltimore St.


B 105 - 84



"Lot #66" part
- W. side Jones Falls

B 120 - 203 &c. Leased by Robert Oliver to Walter Thecker 5/19/1813. Mortgaged by said Theker to Stewart Brown 6/12/1813

- 201 Mortgaged by Walter Thecker to John Kipp 3/19/1818
- 211 Sold to Stewart Brown 5/13/1822




"Lot #66" at N.W. cor of Cathedral and Madison Sts. - N. on Cathedral 247 ft. to S. side Richmond St., N.W. on Richmond 195 ft. to Plover Alley, S. on said alley 377 ft. to Madison St., E. on Madison 150 ft.


B 151 - 23, 24 R.E. of John E. Howard allotted to George Howard June 2, 1829.

Mortgaged to Thomas Edmonson, Jr.

April 22, 1830



- "Lot No. 66" part of West side Jones
 Falls at No. side Second St.
- B 154 4 Mortgaged to Wm. B. Bond March 13, 1834 by Amos West. Transferred to Amos West by Stewart Brown April 4, 1826




1801, Lots 67,68,69,

B 47-264, Fronting on York Street




B 43 - 407 Calvert St. at St. Paul. Part of "Coles Harbour" or "Todds Range"



Lot #67 Situate on Baltimore St.


B 105 - 74



"Lot No. 68 of John O'Donnell's R. E." - N. side Conowago St. (being part of Lot #161)

B 148 - 76, 82 Demised by John O'Donnell to Robert
Carey Long March 12, 1803. Allotted
to Elliott O'Donnell 1815 and conveyed by him in trust to John and
Columbus O'Donnell May 3, 1823.


- 96 Voided as to John O'Donnell 1832




1844 "Lot No. 68"

- North side of Conowango St.

B 163 - 841




B 105 - 553




Lot #68 Situate on the E. side of Hanover St.

B 105 - 74




B 43 - 398 West side of Calvert Street. Part of "Coles Harbour" or "Todds Range".



Lot #69 East side of Hanover St.


B 105 - 84



"Lot #69" fronting 120 ft. on George St. to the water (except 50 ft. on Market St. by 60 ft. depth)

- B 138 395 &c. Mortgaged by David Burke to the Franklin Bank of Baltimore Feb. 12 1827.
 - 398 &c. Mortgaged by David Burke to Philip Moore March 13, 1826

Fells Point, Baltimore City



"Lot #70" on N. E. side High St. in Old Town, 191 ft. N.W. from North St., N.W. on High $72\frac{1}{2}$ ft., to Lot 71, N.E. on #71 165 ft., etc.

B 138 - 220 &c. Conveyed by Ebenezer S. Thomas to
Lewis Foulk in trust June 16, 1827


- 225

Divided into three lots: 1 and 2

Divided into three lots: 1 and 2 sold to Robert Howard and 3 to Luke Ensor for his wife Eleanor, to be conveyed to Hannah Lemmon in trust for said Eleanor Ensor

Baltimore City

1829




"Lot #70" (being part of Lot #90 of John O'Donnell's R. E.) - fronting on Gay St. 4 perches and 10 perches in depth on Baltimore St.


B 148 - 76, 82 Demised by Thomas Harrison to Valentine Larsh July 1, 1754.

Allotted to Elliott O'Donnell 1815 and by him conveyed in trust to Columbus and John O'Donnell May 3, 1823.


- 96 Voided as to John O'Donnell 1832



B 43 - 407 West side of Calvert_St. Part of "Coles Harbour" or "Todds Range".



- "Lot #70" Fells Point
 Market St., fronting 20'2" by 60 ft.
- B 138 395 &c. Mortgaged to the Franklin Bank of Baltimore by David Burke 2/12/1827.
 - 398 &c. Mortgaged by David Burke to Philip Moore March 13, 1826




1843

"Lot No. 70"


- South side of Baltimore St.

B 163 - 241




"Lot #70 of land belonging to Trustees for the Poor" - W. side Howard St., 30 ft., W. 150 ft. to Garden St., etc.

B 173 - 957 Leased by John T. Brown to Beale Randall, J. Coates and T. R. Hand 4/22/1834




Lot #70 West side of Hanover St.

B 105 - 85




Lots No. 70 and 71 Liberty and Mc Elderry Sts.

B 105 - 428



1823 "Lot No. 71" North side Baltimore St.


B 148 - 84



B 43 - 124 North Street

1794

Lansingburgh, Allegany Co.




Lot # 71 and 72 Situate on the west side of Hanover St.

B 105 - 75



"Lot No. 72 of John O'Donnell's R. E." (being part of Lot #161) - North side Conowago St., 50 ft. from cor. of same & Forrest Lane (25 x 90'9")


- B 148 76, 82, 83 Leased by John O'Donnell to Geo.
 Callidon Feb. 5, 1801 and being part of
 said O'Donnell's R. E. allotted to Eliot
 O'Donnell 1815. Conveyed in trust by
 Elliott to John and Columbus O'Donnell
 May 3, 1823
- 96 Voided as to John O'Donnell 1832. Baltimore City



1844

"Lot No. 72" (Part of Lot 161)
- North side Conowango St., 50 ft.
from corner of same and Forrest Lane

B 163 - 842




Lot #73 South side of Conawago St.

B 105 - 75




"Lot #73 of John O'Donnell's R.E." (being part of Lot #161) - North side Conowago St.

- B 148 76, 82 Leased by John O'Donnell to John
 Denmead Feb. 7, 1801 and being part of
 said O'Donnell's R. E. allotted to Eliot
 O'Donnell 1815. Conveyed in trust by
 Elliott to John and Columbus O'Donnell
 May 3, 1823.
- 96 Voided as to John O'Donnell 1832 Baltimore City




"Lot No. 73" (part of Lot 161)
- North side Conowango St.

B 163 - 842




B 42 - 328 Leased to James Franklin by Thomas Harrison

Baltimore Town



Lots #74 and 75

B 105 - 75




B 43 - 279 Fairfax and Duke Sts.

Alexandria



1805 Lots #74, 75, 76, 77 and 78 East side of Liberty street at McElderry

B 105 - 423




"Lot No. 75" (being part of "Cole's Harbour" or "Todds Range") - W. side Calvert St., North 200 ft. from St. Paul St. - N. 26 ft., W. of same width 110 ft. to Park Lane.

B 145 - 101, 102 Conveyed to Andrew Clopper by Jacob and Mary Sperry Sept. 19, 1809. Mortgaged by Andrew Clopper to Warren Mfg. Co. Dec. 18, 1818. Assigned to Philip Moore January 3, 1821.

- 119 Sold to Margaret Smith, Caroline G. Peyton, Hannah and Susan Gover 1832

B. City




"Lot No. 75"

B 176 - 466




"Lot #75 of Henry Stevenson's real estate called "Salisbury Plains" - part, fronting 74 ft. on York Turnpike Road and 86'6" on Parnassus Hill St.

B 133 - 689 To be held by Cosmo G. Stevenson under deed of partition between him and Thos. K. Carroll & wife 6/7/1825



Lots 75,76,77,


B 47- 264, Fronting on Walker Street.



Lot #76 E. side of Forest Lane


B 105 - 85 Part of Lot #159

Baltimore, Md.




"Lot #76 (Letter A) of Henry Stevenson's real estate called "Salisbury Plains" - at corner of Parnassus Hill St. and alley

B 133 - 689 &c. to be held by Cosmo G. Stevenson under deed of partition between him and Thos. K. Carroll and wife 6/7/1825



Lot #77 East side of Forest Lane


B 105 - 85



"Lot #77" (being part of "Cole's Harbour" or "Todds Range) - W. side Calvert St., North 252 ft. from St. Paul St. - N. on Calvert 26 ft., and running back of same width, 110 ft. to Park Lane.

B 145 - 101, 102 Conveyed by Jacob and Margaret
Sperry to Andrew Clopper Jan. 21, 1811.
Mortgaged to Warren Mfg. Co. Dec. 18,
1818 and assigned to Philip Moore Jan.
- 119 3, 1821.
Sold to Wh. W. Taylor, who (over)

B. City



"Lot #77"

B 145 - 119 died before ratification. His interest assigned to Mary, his widow, by request of his representatives.



Lot #78 South side of Barnets Street

B 105 - 76



"Lot #78" part, W. side Gay St. 25 ft. from adjoining lot, etc.

B 121 - 866 &c. Leasehold assigned by Mary Gorsuch and others to Samuel Smith 4/24/1815

Mortgaged by him to Wm. Patterson,

John Donnell and John S. Smith


5/21/1819.

- 885 Sold to Hugh Finley 7/1/1823



"Lot #78" part, fronting 30 ft. W. side Gay St.


- B 130 537 Assigned to Geo. Sharp by Wm. Lovely 3/26/1811. Mortgaged by said Sharp to Edward Jenkins 5/28/1817.
 - 539 Mortgaged by Sharp to Peter Wikoff 6/28/1819
 - 545 Sold to Edward Jenkins 7/24/1826



"Lot No. 78" on N.E. side of Reisterstown Turnpike Road - 200 ft. S.E. from S.E. corner of said Road & Wilson St." (50' x 200')

B 162 - 610

Baltimore Co.




Lot #79 South side of Barnett Street
B 105 - 86 Part of Lots #160 and #159



"Lot No. 79" - on East side of No. Gay Street, opposite Odd Fellows Hall, fronting 24 ft. 8 in. on Gay St., 165 ft. East to Frederick St.

B 165 - 454

Sold to Edward Laroque



Lot #80 North side of Barnett St.


B 105 - 86 Part of lots #158 and #159



Lot #80 Friendship Street

B 105 - 507

1801



"Lot No. 80"
- W. side of Calvert St., 45 ft.
South from Pleasant St.

B 178 - 920



1801


Lot #81 Friendship Street

B 105 - 539



Lot #81 North side of Barnett Street

B 105 - 86




B 105 - 537




Lot #82 North side of Barnett St.

B 105 - 187




"Lot #82" part - 33 ft. on E. side Gay St., back 165 ft. to Frederick St.

B 173 - 955 Conveyed by Charlotte Randall and others to Beale Randall 4/5/1833




1798 Lots #83,84,170 and 225

B 43 - 336 Located in Hamburg, Prince Geo. Co. Now part of Washington, D. C.




Lot #83 West side of Charles Street
B 105 - 76 Part of the original Lot #1591



Lot #84 Friendship Street

B 105 - 532




"Lot #84 of Baltimore Company's Lands" 100 a 31 acres/

B 148 - 105, 106, 108 Sold by agreement from Robt. Bigham to Pres. & Directors of Aetna Company 1812, and conveyed to them Oct. 29, 1816. Previously purchased by agreement of Daniel Carroll of Duddington for 100 acres and paid for May 25, 1815. Whole parcel mortgaged by Robert Bigham to Fred. Johnson March 29, 1816.

- 129 31 acres decreed to be conveyed to

B. City Aetna Co.



B 43 - 210 Situate in Hamburg on Potomac River in Prince Geo. Co.




1793 Lots # 85 to 100 inclusive


B 43 - 398 - 407 - 399 West side of Pearl St.

Part of "Coles Harbour" or

"Todds Range".




B 105 - 626




"Lot No. 85" part of - East side Ensor St. at N.W. cor of whole lot, S. on Ensor (formerly Bridge) St. 26 ft., running East 100 ft., N. with Ensor 26 ft to No. boundary line of Lot 85, and W. on said line 100 ft. to Ensor St.


B 152 - 440 &c Sold to Hittel M. Auker



- 1834-6 "Lot #85" (distinguished on plat of Charles Rogers' ground) On East side of Bridge (now Ensor) St., at N.W. cor of Lot #86
- B 152 427 Location of two parcels sold as one lot to Nicholas Gilliard by Mary Hambleton Feb. 18, 1832.
 - 429 &c. Mortgaged to Randle H. Moale by Nicholas Gilliard Feb. 20, 1833.
 - 440 Part sold to Hittel M. Auker (see part of Lot #85.




B 105 - 573




1773 Lots #87 - 88 - 89

B 40 - 696 Fells Point




"Lot #87" part
- fronting on Baltimore St. 49 ft. and
extending back 66 ft.

B 117 - 183 Part of real estate of Jacob Myers, deceased, sold to David McMechen 9/15/1788. Under lease to Thomas Yates until 9/1/1790




"Lot #87" part
- fronting on Baltimore St. 81 ft. and on
Gay St. 66 ft.

B 117 - 183 Part of real estate of Jacob Myers, deceased, under lease to Thomas Yates until 9/1/1790. Sold to David McMechen 9/15/1788



"Lot #87" part
- fronting on Frederick St. 56 ft. and on
Baltimore St. 35 ft.

B 117 - 183 Sold to Thomas and Samuel Hollingsworth 9/15/1788 (being part of real estate of Jacob Myers, deceased, under lease to Thomas Yates until 9/1/1790)




Lot #87 Friendship Street 1801

B 105 - 556




Lot #87 (on a platt of Fells Point)

Liber 69, f. 291




1800 Lot #88 Beginning at Lot No. 87 on Friendship Street

B 105 - 505



1807 Let #88 (on a platt of Fells Point)


Liber 69, f. 291



"Lot No. 88" (38 x 80 ft.)

- E. side Jones Falls, 152 ft. from
Green & Bridge Sts., W. on Green St.
38 ft. to Lot No. 87


B 160 - 101



"Lot #89 of John O'Donnell's R. E." (being part of Lot #65) - S. side Second St., 65 ft. from N.W. cor. of whole lot, running S. parallel with Gay St. 66 ft. to Lot #64, E. with 2nd St. 15 ft., N. with Gay to 2nd St. etc.


B 148 - 76, 83 Assigned by Francis Sanderson to Elias Barnaby Oct. 26, 1773.

Part of R. E. of John Onnell allotted to Elliott O'Donnell 1815 and conveyed in trust to Columbus Baltimore City (over)




"Lot #89 of John O'Donnell's R. E."

B 148 - 76, 83 and John O'Donnell May 3, 1823.
- 96 Voided as to John O'Donnell 1832.




Lot #89 McElderry & Friendship Sts.

B 105 - 566




1807 Lot #89
(on a platt of Fells Point)

Liber 69, f, 291




"Lot No. 89" South side 2nd Street (part of Lot 65) - 65 ft. from N.W. corner of Lot 65, South with Gay St., 66 ft. to Lot #64

B 163 - 842




"Lot No. 90" (distinguished as Lot 70 of Baltimore Town Plat)
- Baltimore & Gay Sts. (4x10 perches)

B 163 - 842



B 105 - 631




"Lots Nos. 92, 93 and 94" - Smith and Williams Plat - E. side Calvert St., 150 ft. N. from N.E. corner of St. Paul and Calvert Sts., N. on Calvert 72 ft., E. 100 ft. to Pearl St., S. on Pearl 72 ft; and west to beginning

B 133 - 669 Mortgaged by George Williams to Cumberland D. Williams 10/22/1818.




"Lots Nos. 93, 94 and 95" - Fells Point, at N.E. cor. of George & Wolfe Sts., bounded by Wolfe St., Lancaster Alley, the water, and George St.

- B 113 427 Sold by Fred. Mackubin to John Craig and John Barron, Jr. 12/1/1815
 - 430 Mortgaged by Craig and Barron to said Mackubin 12/14/1815
 - 439 Sold to Luke Tiernan 1/17/1822




- "Lot No. 94 of R.E. of David Williamson"
 Bounded by Market, Hampstead Hill and
 Pitt Sts., and Argyle Alley
- B 153 46 Conveyed by agreement to Henry Herring by Geo. W. Williamson 1833.
 - 47 Mortgaged to James Bell by Henry "Feb. 11, 1834.
 - 54 Sold to Britain Chase Dec. 1, 1834.
 - 62a Plat
 - 71 &c Mortgaged to Israel Smith Feb. 11, 1834. (next)




"Lot No. 94 of R.E. of David Williamson)

B 153 - 74 Assigned to President and Directors of the Bank of Md. by said Smith March 15, 1834.




"Lot No. 94" (distinguished as Lot No 115 of Baltimore Town Plat) - Bridge Street

B 163 - 843



"Lot No. 95" - High Street


- B 140 464 Being part of real estate Samuel Owings died seized.
 - 466 Samuel B. Owings of Samuel assigned his int. to Abraham H. Cohen Feb. 6, 1822.
 - 490 Sold by Abraham H. Cohen to Mary Owings widow, July 24, 1822.



- "Lot No. 97 of David Williamson's R.E."
 Bounded by Hampstead Hill St. 47 ft.,
 235 ft. on Pitt St. and 405 ft. on Argyle
 Alley
- B 153 46 Conveyed by agreement to Henry Herring by Geo. W. Williamson 1833.
 - 47 Mortgaged to James Bell by Henry Herring Feb. 11, 1834.
 - 54 Sold to Britain Chase Dec. 1, 1834
 - 62a Plat

Baltimore City

(next)



1834 "Lot #94 of David Williamson's R.E."


B 153 - 71 &c Mortgaged to Israel Smith Feb. 11, 1834.

- 74 Assigned to President and Directors of Bank of Md. by said Smith March 15, 1834.




"Lot No. 97" (distinguished as Lot 109 on Baltimore Town Plat)

B 163 - 843




- "Lot No. 98 of David Williamson's R.E."
 Bounding 25 ft. on Ann St. and 10 ft.
 on Orleans St.
- B 153 46 Conveyed by agreement to Henry Herring by George W. Williamson 1833.
 - 47 Mortgaged to James Bell by Henry Herring Feb. 11, 1834.
 - 54 Sold to Britain Chase Dec. 1, 1834
 - 62a Plat
- 71 &c Mortgaged to Israel Smith by Henry B.City Herring Feb. 11, 1834 (next)



"Lot #98 of David Williamson's R.E."


B 153 - 74 Assigned by Israel Smith to President and Directors of the Bank of Maryland March 15, 1834



- 1834 "Lot #100 of David Williamson's R.E."
 on N. side Orleans St. 22 ft. on
 Market St. and 456 ft. on Orleans St., etc.
- B 153 46 Conveyed by agreement to Henry Herring by Geo. W. Williamson 1833.
 - 47 Mortgaged to James Bell Feb. 11, 1834.
 - 54 Sold to Britain Chase Dec. 1, 1834
 - 62a Plat
 - 71 &c Mortgaged to Israel Smith by Henry Herring Feb. 11, 1834

Baltimore City

(next)



"Lot #100 of David Williamson's R. E."

B 153 - 74 Assigned by said Smith to President and Directors of Bank of Maryland March 15, 1834




B 43 - 399 S. W. intersection of St. Paul and Pearl Sts. Part of "Coles Harbour" or "Todds Range".




"Lot No. 102" - West side Jones Falls

B 163 - 241



"Lot No. 103" - East side Frederick St. - 66 ft. South from Baltimore St.

B 163 - 242, 244




B 43 - 403 North Side St. Paul St. Part of "Coles Harbour" or "Todds Range".



"Lot No. 104"

- S.E. corner of Baltimore & Frederick

B 163 - 230, 244




1793 Lots #105,106,107,108, 109 and 110

B 43 - 408 East side Calvert St. Part of "Coles Harbour" or "Todds Range".



Lot #105 Philpot and Queen Sts. Fells Point

B 39 - 402




"Lot #105 of John O'Donnell's R. E." North side Baltimore St., 88 ft. 2 in. W. from N.W. cor. of Baltimore & Gay Sts.

B 148 - 76, 84 Allotted to Elliott O'Donnell 1815.

Conveyed in trust to John and
Columbus O'Donnell May 3, 1823.

Voided as to John O'Donnell 1832



"Lot No. 105" North side Baltimore St. - West 88 ft. 2 in. from N.W. corner of same & Gay Street

B 163 - 843



Lot #106 Friendship and McElderry Sts.

B 105 - 588



"Lot #106 of John O'Donnell's R. E." (being part of Lot #71 of Baltimore) - North side Baltimore St., W. 66 ft. 2 in. from Gay St.

B 148 - 76, 84 Allotted to Elliott O'Donnell 1815.

Conveyed in trust to John and
Columbus O'Donnell May 3, 1823.


- 96 Voided as to John O'Donnell 1832



1844


"Lot No. 106" (Part of Lot 71 of Baltimore Town Plat) - North side Baltimore Street, West 66'2" from Gay Street

B 163 - 843




Lot # 107 Philpot St.

B 108 - 315 Ment.




"108 Philpot St."

B 141 - 55 One moiety to house and lot bequeathed by Philip Sindall to his daughters Rachel and Susannah




"Lot No. 108" ½ of
- E. side Frederick St., 33 Ft. on Fredk.
extending E. 165 ft.

B 157 - 654



Lot # 108 Fells Point (1/8 of an acre)


B 108 - 315



"Lot #108"


- N. side Pratt St. one door W. from South Street

B 164 - 515 Real estate of Jacob Grafflin, tenanted by Peter Kernan and Messrs. Middleton & Dorsey. Sold to Peter Kernan 3/27/1844



1831 "Lot #109" part of - Frederick St.

B 144 - 530 See Lot #111




"Lot No. 109" (being Lot #97 of John O'Donnell's Real Estate)

B 148 - 76, 84 Demised by Thos. Harrison to Wendal Bright Jan. 21, 1760.


Allotted to Elliott O'Donnell 1815 and conveyed in trust to John and Columbus O'Donnell May 3, 1823.

- 96 Voided as to John O'Donnell 1832



Lot # 109 Queen St.


B 108 - 315



1848

"Lots No. 109 & 110"
- Frederick Street


B 174 - 378




Lot #110 Aisquith and McElderry Sts.

B 105 - 562

Baltimore




- "Lots Nos. $110\frac{1}{2}$ and 111 of Fells Point" Philpot St.
- B 134 347 Conveyed by George Wells to Philip
 Rogers 8/18/1770 and mortgaged by
 said Rogers to George Hoffman 3/7/1825
 - 349 Decreed to be sold 1827




"Lot #111 of Bowleys & Yates Addition to Baltimore Town" being part of "Todds Range" - E. side Jones Falls, fronting N. side Queen St. extended, E. 76 ft. from Columbia St. (25 x 93 ft.)

B 121 - 151 &c. Conveyed by Daniel Bowley and
Thomas Yates to Enoch Betts
12/16/1801. Mortgaged by Enoch
Betts to Union Bank of Md. 3/24/1819
(next)




- B 121 156 Conveyed by Enoch Betts to Elizabeth Ball (now wife of said Betts) 3/17/1819
 - 180b Sold to Wm. Price 12/15/1821




"Lot No. 111" (Southern half)
- Frederick St.

B 144 - 528 Assigned by John Patterson to James Carningham August 9, 1802



- 1835 "Lot No. 111" Ensors Town
 on Ensor St. (now Britain)
- B 154 163 Conveyed by C. Carroll of Carrollton to John Schunck October 20, 1803. Granted by John Schunck to Philip & Jacob Schunck of John July 13, 1822. In possession of John Bouldin, Surveyor
 - 161 Philip died June 1835 leaving a widow, Elizabeth, Margaret and Joseph his heirs and representatives



1843


"Lot No. 111" ($\frac{1}{2}$ part) - 33 ft. on East side Frederick St., extending easterly 165 ft.

B 162 - 697, 701

Sold to George Brown




B 43 - 399 West side of Pearl St. Part of "Coles Harbour" or "Todds Range".



B 35 - 326


Of Christian Baker.




"Lot #112" part - Bridge St.

B 120 - 414 &c. Leasehold property assigned by John McCallister and Elias Botner to Abrham. Davidson 8/24/1799 and by said Davidson to Nathan G. Bryson 8/7/1801. Mortgaged by Nathan G. Bryson to Mary Crummer 11/11/1817.

- 423 Sold to Philip P. Eckle 5/27/1822



B 43 - 409 Calvert and New Church Sts. Part of "Coles Harbour" or "Todds Range".



"Lot #113 part, at Philpot and Thames St., 35'8" on Thames to a post 5 ft. S. of a house where Jane Carter heretofore resided, etc.

Mayer in trust Oc. 18, 1826. Burke conveyed his equity of redemption and remaining interest to James Forbes (Assigned to said Burke by Richard Bishop and Elizabeth, his wife, Aug. 31,1798)
- 260 Sold to John Lee 1829

B. City


B 138 - 246, 248 Mortgaged by David Burke to Chris



"Lot #115" part of (being Lot #94 of John O'Donnell's Real Estate) - bounding on Bridge St.


B 148 - 76, 83 Leased by Thos. Harrison to Melchor Keener July 19, 1763. Part of John O'Donnell's R. E. allotted to Elliott O'Donnell 1815 and conveyed in trust to Columbus & John 1823.

- 96 Voided as to John O'Donnell 1832



"Lots 115, 116 and 117" - N.E. corner Duke & Columbia Sts., bounding on Duke St. 90 ft. to Enoch Betts lot, etc.

- B 114 3 &c. Leasehold mortgaged by Lewis Hart to Levi Hollingsworth 3/20/1816 (being lots leased by Samuel H. Bowley to said Hart for 99 yrs.)
 - 1 Assigned by Wm. Snuggrass, trustee, to Jacob Walsh 5/29/1817
 - 17 Decreed to be sold 12/15/1820




B 43 - 409 Pearl and New Church Sts. part of "Coles Harbour" or "Todds Range".



"Lot #116" at N. E. corner of Gay and Harrison Sts.

B 142 - 1003 &c. Conveyed by James Glasgow to
Lewis Gross and Jacob White Nov.
6, 1809. Gross's int. conveyed
in trust to James Thompson, Hugh
Boyle and Alex. Kirkland Jan. 26,
1829.


Harrisons Marsh, Baltimore City



B 43 - 400 North side of New Church St. Part of "Coles Harbour" or "Todds Range".




1804



"Lot #118 in Harrisons Marsh"

- B 115 11 Sold by Wm. Thompson and Standish Barry to John White 4/1/1815. Assigned by said White to Abraham White 7/7/1818.
 - 24 Decreed to be conveyed to Abraham White 4/1/1820




"Lot #119 - Harrison Marsh"

- B 115 14 &c. Conveyed (thru bond) from Wm.

 Thompson and Standish Barry to Lewis
 Gross and Jacob White 4/1/1815.
 - 75 Decreed to be conveyed from children of John Thompson to aforesaid White and Gross 4/1/1820




B 105 - 551



"Lot #119"


B 142 - 1003 &c. Conveyed to Lewis Gross and Jacob White by Standish Barry &c. April 22, 1820. Granted in trust by Lewis Gross, for his int., to James Thompson, Hugh Boyle and Alex. Kirkland January 26, 1829

Harrison's Marsh, Baltimore City



1793 Lots #119, 120,121, 122, 123, 124, 125, 126, 167,168,169,170,171,172,173,174 175,176


B 43 - 400,409,410 East side of Pearl St. Part of "Coles Harbour" or "Todds Range".



"Lot #123 - Pitt St., 30 ft. from #122, S. on Pitt 30 ft. to #124, on 124 to Wolfe St., on Wolfe St., 30 ft. to beginning

B 116 - 76 Mortgaged by John Price to John Lee
5/2/1817 (being lot conveyed by Fred.
Mackubin and wife to John Price 2/24/1814)
- 80 Decreed to be sold 3/27/1820

Fells Point, Baltimore



1804 Lot #124 Friendship & MCElderry Sts.

B 105 - 503



1804 Lot #125 Friendship Street


B 105 - 628




1803 Lot i

Lot #126 Friendship Street

B 105 - 541




B 43 - 410 Pearl and St. Paul Sts. Part of "Coles Harbour" or "Todds Range".



1793 Lots #129,130,131,136 and 166

B 43 - 401 N. E. intersection of "Pearl St. and St. Paul St. Part of "Coles Harbour" or "Todds Range".



"Lot #131" - N.W. cor. of Centre and Cathedral Sts. - No. on Centre 150 ft. to Plover Alley, No. on said alley 125 ft. to 12-ft. alley, on S. side 12-ft. alley 150 ft. to Cathedral, S. on Cathedral 125'

B 151 - 23, 24 R.E. of John E. Howard allotted to Geo. Howard June 2, 1829. Mortgd. to Thomas Edmonson, Jr., April 22, 1830.



B 43 - 410 North and St. Paul Sts. Part of "Coles Harbour" or "Todds Range".



"Lot #132" on N.E. side Harrison St., 25 ft. to Jones Falls, 25 ft. to water and binding on same 25 ft.


B 142 - 1003 &c. Conveyed by James Calhoun to
Lewis Gross May 2, 1803. Granted in
trust to James Thompson, Hugh Boyle
andAlex. Kirkland January 26, 1829

Harrison's Marsh, Baltimore City




"Lot #133" Harrison St., N.E. side at S.E. corner of Lot 132 - S.E. on Harrison 25 ft. to Lot 134, on said lot to Jones Falls, and N.W. on falls 25 ft. and to beginning


B 142 - 1003 &c. Leased by Daniel Bowley to Lewis
Gross Sept. 30, 1796 and by Lewis
Gross to Peter Douglas Oct. 9,1828
Conveyed in trust to James Thompson, Hugh Boyle and Alex. Kirkland by said Gross January 26, 1829
Harrison's Marsh. Baltimore City



B 43 - 401-410-411 East side of Pearl Street. Part of "Coles Harbour" or "Todds Range".




- "Lot #141" 18\frac{1}{4} acres, 10 perches
 N. side Liberty Road
- B 138 20 Agreement of purchase from Richard Caton, attorney for Charles Carroll of Carrollton to Wm. Snuggrass Oct. 20, 1810. Said premises given as security for payment of purchase by said Snuggrass Dec. 26, 1812.
 - 25 Sold to John S. Gitting 1828



B 172 - 215


Fells Point, Baltimore City



"Lot #143 of Charles Rogers' R.E."
- fronting 40 ft. on Doctors Lane, S. at right angles 115 ft. to Lot #146


B 125 - 175 &c. Leased by Charles Rogers to John Sinnard 4/11/1799, who mortgaged same to Temperance M. Bowen 4/11/1799.

- 180 Decreed to be sold 10/19/1824



"Lot #143 Fells Point" part - W. side Broadway at S.E. cor. #159, fronting 33 ', W. 90', etc.

B 179 - 611, 629 &c., 633 &c. Conveyed by Wm. Chanceaulme, trustee, and others to Wm. Morris 4/1/1851. Leased by said Morris to Chanceaulme same date (being lot conveyed by Aquilla Johns to Peter Paduez or Peduezze 6/5/1799, who (next)



"Lot #143 Fells Point" part - W. side Broadway, etc.


B 179 - 611, 629 &c., 633 &c. devised said ground to his six children Agnes, John, Jacob, Wm.. Ezekiel and Francis, subject to dower. Agnes conveyed her interest to Robt. Ling 3/30/1829 which share became vested in Francis under deeds from Hannah Delany, widow of Robt. Ling, 6/14/1848 and Wm. Carpenter and others 9/13/1847 (next)



"Lot 143 Fells Point" part - W. side Broadway, etc.

B 179 - 611, 629 &c., 633 &c. Jacob & John died without issue, their shares going to rest of heirs. Agnes and her husband conveyed their interest to Francis 9/16/1847).


- 631 Francis Peduezze became entitled to interest of said Wm. and Ezekiel under deeds, one from Wm. & Ezekiel 8/10/1847; one from Wm. & wife 9/25/1847; and (next)



"Lot #142 Fells Point" part - W. side Broadway, etc.


B 179 - 631 other from Wm. Thompson, permanent trustee, and Thomas Thompson 10/15/1850. and one other from Ezekiel 3/18/1851. Catherine (widow of Peter Peduezze) conveyed her dower to Robert Ling. who on same date, viz. 8/2/1830 assigned it to Francis, who in turn conveyed 2/3ds to Wm. Chanceaulme, intrust for Amelia, 9/17/1850

(next)



"Lot #143 Fells Point"
- W. side Boardway, etc.

B 179 - 640 Ground rent sold to Geo. Morris Sept. 23, 1851



"Lot No. 143" - Thomas Street (form-3416 George St.)

B 172 - 186

Fells Point, Baltimore City




"Lot #144"


B 172 - 215.

1847

Fells Point, Baltimore City




B 43 - 402 North side of Pleasant St. Part of "Coles Harbour" or "Todds Range"



"Lots Nos. 150 & 151" E. side Harrison St. at corner of lot #152, N. on Harrison St. 50 ft., E. 50 ft., into Jones Falls, S. 50 ft. and W. to beginning


B 121 - 586 &c. Granted to John Carrere by Alex.

Jaffrey 6/10/1794. Mortgaged by
Carrere to Henry Messonier 6/2/1819.




"Lots Nos 152 & 153 of Harrisons Marsh"
- E. side Harrison St. for space of 50 ft.,
E. of same width to Jones Falls, binding
on waters of said falls, etc.


B 121 - 586 &c. Conveyed by Walter Roe to John Carrere 4/7/1794 and mortgaged by said Carrere to Henry Messonier 6/2/1819



B 43 - 411 Pearl and Pleasant Sts. Part of "Coles Harbour" or "Todds Range".




B 43 - 411 Pleasant and Pearl Sts. Part of "Coles Harbour" or "Todds Range".




1793


B 43 - 402-411 North side of Pleasant St. Part of "Coles Harbour" or "Todds Range".



B 43 - 402 N. W. intersection of North and Pleasant Sts. Part of "Coles Harbour" or "Todds Range".



B 43 - 403-404-413 East side of North St. Part of "Coles Harbour" or "Todds Range".




Lots #158, 159, 160 Charles St. and Forrest Lane

B 39 - 365


Baltimore, Md.




Lots No. 158, 159, 160 and 162 Baltimore Town
B 105 - 101 Owned by John B. Hammond
Baltimore



B 105 - 186




B 105 - 717



Lot #160 (E. side of Forest Lane)


B 106 - 274 Granted by deed dated 1801 from John McConnell to Richard Reysell & Jacob Gilliard

Balto. City




1798, Part of lot 161,

B 48-423, Conoway St. and Forrest Lane.



"Lot #161" part - W. side Charles St.

- B 123 260, 269 &c. Leasehold premises mortgaged by Leonard Wheeler to Geo. A. Stamp 4/30/1819.
 - 264 Assigned by Geo. A. Stamp to John White 9/6/1820
 - 273 Sold to Gideon Emory 2/5/1824



1823 "Lot #161" North side Conowago St.

B 148 - 82



1793

Lot #162 McClellands Alley and Conowingo St.


B 39 - 364



"Lot #162" N.E. corner of Fleet St. and Starr Alley (20 x 60')


B 116 - 52 &c. Mortgaged by Wm. Reeves to Thorndick Chase and John Snyder 7/29/1817.

- 54 Assigned by Snyder and Chase to Henry Davey 1/26/1818
- 63 Sold to Henry Davey 5/22/1820




"Lot #163" - Vulcan Alley, fronting 20 ft.

B 134 - 812 &c. Conveyed from John C. Richards to
Lewis W. H. Giese 1/6/1819 and
mortgaged by Giese to President
and Directors of Havre de Grace
Bank 12/8/1819
- 814
Decreed to be sold 1827



"Lot #163" - S.E. side Leaden Hall St.


B 138 - 266 Part of real estate of Lawson
Alexander sold to Greenbury B. Wilson
1829



"Lot #165" (S.E. addition to Baltimore Town) part - W. side Market St. 161'll" N. from N.W. corner of Market and Lancaster Sts. (18'1" x 200')

B 136 - 212, 214 &c. Mortgaged by Richard Reardon to Daniel G. Robbins 4/9/1825. Assigned by Daniel G. Robbins to Thomas R.P. Spence, but no written conveyance executed. Reardon assigned his equity and Spence transferred his interest to Stewart Brown and Wm. H. Freeman.

Fells Point, B. City (next)




B 136 - 220 Decreed to be conveyed by Wm. S. Corbin and Thomas R.P. Spence to Stewart Brown and Wm. H. Freeman 1828



"Lot #165" - Market St.


B 148 - 657

1833



Lot #168

Liber 70, f. 121



"Lot No. 169" - Fells Foint
- at S.E. corner of Wilkes and Wolfe Sts.,
bounding on Wilkes St. 44 ft. (44 x 60 ft.)

B 160 - 117



1802 Lot #171 Apple Alley and Market Sts.

B. 105 - 187

Baltimore




"Lots Nos. 173 & 29" part - at N.E. corner of brick house built by Ellen Burneston on W. side Hanover St. 85 ft. N. from N.W. corner of Lombard & Hanover Sts., thence running along wall of said house W. 90 ft., S. 27 ft., E. 90 ft. to Hanover, on Hanover to beginning so as to comprehend said house.


B 121 - 555 &c. House and lot conveyed in trust from John Chalmers and wife to Emanuel Kent 11/24/1808 - leased to Peter Wyant.

B. City

(next)



- B 121 555 &c. Mortgaged by Wm. Stansbury to Union Bank of Maryland 7/27/1822
 - 564 Stansbury's interest sold to Thomas Ellicott 10/21/1824




Lot #175, 179, 178, 182 Balto. Town
B 106 - 432

Balto. City



Lot #176 Balto. City

- B 106 64 Granted by Wm. Worman to John Lugenbell
 - 65 Beginning for the S. W. corner of Lombard & Hanover St.



Lot #176 Balto. City


- B 106 64 Granted by Wm. Worman to John Lugenbell
 - 65 Beginning for the same at the S.W. corner of Lombard & Hanover Sts.



"Lot #176" at S.W. corner of Lombard & Hanover Sts. (45 x 157 ft.)


B 121 - 513 &c. Conveyed by Bean S. Pigman to Jacob Lindenberger 7/18/1818 and mortgaged by Jacob and Fred. Lindenberger and George Hebb to Bolton Jackson 6/17/1819

- 522 Sold to Bolton Jackson 8/1/1823



"Lot #176" at S.W. corner of Lombard and Hanover Sts., fronting on Hanover 45 ft., W. $157\frac{1}{2}$ ft., etc.

B 134 - 937 &c. Acquired by Wm. Worman as a son of Andrew; confirmed to him by decree 2/2/41814. Mortgaged by said Worman to John Luganbeel 5/28/1816
- 942 Sold to Thomas L. Emory 1828




"Lot No. 182" - W. side Jones Falls, E. side Sharp St., N. 30 ft., E. until it intersects Lot #183, etc.

B 137 - 602 &c. Conveyed by Elisha Tyson to his son Elisha 4/19/1815. Mortgaged by Elisha, the son, to Union Bank of Md. 3/29/1826 - 605 &c. Mortgaged to Nathan & isaac Tyson

6/1/1826

- 610 Sold to Wm. Norris 10/4/1828



1793 Lots #182,183 and 185

B 43 - 413 St. Paul & North Sts. Part of "Coles Harbour" or "Todds Range".


Baltimore



"Lot #183" part - N. side Jones Falls at S.E. corner North & Forrest Sts. (22 x 100)


B 120 - 228 &c. Conveyed by Isaac Morris to Martin Bowers 11/5/1794. Mortgaged by Bowers to Wm. S. and John Cross and Stewart Brown 7/21/1820

- 232 Decreed to be sold 3/14/1822




1793 Lots #186 to 191, 195,196,197

B 43 - 403-412-413 East side of North Street. Part of "Coles Harbour" or "Todds Range".




"Lots Nos. 188 & 195" on Fells Point" - 210 ft. from corner of Aliceanne St. and Wolf St. N. 120 ft., E. to the water, S. 120 ft. to Aliceanna St., Etc.


B 119 - 310 &c. Conveyed thru bond from Wm. Bell and executors and executrix of John O'Donnell to Joseph and James Biays 11/6/1806. ½ granted by executors of Wm. Bell and of John O'Donnell to Joseph Biays 5/26/1818 (next)



B 119 - 319 Deed of 5/26/1818 decreed to be recorded and to have same effect as if it had been recorded within the prescribed time 10/9/1822




B 43 - 412 Pleasant and Holliday Sts. Part of "Coles Harbour" or "Todds Range".



1793 Lots #193 and 194

B 43 - 403 S. E. intersection of North and Pleasant Sts. Part of "Coles Harbour" or "Todds Range".



"Lot #198" - W. side Eutaw St. - 60 ft.
No. from N.W. cor of Eutaw & Saratoga W. 140 ft. to Long Alley, No. on Long
Alley 26 ft., East 140 ft. to Eutaw,
So. on Eutaw 26 ft.

B 152 - 18 R.E. of John Eager Howard allotted to Geo. Howard June 2, 1829. Mortgaged to Thos. Edmonson, Jr. June 2, 1832.


- 31 Sold to Nicholas L. Wood




B 43 - 412 North and Pleasant Sts. Part of "Coles Harbour" or "Todds Range".




B 43 - 402 North side of Pleasant St. Part of "Coles Harbour" or "Todds Range".




B 43 - 412 West side of Holliday St. Part of "Coles Harbour" or "Todds Range".



B 43 - 404 South side New Church St. Part of "Coles Harbour" or "Todds Range".




B 43 - 414 Calvert and New Church Sts. Part of "Coles Harbour" or "Todds Range".



B 43 - 404 West side of North St. Part of "Coles Harbour" or "Todds Range".




B 43 - 414 North side of New Church St. Part of "Coles Harbour" or "Todds Range".



"Lot #208" - N.E. corner of Paca and Saratoga Sts. - N. on Paca 80 ft. to 16t 209, E. on lot 209 140 ft. to Long Alley, S. on Long Alley 80 ft. to Saratoga, W. on Saratoga 140 ft.

B 151 - 23, 24 R.E. of John E. Howard allotted to Geo. Howard June 2, 1829. Mortgaged to Thos. Edmonson, Jr., April 22, 1830.

- 32 Sold to Christian A. Schaefer




Liber 71, f. 207

Baltimore Town-Philpits Addition



"Lot #223" at E. corner of Biddle and Cross Sts.


B 138 - 267 Part of real estate of Lawson Alexander sold to T. Tyson 1829



"Lot No. 223" - South side Baltimore St., 48 ft. E. from S.E. corner of Baltimore and Charles


B 158 - 533

Sold to Dr. Thomas Edmonson



"Lot #224" at N. corner of Russell and Cross Sts. - 66 ft.

B 138 - 267 Part of real estate of Lawson Alexander sold to Geo. Nelms 1829




1843

"Lot No. 224" - South side of Balto. St. - 32 ft. E. from S.E. corner of Baltimore and Charles Sts.


B 158 - 532

Sold to Dr. Thomas Edmonson



"Lot #225" at N. corner of Biddle and Cross Sts.

B 138 - 267 Part of real estate of Lawson Alexander sold to Joshua Dryden 1829



"Lot #225" - E. side Green St. - 53'4"
N. from N.E. cor. of Green & Saratoga Sts.
- N.W. on Green 26'8", E. 140 ft. to
Market Lane, S. on Market Lane 26'8", W.
to beginning.


B 151 - 18 R.E. of John Eager Howard allotted to George Howard June 2, 1829. Mortgaged to Thos. Edmonson, Jr., June 2, 1832.

- 31 Sold to Wm. Egerton





Lot #227


Liber 68, f. 456













B 41 - 723 Phillpots Point

Baltimore




"Lot #238" at N.E. cor. of Louisiana and Green Sts. - N. bounding on Green 80 ft. to 12-ft. alley, E. on said alley 50 ft., S. 80 ft. to Louisiana St., W. on said St. 50 ft.

B 151 - 21, 25 R.E. of John E. Howard allotted to George Howard June 2, 1829. Conveyed to Walter Ball June 2, 1832. Mortgaged to Thos. Edmonson, Jr. April 22, 1830



"Lots Nos. 241, 242, 243 of Fells Point"

- B 119 310 &c. Conveyed thru bond from Wm. Bell and Executors & Executrix of John O'Donnell to Joseph and James Biays 11/6/1806; ½ conveyed by Executors of Wm. Bell and of John O'Donnell to Joseph Biays 5/26/1818
 - 319 Deed of 5/26/1818 decreed to be recorded and have same effect as if it had been recorded within prescribed time 10/9/182




"Lots Nos. 244, 245 of Fells Point"
- Fleet St. E. 180 ft. from corner of same & Washington St., E. on Fleet 280 ft. to the water, bounding on water S.W. till it intersects a straight line from Fleet St. into the water 180 ft. from Washington St. etc.


B 119 - 310 &c. Conveyed thru bond from Wm. Bell and Executors & Executrix of John O'Donnell to Joseph & James Biays 11/6/1806.

Baltimore City

(next)




- B 119 310 &c. ½ granted by Executors of Wm. Bell and of John O'Donnell to Joseph Biays 5/26/1818
 - 319 Deed of 5/26/1818 decreed to be recorded and to have same effect as if it had been recorded according to law 10/9/1822




B 35 - 326

Of Christian Baker.




"Lots Nos. 247, 249, 251, 253 & 255 of Fells Point" - at corner of Fleet St. & Castle Alley, S. 300 ft. on Castle Alley to Wilkes St., E. 220 ft. on Wilkes St., N. 300 ft. to Fleet St., W. 220 ft. on Fleet to beginning

B 119 - 310 &c. Conveyed thru bond from Wm. Bell and Executors and Executrix of John O'Donnell to Joseph and James Biays 11/6/1806; ½ granted by Executors of Wm. Bell and of John Baltimore City (next)



Lot Nos. 252, 253, 254, 255, 256 & 231

B 106 - 370 Balto. Co.




1796 Lots #252, 253, 254, 255, 231 amd 256

B 41 - 172 Philpotts Point


(Owned by Nicholas Slubey)

Baltimore




Lot #252


Liber 68, f. 456



Liber 68, f. 456




Liber 68, f. 456




Lot #255

Liber 68, f. 456




Liber 68, f. 456



"Lot #277" - 132 ft. N.E. from E. corner of Ridgely and Cross Sts., 66 ft. N. on Ridgely


B 138 - 267 Part of real estate of Lawson Alexander sold to Geo. Nelms 1829



- 1834-6 "Lot No. 279" Harrison's Marsh
 bounded on N. by "Hawk" on East by
 Lot No. 278, on West by Lot 280 and on
 South by Walter St.
- B 152 106 Conveyed to Howard and Geo. W. Miller by Mary b. Smith May 29, 1821. Howard died in April 1833, his interest descending to his sons Lloyd M. Miller's children.


Baltimore City

(next)




1834-6 "Lot No. 279" - Harrison's Marsh (contin'd)

B 152 - 121 Sold to Josiah Small and George Ruckle




"Lots #280, 281 of Philpots Addition"
- E. side Jones Falls, at corner of S.E. side Duke St. and S.W. side Albermarle St., S.E. on Albermarle 53 ft., S.W. 80 ft. etc.

- B 130 399 Granted by Geo. Coulson to John W. Stump 3/7/1817
 - 401 Granted by said Stump to Wm. Bromwell, Jr. 3/7/1819.
 - 472 Decreed to be sold 1826



"Lots #312, 328, 345, 360 and 415 in Ridgely's Addition to Baltimore Town

B 138 - 266 Part of real estate of Lawson Alexander sold to Eton R. Patridge 1829




"Lots 313, 329, 346 and 416" in Ridgely's Addition to Baltimore Town - on S.E. side of Perry St.

B 138 - 266 Part of real estate of Lawson Alexander sold to Eton R. Patridge 1829




"Lot #314 in Ridgely's Addition to Baltimore Town" N.W. side Perry St., 66 ft. to three pronged branch

B 138 - 266 Part of real estate of Lawson Alexander sold to Greenbury B. Wilson 1829




Lot #329

Liber 71, f. 457




"Lots #330, 347, 362 and 417" - N.W. side Perry St., each 66 ft. front


B 138 - 267 Part of real estate of Lawson Alexander sold to George Nelms 1829



Liber 71, f. 457



Liber 71, f. 457



1796 Lots # 335, 336, 337, 338, 339, 359 360, 361, 362, 363


B 39 - 109


Baltimore




1796 Lots # 335 To # 363"

B 37 - 5 Of Bryan Philpot.















Lot #379

Liber 70, f. 394



Lot #400

Liber 70, f. 394





B 42 - 328

Baltimore Town




1795

"Lot # 404"

B 34 - 630

Of Valentine Murray.












B 43 - 305


Baltimore




















Lot #455

Liber 70, f. 394







"Lots 471 & 472"


B 180 - 171a Surrendered by Ebenezer Mackie to John Moale 8/14/1790 - 181 Leased by Richard Moale to said Mackie 1/9/1784




"Lot #508 of Richard Moale's estate" - 2 a, 3 roods, 20 perches - bounded by Lot #507, Fourth Lane, Lot #505

B 138 - 496 &c. Assigned by Abner Neale, Trustee for sale of real estate of Thomas Brotherton to Abraham Sellers March 20, 1812. Mortgaged by Sellers to Geo. and Jacob Lindenberger August 31, 1819.

(next)




B 176 - 794



"Lot #519 of Howard's Late Addn. to Baltimore Town - Liberty St., $154'10\frac{1}{2}"$ from S.E.most cor. of same and Lombard, fronting 18 ft.

- B 130 475 Leasehold property mortgaged by Theobald Fausz to Jacob Deems 1/12/1824.
 - 484 Assigned by Matthew Kessler to Theobald Fausz 7/7/1794 who mortgaged same to Fredk. Brower 7/1/1823.
 - 482 Decreed to be sold 4/11/1826



"Lots 523, 524" part (fronting 12ft.)

- B 137 602 &c. Conveyed by Elisha Tyson to his son Elisha 4/19/1815. Mortgaged by the son to Union Bank of Maryland 3/29/1826
 - 605 &c. Mortgaged from Elisha Tyson to Nathan & Isaac Tyson 6/1/1826




"Lot #552 in Howards Addition to Baltimore Town" part - N. side Camden St. at S.E. corner of Lot #551, binding on Camden 32 ft., N. 10 perches, etc.

B 121 - 728 &c. Leasehold property assigned by Thomas Cronmiller and Catherine Barkman, Admrs. of Peter Barkman to James McConkey 4/9/1805 and mortgaged by said McConkey to Moses Sheppard 5/29/1819

- 742 Mortgaged part sold to Moses Sheppard 4/7/1823

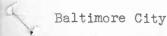
B. City




"Lot 576 of Thomas McEldery's Estate"

- Holland St.-No. side, 50 ft. from E. side Harford St., No. $90\frac{1}{2}$ ft. to So. side Monroe St., $12\frac{1}{2}$ ft., S. $90\frac{1}{2}$ ft. to Holland and on N. side Holland $12\frac{1}{2}$ ft. to Lot 577.


B 151 - 668 Conveyed to Wm. Lineberger April 19, 1825 by Basil Guest and assigned by Lineberger to Richard McKim April 27, 1825. (over)





1825-34 "Lot 567" - N. side Holland St.

B 151 - 670 Assigned by Richard McKim to John McKim, Jr., October 19, 1832.



"Lot #611" part

B 134 - 480 &c. Conveyed by Geo. Steigers and Saml. Lilly, executors of John Steigers, to Conrad Schultz 11/5/1814, who mortgaged same to F. L. E. Ameling 3/6/1819.

- 481 &c. Confirmation of mortgage 10/16/1809

- 506 Sold to Nathan Levering 1828



Liber 71, ft 191



"Lot #617 of Howards Addition to Baltimore Town" - 236 ft. E. from Howard St. on the N. side of Baltimore St., fronting 26 ft. to Cowpen Alley

B 134 - 603 &c. Lease assigned by Mary Raborg,
Admx. of Conrad Eiselin, to Thomas
Mummey, who mortgaged same to
President and Directors of the
Union Bank of Md. 8/14/1827.



"Lot #617 of Howards Addition" - 114 ft. from cor. of Baltimore & N. Liberty Sts., running West 72 ft. No. 50 ft. to Cowpen Alley, E. on Cowpen Alley 10 ft., S. 25 ft., E. 72 ft. to Liberty St. and on said St. to beg.

B 148 - 586 &c Devised to Rachel C. Jones (now Sequin) by Martha Willard. Assigned to said Willard by James Calhoun, Jr. June 26, 1804. Conveyed by Anne Claude Sequin & Rachel Charlotte, his wife, to Charles Le Bon in trust (over)




"Lot #617 of Howards Addition"

B 148 - 586 &c June 19, 1819.


- 589 Leased by A. C. & R. C. Sequin and Charles Le Bon to Charles Harrison July 12, 1827 for five years.

- 599 Michael Iamart substituted as trustee in LeBon's place January 2, 1833



Lot #619 Howards Late Addition to Balto. Town

B 107 - 460





1841


"Lot No. 627" - 40 ft. from S.W. corner of whole lot on Dutch Alley, E. on said alley 26 ft., N. 66 ft., W. 26 ft., South to beginning

B 156 - 482




Lot #634 Howards Late Addition to Balto. Town

B 107 - 459



"Lot No. 640 of Howards Late Addition to Baltimore Town" - at N.W. corner of Howard St. & Wagon Alley (29'3" x 71'3")

B 145 - 159 R.E. of Wm. Munday sold to John Hoffman 1832



Lot #640 Balto. Town
Saratoga & Howard Sts.

B 106 - 557 Situate in Howards late addition to Balto. Town




"Lot #641" part - W. side Howard St., 40 ft. N. from cor. of Howard & Lexington Sts. (20 x 74½ ft.)

B 180 - 1006 &c. Leased by Christopher Johnstone,
Trustee, to Samuel Jarrett 9/21/1808
for 99 yrs. Mortgaged by Jarrett
to John Daley 9/27/1831.
- 1008 &c. Assigned by Thos. Cradock to Danl.

Deady. Mortgaged by Saml. Jarrett to Joseph P. Grant & Benjamin C. Ward 6/8/1833

Balto. City Ward 6/8/183



"Lot No. 644" - W. side Howard St.
- at S.W. corner of Howard & Fayette Sts.,
S. on Howard 28 ft., W. 74 ft. 3 in., N.
28 ft. to Fayette, and E. on Fayette
74 ft. 3 in.

B 155A - 66 - 74 Sold to Wm. Abbott & Henry W. Hizer



"Lot #648" Lombard St., W. side 145' from corner of Howard and Lombard Sts. N. on Howard 20' to Cider Alley, W. $4\frac{1}{2}$ pchs., etc.


- B 129 518 Part of leasehold conveyed from Chas. Griffith to Hartman Elliott 8/16/1804.
 - 307 Decreed to be conveyed in trust from Thos. D. Johnston and wife to Geo. T. Dunbar and Saml. J. Donaldson 10/27/1825



"Lots Nos. 645, 646, 638, 639 and $\frac{1}{2}$ of 631 and 632 in Rogers Addition" - at N.E. corner of Burk & Water Sts., on Water St. to Rogers St., N. on Rogers 150 ft., W. to Burk St., S. on Burks St.

B 121 - 863 &c. Conveyed by David Stodder to James
A. Buchanan and Samuel Smith 9/23/
1795 and mortgaged by them to Wm.
Patterson, John Donnell and John S.
Smith 5/21/1819


- 889 Sold to Wm. Patterson 4/22/1824




"Lots Nos. 654, 655, 656, 657 and 658 of Rogers Addition" at corner of Water & Rogers Sts., S. on Rogers St. to the water, W. on the water to Burks St., N. on Burk St. to Water St., E. on Water St. to beginning

B 121 - 863 &c. Conveyed by John Swann et al to Samuel Smith, George Lindenberger and James A. Buchanan 11/24/1792.
Lindenberger conveyed his part to the other two 12/23/1794.

(next)



- B 121 863 &c. Mortgaged by Smith and Buchanan to Wm. Patterson, John Donnell and John S. Smith 5/21/1819
 - 889 Sold to Wm. Patterson 4/22/1824



B 41 - 523 Benjamin Howards Addition to Baltimore Town




Liber 71, f. 191




"Lot No. 665" - South side Fayette St.
42 perches W. from corner of Howard &
Fayette., W. on Fayette 41 ft., S. 28 ft.,
E. 41 ft., and North to beginning

B 155A - 66, 74 Sold to Wm. Abbott & Henry W. Hizer
Baltimore City




"Lot #669 (house #22)" on W. side Lombard St., $4\frac{1}{2}$ pchs. from corner of Howard and Lombard Sts. W. on Lombard 33', N. 160' to Cider Alley, etc.

- B 129 508 Part of leasehold estate of which Hartman Elliott died seized.
 - 507 Decreed to be conveyed from Thomas D.
 Johnston and wife, in trust for use of
 said wife to Geo. T. Dunbar and Saml.
 J. Donaldson 10/27/1825



"Lot No. 673" in Howard's late addition to Baltimore - $4\frac{1}{2}$ perches W. from corner of Howard and Camden Sts. W. on Camden 4 perches, N. to Bottle Alley, E. on said alley 4 pchs. and S. to beginning

B 142 - 596 &c. Granted by Margaret Trippe to
Andrew Brunner April 12, 1802, who
conveyed same to Peter Fowble, in
trust for his wife, Phebe, April
14, 1820



- B 142 600 &c. Assigned by Phebe Brunner, with consent of husband, to Wm. S. Moore Feb. 7, 1824.
 - 601 &c. Mortgaged by Wm. S. Moore to Wm. W. Taylor Sept. 11, 1826.
 - 607 &c. Mortgaged by Phebe Brunner to R. B. Magruder Oct. 22, 1828.
 - 608 &c. Agreement of purchase from Phebe Brunner to Wm. W. Taylor Feb. 1829.
 - 620 &c. Assigned by Wm. W. Taylor to Randle H. Moale and Chas. F. Mayer May 27, 1831



B 142 - 622 Divided into three lots fronting 24 ft., 21 ft., and 21 ft. respectively. 24-ft. front sold to Phebe Brunner, and other two sold to John Berry 1831




"Lots Nos. 674, 681, 688, 695, 762 & 709" - bounded on S. by Gough St., W. by Bond St., N. by Lot #716 and on the E. by Apple Alley (289½ x 200 ft.)

- B 180 525 Conveyed by Wm. Spear to Wm. and Dorcas Patterson for Dorcas' use 9/2/1780.
 - 534 Sold to John G. Gittings on bid of John White 6/25/1835




Lot #684 Howards Addition to Balto. Town
B 107 - 13, 16 Description




1842 "Lot No. 686" (howards Late Addition to Baltimore Town)

B 159 - 678




B 170 - 2




"Lot No. 707" (Howard's Late Addition to Baltimore Town)

B 159 - 678



"Lot No. 728" (Howard's Late Addition to Baltimore Town)

B 159 - 678



"Lot No. 747" part (Noward's late addition to Baltimore) - at N.E. corner of Howard and Cambden Sts. (22 x 72 ft.)

B 141 - 541, 547 Contracted to be purchased by George Douglass of John Peter Bonard September 10, 1821. Conveyed to said Bonard by Foster Maynard and Thomas Mortimer, Adms. of Thos. Mortimer, March 17, 1806.

- 550 Decreed to be conveyed to George Douglass 1830

B. City



"Lot No. 758" - Fells Point

B 141 - 106 Bequeathed to children of Mary Reading, widow of Philip, viz. Philip, Andrew P., Maria, Catherine and Eliza. 1805




"Lot #765" - Fells Point

B 141 - 106 Bequeathed by Abraham Van Bibber to children of Mary Reading, widow of Philip, viz.: Andrew P., Philip, Maria, Catherine and Eliza 1805



"Lot #793" Bond Street


- B 130 505 Mortgaged by Christopher Chapman and wife to Franklin Bank of Balto. 3/1/1820 Conveyed from said Chapman to Thomas Irwin, Jr. 10/4/1822.
 - 509 Sold to John P. Stran 5/14/1826



"Lot #807" part - Howards late addition to Baltimore Town - 29'4" s. from S.E. corner of Hill and Sharpe Sts., S. on E. side Sharpe St. 14'8", E. 66 ft., etc.

B 116 - 86 &c. Leased by John B. Moore to George Sharar 7/9/1813. Mortgaged by Sharar to Stewart Brown 12/28/1813.

- 90 Decreed to be sold 4/20/1820



"Lot #811" part (Howard's Late Addition to Baltimore) - Hill St. (15x77)

B 124 - 62 &c. Assigned by Fred. Sumwalt to Saml.

Johnson 9/19/1808. Leased by said


Johnson to Priscilla Gibson 7/20/1810.

Assigned by Titus Pearce, husband


of said Priscilla, to Philip Thomas

and Major Clellan 4/1/1816

- 65 Bond of conveyance for reassignment from Major Clellan and Philip Thomas 4/1/1816. (next)




B 124 - 81 Decreed to be conveyed by Philip Thomas and Major Clellan to Titus and Priscilla Pearce 12/16/1823



"Lot #820" part - S. side Bane St. (18 x 48 ft.)

B 155 - 552 Being part of lot conveyed by John E.
Howard to John Reese 11/30/1802.
Granted by said Reese to Elizabeth,
Ann, Sarah, John, David, Mary, Cathine
Thomas & Wm. McKafferty, with proviso
Catherine, widow of Thomas, should hold
1/3 of lot and premises, etc. 8/19/1808
- 557 Decreed to be sold 11/25/1836



"Lots Nos. 842, 849 and 856" - E. side Bond St., 120 ft., extending East to Apple Alley 200 ft.

- B 143 71 Real estate of which Isaac McPherson died seized.
 - 85 Sold to John S. Gittings 1831


Fells Point, Baltimore City



"Lot #859 in Howards Late Addition to Balto. Town" part of - at 75 ft. South from corner of Goodman St. and Busy Alley, South on Goodman 24 ft., W. 4 perches, etc.


B 145 - 378 Assigned by John Cunningham to Nicholas Strike Oct. 7, 1815. Granted by said Strike to Edward Evatt Nov. 3, 1815.

- 384 Sold to Edward & John Evatt 1833




"Lots Nos. 883, 890, 897, 904, 911, 917, 921, 924" being originally distinguished as Lots 17, 18, 28 to 34 inclusive in Fells Addition to Baltimore Town - at N.E. corner of Hampstead Hill & Market Sts. and S.E. corner Hampstead Hill and Apple Alley (93 x 320 ft.)

B 117 - 61, 82, 83, 240 Leased by John Bond to
Elisha Tyson 8/6/1781 being part of 16
acres patented to Alex. Mountenay.
Baltimore City (next)




- B 117 61, 82, 83, 240 Assigned by Elisha Tyson to John Thomas 8/26/1781 as tenant in common. Assigned by Thomas & Tyson to Thos. Yates & Jacob Myers 9/8/1781.
 - 248 &c. Assigned by Thomas Yates and Jacob Myers to Stephen Stewart, Jr. 9/1/1783.
 - 83, 252 Yates assigned his interest in the remainder to Jacob Myers 2/8/1785 which part, together with rest of "Mountenays Neck" was sold to David McMechen 1786 (next)



- B 117 173, 174 Plat & Survey
 - 55 &c., 83 Occupied by Charles Myers.

 Mortgaged by Thomas Yates to Edward
 Harris & Gabriel Wood 12/23/1800
 - 66, 83 Contracted to be sold to Charles
 Myers by Thomas Yates 1798
 - 61, 83 Leased by Yates & Myers to Stephen Stewart, Jr. 9/1/1783
 - 308 Decreed to be conveyed from Edward Harris and Gabriel Wood to Matilda Graham 6/14/1821 her husband being entitled to hold same for her




"Lots Nos. 926, 928, 930, 932, 934 and 936" being part of Mountenays Neck or Hampstead Hill" at S.E. corner of Hampstead Hill and Market Sts., on Market Street, etc.

B 117 - 244 &c. Leased by John Bond to Elisha
Tyson 8/6/1781 being part of 16
acres patented to Alex. Mountenay.
One-moiety assigned from said Tyson
to John Thomas 8/26/1781. Elisha
Tyson and John Thomas assigned
Baltimore City
(next)




B 117 - 244 &c. above lots to Wm. David 10/15/1781.

- 55 &c. Mortgaged by Thomas Yates to
Edward Harris and Gabriel Wood
12/23/1800




B 37 - 385

Of Henry Dukehart.



1832 "Lots Nos. 950, 951, 952, 953, 954 and 955"


B 144 - 567 Decreed to John J. Donaldson
Baltimore City



"Lots Nos. 953 & 954" part of - at cor. of Bond and Pitt Sts.

B 144 - 558 Conveyed by Robert Walsh to Samuel Chase, Jr., April 3, 1809

Baltimore City



1795, Lot 1029,

B 48- 429, Sold to William Jorden.

Baltimore City



"Lot No. 1" - bounded on N.E. by Duke of Gloucester St., N.W. by Market St., S.W. by Richard J. Jones and Aaron Jones land, and on S.E. by lots of Charles Carroll of Carrollton

B 149 - 136 Owned by Daniel Carroll of Duddington and sold at fieri facias sale to Nicholas Brewer, Jr.



1845


"Lots Nos. 1 to 13" - 30' by 80' - Prince George Street

B 167 - 901



"Lot #4" - Tabernacle Street 15,600 sq. ft.

- B 134 716 Part of real estate of which Benj.
 Dulany died seized.
 - 719 Sold to John Randall 1835
 - 721 Plat




"Lot #5" - Tabernacle and Bladen Sts., S.W. corner, 30,600 sq. ft.

B 134 - 716 Part of real estate of which Benj.
Dulany died seized


- 719 Sold to Wm. Sullivan, 1835

- 721 Plat




"Lot #6" corner of Northwest and Carroll Sts., 18,360 sq. ft.

- B 134 717 Part of real estate of which Benjamin Dulany died seized
 - 719 Sold to John Miller 1835
 - 721 Plat



"Lot #7" - Northwest St.

- B 134 717 Part of real estate of which Benj.
 Dulany died seized
 - 719 Sold to John Randall 1835
 - 721 Plat




"Lot #8" N. side Carroll St., 18,600 sq.ft.

B 134 - 717 Part of real estate of which Benjamin Dulany died seized


- 720 Sold to Jacob Hurst 1835

- 721 Plat



"Lot #9"

- B 134 718 Part of real estate of which Benjamin Dulany died seized
 - 720 Sold to Jacob Hurst 1835
 - 721 Plat




"Lot #10" N.E. corner of Bladen and Carroll Sts. - 94,000 sq. ft.

B 134 - 718 Part of real estate of which Benjamin Dulany died seized


- 720 Sold to Jacob Hurst 1835

- 721 Plat




"Lot #11" S.E. corner of Tabernacle and Bladen Sts. - 44, 330 sq. ft.

- B 134 718 Part of real estate of which Benjamin Dulany died seized
 - 720 Sold to Robert Welch of Ben, 1835
 - 721 Plat




"Lot #12" S.W. corner of St. John's College Lot and Tabernacle St - 125,400 sq. ft.

- B 134 719 Part of real estate of which Benjamin Dulany died seized
 - 720 Sold to Dennis Claude 1835
 - 721 Plat



"Lot #24" N.E. side Duke of Gloucester St.


B 137 - 380 Sold to John S. Selby 6/23/1829 being part real estate John Brewer, deceased.



1798 Lots 50, 73,

B 47- 320, Owned by George Johnson, Deceased


Annapolis, Maryland .



1796 Lots 52,53,55,

B44- 86, belonging to Wm. Adams, Dec'd.

Annapolis, Md.



Lots 52,53,55,


B 47 - 246, Belonging to Wm. Adams, dec'd.

Annapolis, Maryland




"Lot #53" School St. to Church Circle to end of line of Church St.

- B 115 28, 29 &c. Mortgaged by Richard Frazier to Ann Duckett 5/5/1804. Conveyed by Nathan Waters to Joshua Frazier 10/29/1765.
 - 34 Decreed to be conveyed from Richard Frazier, Jr. for self and Richard Frazier as guardian for Francis and Rebecca Frazier to Jonathan Pinkney 5/30/1820 to whom Richard Frazier had assigned same after the mortgaged debt was paid to the heirs of Ann Duckett.



1841 "Lot No. 61" part of


B 157 - 307 Site of Residence of Ramsay Waters
Annapolis



1850

"Lot No. 67" - West Street


B 178 - 802



1845

"Lots #67 & 68" part of - So. side Calvert Street


B 167 - 478



"Lot #94" part

B 133 - 620 &c. Conveyed to John Smith by John and David Ridgely 12/8/1820.


Mortgaged by said Smith to Benj. Harwood 4/8/1824



1797 Part of lot # 96,

B 45- 529, on Prince George St.


Annapolis, Maryland.



"Lot #102"


B 116 - 115 &c. House and lot conveyed by Lloyd
Dorsey and wife and Elizabeth Dawson
to Daniel Fowler 6/1/1801 (formerly
belonging to Mark Watson and afterwards to Wm. and Elizabeth Oigen,
who conveyed it to John Thompson
3/12/1735)

- 120 Sold to James H. Bright for Mary Ann Bright 6/13/1820



1801 Lots 1,2,3, in "Addition to White Haven"

B 48- 255, Cont. 3th acres purchased by William Hayes




1801, Lot 4, part "Addition to White Haven"

B 48-255, Cont. More than an acre purchased by Thomas J.Poltison.



1801, Lot 5, in "Addition to White Haven"

B 48- 255, Cont. 3/4 acre purchased by Levin Jones



1801, Lots 6,7, in "Addition to White Haven" Cont. $1\frac{1}{2}$ acres.


B 48- 255, purchased by Samuel Wright





1801, Lots 3039, 2540, 4064,1289,1190, 187,118,

B 48- 255, Lying West of Fort Cumberland and purchased by Stephen Mills



1801, Lot 8,

B 48- 255, Being part of a tract of land called

"Addition to White Haven"



1801, Lots 2092, 93, 94,95, 2544,


B 48- 235, Sold to Levin. Mills located in Allegany

County, Westward of Fort Cumberland;




1834 "Military Lots #187, 475 and 2567" - 150 a

B 152 - 494 part of R.E. of Honore Martin sold to Wm. Hoy by Samuel Veirs, Trustee




1834 "Military Lots #499, 1361 and 1591" - 150 acres

B 152 - 494 Part of R.E. of Honore Martin sold to James Black by Samuel C. Veirs, Trustee




1841 "Lot No. 919"

B 157 - 301




1834 "Military Lots #999 and 2008" - 100 acres

B 152 - 494 Part of R.E. of Honore Martin sold to Richard Beall




1835 "Military Lot #1052" - 50 acres
- West of Fort Cumberland

B 154 - 16 Devised to Margaret Bond, nee Britt, by Robert Britt




"Lot No. 1231" (part of Flavia and Flavia Resurveyed) - 50 acres

B 160 - 139, 146 Awarded to George Elms, Fife Major, 6th Regt. of Continental Army




1842 "Lot No. 1232" (part of Flavia and Flavia Resurveyed) - 50 acres

B 160 - 139, 145 Awarded to Frivate Samuel Denny of Md. Continental Army




"Lot No. 1235" (part of Flavia and Flavia Resurveyed) - 50 acres

B 160 - 139, 145 Awarded to Private James Driver of Md. Continental Army




"Lot No. 1230" (Fart of Flavia and Flavia Resurveyed) - 50 acres

B 160 - 139, 147 Awarded to Private Wm. King of 4th Regiment Md. Continental Army




1842 "Lot No. 1229" (part of Flavia and Flavia Resurveyed) - 50 acres

B 160 - 139, 145 Awarded to Private John King of Md. Continental Army




"Lot No. 1226" (Fart of Flavia and Flavia Resurveyed) - 50 acres

B 160 - 139, 145 Awarded to Private Timothy
Langrol of Md. Continental Army




1842 "Lot No. 1225" - 50 acres

B 160 - 146 Awarded to Private John Kidd




B 171 - 552




1834 "Military Lot #1557" - 50 acres

B 152 - 494 Part of R.E. of Honore Martin sold to William Blair




1834 "Military Lot #1687" - 50 acres

B 152 - 494 Part of R.E. of Honore Martin sold to Joseph Delloy




1832 "Lot #1765" - 50 acres
- West of Fort Cumberland

B 149 - 630 Owned by James Jackson, who died prior to 1818, leaving a widow, Anne, and two children.




1798 Officers and Soldiers lands - Lots #2019, 1942, 1972, 2018, 1842, 894, 1966, 1049, 1861, 3035 3027, 2026, 3045, 1986, 1353, 82, 245, 231, 1789, 1587 1086, 2530, 435, 225, 868, 2023, 862, 1084, 2052, 292

B 41 - 101




1820 "Lot No. 3580"

B 153 - 426



1820 "Lot No. 3578"


B 153 - 429



1843

"Lot No. 3691" part of - Matthews Valley Resurveyed


B 162 - 618, 627



1843

"Lot No. 3797"


B 162 - 627



1843

"Lot No. 3805"

B 162 - 627




"Lot No. 3583" - 50 acres - adjoining The Vale

B 117 - 10 &c. Conveyed by James Demmit to John Compton, Jr. 11/22/1800



"Lots Nos. 3582, 3583, 3699, 3700" containing 50 acres each - W. of Fort Cumberland

- B 117-9 &c. Bond of conveyance from James Demmit to Wm. and Geo. Oerther 4/5/1796
 - -10 &c. Lot #3583 conveyed by James Demmitt to John Compton, Jr. 11/22/1800
 - 31 Decreed to Wm. and Geo. Oerther 3/13/1821



"Lots #2454, 2455, 2456 and 2457" 50 acres each - W. of Fort Cumberland

B 121 - 336 Granted to Wm. Kilty for Revolutionary Services under act of Assembly. November Session, 1788




"Lot #475 (military)" 50 acres

B 115 - 133 &c. Conveyed by Buck Cheshire to Honore Martin 10/3/1792

- 138 Decreed to be recorded 7/29/1820

Allegany 1792 Washington 1789



"Lot #999 (military)" 50 acres


B 115 - 130 Conveyed by Cornelius Morris, private, to Honore Martin 8/14/1789

- 138 Decreed to be recorded 7/29/1820



"Lot #1361 (military)" 50 acres


B 115 - 130 Conveyed by James White Ward, Private, to Honore Martin 8/14/1789 - 138 Decreed to be recorded 7/29/1820



"Lot #1546 (military)"

B 115 - 132 Conveyed by Thomas Perry, Private, to Honore Martin 10/7/1789


- 138 Decreed to be recorded 7/29/1820



"Lot #1591 (military)" 50 acres

B 115 - 131 Conveyed byRichard Frisby to Honore Martin 9/7/1789


- 138 Decreed to be recorded 7/29/1820



"Lot #1687 (military)" 50 acres

B 115 - 132 Conveyed by Richard Mudd, Sergeant, to Honore Martin 10/6/1789

- 138 Decreed to be recorded 7/29/1820




"Lot #2008 (military)" 50 acres

B 115 - 129, 133 Purchased of Wm. Poland by Honore Martin 1789

- 138 Decreed to be recorded 7/29/1820

Washington 1789 Allegany




"Lot #3422" part

B 115 - 378 Part of real estate of Peter Devicanain deceased, 1812




"Lot #3881" 50 acres

B 115 - 380 Part of real estate of Peter D'Eveman, deceased, 1812




"Lot #3783"

B 115 - 379 Part of real estate of Peter D'Eveman, Deceased, 1812




"Lot #3796" part

B 115 - 379 Part of real estate of Peter D'Eveman, deceased, 1812




1841 "Lot No. 1"

B 157 - 301




1841 "Lot No. 2"

B 157 - 301




1841 "Lot No. 3"

B 157 - 301




1841 "Lot No. 4"

B 157 - 301




1834-6 "Lot No. 28" -Frostburg

- B 152 51, 52 &c Sold to John McNeill, Jr. by
 Meshack Frost. Mortgaged by
 said McNeill to Dennis H. Battee
 and John Hurst June 8, 1833.
 - 58 Sold to Francis A. McNeill.
 - 60 Francis A. McNeill assigned same to Tobias Riley 1836, who is substituted as purchaser



1841 "Lot No. 49"

B 157 - 301




"Lot #203"

B 115 - 25 Purchased of Thomas Beall as Lot #205 by Adrian Hoblitzell 1793 and ½ sold to Henry Winow, which said half was decreed to be conveyed from children and Adrian Hoblitzell to Henry Winow 6/6/1814.

Thomas Beall of Samuel conveyed the whole to children of said Hoblitzell.

Winow sold his half to Martin Rizer

Cumberland




"Lot #214"

B 130 - 130 Mortgaged by Geo. Hoblitzell to Wm. Smith 12/17/1823

- 133 Decreed to be sold 12/13/1825


Cumberland



"Lot #230"

- B 130 130 Mortgaged by Geo. Hoblitzell to Wm. Smith 12/17/1823.
 - 133 Decreed to be sold 12/13/1825

Cumberland




1848

"Lot No. 256"


B 175 - 316

Cumberland, Allegany




1841 "Lot No. 313" part of

B 157 - 301




Lot #421

Liber 70, f. 68




B 171 - 552

Cumberland, Allegany



Lot #2487

Liber 68, f. 389




Liber 68, f. 349



Lot #2506

Liber 68, f. 349



Lot #2507

Liber 68, f. 349




Lot #2508

Liber 68, f. 349




Lot #2509

Liber 68, f. 349




Lot #2515


Liber 68, f. 349



Liber 68, f. 349




Liber 68, f. 349




Lot #2518

Liber 68, f. 349




1808 Lot #1 or Furnace Lot

Liber 71, f. 1



"Lot No. 1" - Part of A Mistake in Friendship - 56-3/4a


B 171 - 739



"Lot No. 1" - 249a


- consisting of Part of Hunts Mount, Carter Bennett, and The Oblong

B 171 - 883




"Lot No. 1" - 81a - of Hammond's 4th Connexion

B 174 - 46




"Lot No. 1" - 97 a - comprising Part of Ovenwood Thickett & Duvalls Range

B 174 - 235




"Lot #2" - near Annapolis

- B 143 201 Conveyed by Basil Brown to Solomon Mead June 15, 1813. Mortgaged to Solomon G. Albers May 2, 1827.
 - 205 Sold to John Lamb 1831




Liber 71, f. 1




"Lot No. 2" - 10a - Part of Hunts Mount

B 171 - 883




"Lot No. 2" - 262 a

B 172 - 468




1847 "Lot No. 2 - 78½a or Part of a Mistake in Friendship B 171 - 739




"Lot No.2" - 33a
of "Hammonds Fourth Connexion"

B 174 - 46




"Lot No. 2" - 188 a - consisting of Part of Ovenwood Thickett, Duvalls Range and Fowlers Range

B 174 - 235



"Lot No. 5" - consisting of Walnut Neck, Providence, and Waldridge - 400a, 1r


B 172 - 78



1802 Lots 1,2,3,4,5,6,


B 48-630, Being property of Richard Green; dec'd. and exposed to public auction, sold by Burton Whetcroft, Trustee

Anne Arundel County



"Lot No. 7"

B 176 - 297




"Lots Nos. 23 (front) and 73 (back) - $\frac{1}{2}$ acre - N. side main road at N. limits or edge of town of Lisbon, etc.

B 116 - 376 &c. Mortgaged by Caleb Mockbee to Ephraim Gaither 11/22/1817

- 379 Decreed to be sold 7/29/1820

Lisbon, Anne Arundel




"Lots Nos. 26 and 76" - $\frac{1}{2}$ acre

B 120 - 134 &c, 241 &c. House and lots mortgaged by Benj. G. Sides to Charles D. Warfield 7/13/1821; 12/11/1821

- 142 Sold to Charles D. Warfield 6/20/1822

Lisbon, Anne Arundel



Lot #27 (fifth part of

B 39 - 391

Annapolis, Md.




Lot #28

B 105 - 200


A. A. Co.

.




"Lot #68 of Christopher Hughes estate" - 140 acres

B 128 - 77 Purchased of Dorsey Jacobs, Jesse and Patience Hall by Christopher Hughes.
Allotted to Geo. A. Hughes 7/27/1825




"Lot No. 69 of Christopher Hughes estate" - 140 acres - Curtiss Creek, bounded by "Range" "Smiths Desire"

B 128 - 68 Allotted to Louisa Armistead 7/27/1825



"Lot #70 of Christopher Hughes estate" $-106\frac{1}{4}$ acres - adj. Curtiss Creek, bounded by "Range" etc.

B 128 - 83 Purchased from Dorsey Jacobs and Jesse and Patience Hall by Christopher Hughes.
Allotted to Charles M. and Juliana Thurston in right of Juliana 7/27/1825




"Lot J. D." - 16,953 ft.

B 180 - 876 &c. Conveyed from Philip Hammond to John Cooper 9/30/1809. Conveyed by said Cooper to Geo. W. Butler 4/21/1832.

- 883 Sold to Andrew Ellicott, Jr. Oct. 6, 1835


Elkridge Landing, Anne Arundel



1797 Lot #1,

B 44- 158, 119 acres, 2 roads, 3 perches,

Baltimore County



Lot #1 (Part of "Orange")

B 41 - 835 24 acres


B.C.



1802, Lot 2,

B 48- 372, Part of "Spicer Inheritance" 3 & 3/4 acres.

Baltimore County



1797,

Lot 2,


B 44- 158, 112 acres, 2 roads, 33 perches,

Baltimore County

Lot #2

B 41 - 836 24 acres


B.C.



Lot #3

B 41 - 836 24 acres


B. C.




Lot #4

B 41 - 836 26 acres

В. С.




B 44- 158, 60 acres, 1 road, 29 perches,



"Lot #3" fronting 55 ft. on road from Baltimore to Peach Bottom Ferry, extending to road from Fells Point to Harford Road.


- B 138 321, 332 &c. Conveyed to John Kerr by
 John H. Cole Feb. 27, 1808. Mortgaged
 by John Foos to Lewis Gross and Jacob
 White Sept. 9, 1817, having been conveyed to said Foos by Edward G.
 Woodyear Sept. 5, 1817.
 - 335 Decreed to be sold 1828



1797,


Lot 4,

B 44- 158, 51 acres, 3 roads, 8 perches,




"Lot #4" on road from Baltimore to Peach Bottom Ferry, 40 ft., extending to road from Fells Point to Harford Road

- B 138 321, 332 &c. Conveyed by James and Mary White to John Kerr March 26, 1808.
 Granted by Edward G. Woodyear, Trustee, to John Foos Sept. 5, 1817. Mortgaged by said Foos to Lewis Gross and Jacob White Sept. 9, 1817.
 - 335 Decreed to be sold 1828




B 168 - 100

Reisterstown, Baltimore Co.



"Lot #5 of the Nottingham Company's Land" - 358 acres, - adj. Thompsons Lot


B 164 - 71 Conveyed by A. C. Hanson, Chancellor to Charles Ridgely of Hampden 8/27/1796
- 78 Sold to John S. Tyson 11/7/1844



1797,

Lot 6,

B 44- 158, 71 acres



"Lot No. 6" - 62 perches - Ellicotts S. Plat

B 171 - 240




"Lot No. 7" - la, 10p

- Balto.-Reisterstown Turnpike Road


B 168 - 100

Reisterstown, Baltimore Co.



"Lot #7" part of - 150 acres

B 148 - 354d Decreed out of R. E. of Capt. Thos.
- 354L Cockey Deye to Joshua F. Cockey 1808.
Bequeathed to Joshua F. Cockey 1821.



"Lot #8 - Maidens Out" 12 acres

B 121 - 555 &c. Conveyed by Lyman Adams to Wm. Stansbury 5/15/1818 and mortgaged by him to Union Bank of Maryland 7/27/1822

- 563 Sold to Peter Eatman 10/21/1824



"Lot No. 10" - 25p

- S. side Baltimore & Frederick Turnpike. (Ellicotts Sale Plat)

B 171 - 241



"Lot No. 11" - 12p

- S. side Baltimore & Frederick Trunpike (Ellicotts Sale Plat)

B 171 - 241



"Lot #13" - 20 acres
- E. side Gwynns Falls, between that & Old Garrison Rd., abt. 2 mi. from Balto. City

B 134 - 921 Part real estate Elias Ellicott sold

B 180 - 17 to John Hewes by Evan T. & Andrew

- 46 Ellicott 4/19/1828

- 35 Sold to Jacob G. Davies 6/11/1836



"Lot No. 14"

B 148 - 80 Conveyed by Charles Carroll and others to John O'Donnell March 26, 1796



"Lot No. 16" - 11 perches - Ellicotts Sale Plat

B 171 - 241



"Lot No. 17" - 32 perches - Ellicotts Sale Plat

B 171 - 241




"Lot #17 (Kinsey's Mills)" - 10 acres - W. side Gwynns Falls, 2 mi. from B. City

B 134 - 921 Part of real estate of Elias Ellicott. B 180 - 17. deceased, sold by Evan T. & Andrew - 46 Ellicott to John Hewes 4/19/1828

- 36 Sold to Elias Ellicott 6/11/1836

Baltimore County



"Lot No. 18" - 103 perches - Ellicotts Sale Plat

B 171 - 241



"Lot No. 19" - 19 perches - Ellicotts Sale Plat

B 171 - 241



"Lot #20 of Nottingham Company's Land" - 265 acres - adj. Jacobs Choice, on Philadelphia Road

B 164 - 71 Conveyed by A. C. Hanson, Chancellor, to Chas. Ridgely of Hampden 11/23/1795.
- 79 Sold to Robert Howard 11/7/1844


Baltimore County



"Lot No. 21" - Cheapside St. (formerly #14)

B 174 - 195

Baltimore City



"Lot No. 22" Part of - 522a - Ellicotts Sale Plat

B 171 - 241



"Lot #28 of Hansons Wood Lot"


- B 121 555 &c. (residence of Wm. Stansbury 1822)
 Assigned by John Chalmers to Wm.
 Stansbury 4/29/1811 and mortgaged
 by him to Union Bank of Maryland
 7/27/1822 (leasehold)
 - 563 Sold to Thomas Ellicott 10/21/1824



"Lot #33 on My Ladys Manor" 55 acres - adj. Lot #41

B 117 - 369 Acknowledgement of purchase by Edward Oldham from Jo. Baxter, Clerk, 10/22/1782. Acknowledgement of payment for same by Edward Oldham to Edmund Stansbury 10/14/1783

- 369 &c. Conveyed from Clement Holliday and Gabriel Duvall, Commissioners to preserve confiscated British Property, (next)




- B 117 369 &c. to Mary, Anne and Thomas Talbot, minors, whom they thought aforesaid Oldham purchased it for 12/12/1785
 - 374 Edward Oldhams certificate 11/10/1784 patented to Elizabeth Miles and Dixon Stansbury 2/8/1802



Lot # 34

Baltimore County

B 109 - 496




"Lot #36 on My Lady's Manor" 84 acres

- B 117 369 Acknowledgement of purchase from Jo.
 Baxter, Clerk, Board of Examiners, to
 Edward Oldham 10/22/1782. Acknowledgement of payment for same from Oldham
 to Edmund Stansbury 10/14/1783
 - 369 &c. Deed of conveyance from Clement
 Holliday and Gabriel Duvall, Commissioners to preserve confiscated British
 Property, to Mary, Anne and Thomas
 Talbot, minors, 12/12/1785




"Lot No. 38" (part of Canton Lands)
- North side North Branch of Patapsco
River at 2nd boundary of Philipsburg
- 483 acres

B 163 - 839



B 171 - 242




"Lot #39 on My Landys Manor" 884 acres - S. side branch descending into little falls of Gunpowder River

B 117 - 369 Acknowledgement of purchase from Jo. Baxter, Clerk Board of Examiners, to Edward Oldham 10/22/1782. Acknowledgement of payment from Oldham to Edmund Stansbury 10/14/1783.

- 369 &c. Deed from Clement Holliday and Gabriel Duvall, Commissioners to preserve confiscated British Property to Mary, Anne and Thomas Talbot 12/12/1785.

B. Co.



"Lot #41 of Canton Lands" part - 112 acres

B 164 - 593 &c. Allotted to Eliza W. Finley, then O'Donnell, in division of estate of John O'Donnell 3/31/1815.

Mortgaged by Ebenezer L. Finley & Eliza W., his wife, to Baltimore Life Ins. Co. in trust 10/8/1830

- 597 Decreed to be sold 1/27/1845


Baltimore County (now City)




B 37 - 341

Part of Orange (36acres) (68 acres)

Balto. Co.




Lot # 42 Chatsworth (Part of)
B 108 - 32



Lot # 45 Baltimore Town

B 108 - 4 Granted to William Russell by Geo. Lux 1787



"Lot #48 on My Landy's Manor" $52\frac{1}{2}$ acres on road leading from Baltimore to York Town to Chappel Lot, etc.


B 117 - 369 Acknowledgement of purchase from Jo.

Baxter, Clerk Board of Examiners, to

Edward Oldhamd 10/22/1782. Acknowledgement of payment from Oldham to Edward


Stansbury 10/14/1783.

(next)



"Lots Nos. 48 & 49" (15a, 1r, 31p.) - E. side Old Ridge Landing Road, Baltimore Company's Land

B 165 - 526



"Lots Nos. 48, 49 & 56" part of - N.W. side Baltimore & Washington Turnpike Road - 48 acres

B 162 - 666


Baltimore County



"Lot 56 In Baltimore"

B 37 - 349

Of Thos. Harrison.



"Lot # 57 In Baltimore"


B 37 - 369

Of Wm. Adams.




"Lot No. 50" - 107½a - Baltimore Companys Land

B 169 - 40



"Lot #52 Baltimore Town


B 108 - 4 Granted to William Russell by George Lux 1787




"Lots Nos. 52 & 53"

- B 121 703 Contracted to be sold by Francis Hollingsworth to Thomas H. Bowie 2/24/1819
 - 708 Sold to George Wells 4/3/1823
 - 712 &c. Bond of conveyance from Francis
 Hollingsworth to Thomas H. Bowie
 3/2/1819 (being lots and improvements
 conveyed by Wm. Kilty to said
 Hollingsworth 10/2/1818
 (next)

Annapolis




B 121 - 714 Thomas H. Bowie's interest assigned by him to the Farmers Bank of Maryland 7/26/1820



"Lot No. 53" - 105a - Baltimore Co.'s Land


B 169 - 40



"Lot No. 55"

- on S.E. side of Sulphur Spring Road

B 162 - 666




"Lot No. 55" - 76a - Baltimore Co.'s Land

B 169 - 40



B 37 - 357


Balto. Town Balto. Co.



Lot #56 West side of Jones Falls

B 37 - 349


Balto. Co.



Lot #57 West side of Jones Falls

B 37 - 369

Balto. Co.




Lot # 57 & 60 Chatsworth N. S. of New Forrest Road

B 108 - 95 Tract granted to Geo. Weller by William Russell 1788



"Lot #63 of My Lady's Manor"

B 117 - 366, 369 Confiscated British Property sold to Edward Oldham. Acknowledgement of payment for same from Jo. Baxter, Clerk, Board of Examiners 10/22/1782




"Lot No. 66" - 227½a (being Part of the Pavement") - Baltimore Co.'s Land

B 169 - 33




"Lot No. 67" - 356-1/4a (being Part of Pierce's Encouragement) - Baltimore Co.'s Land

B 169 - 34




"Lot #68 of Baltimore Company's Land" - 3913 acres - Bounded by Lot #67, on N.E. side Patapsco Falls, adj. Pearce's Encouragement, etc.

- B 124 225 &c. Granted by Priscilla Mitchell to her daughter Harriett B. Wier 10/25/1821
 - 231 Decreed to be conveyed from heirs of Priscilla Mitchell to Harriett B. Wier 12/7/1824




1807 Lot #68 (of "Orange")

Liber 69, f. 249




1825 "Lot #72"

B 151 - 752




1807 Lot #73 (of "Orange")

Liber 69, f. 249




- "Lot No. 74" part of (designated as Mill Lot #5, Calverton Mills) - Gwynns Falls on W. side Garrison Road - 7 acres, 96 pchs.
- B 154 35 Mortgaged to Moses Sheppard by James Carey July 9, 1835. Conveyed to James Carey by Andrew & Thomas Ellicott Dec. 29, 1818.
 - 58 Sold to Christian Keller by George W. Carey, Trustee, 1835.



1816 "Lot No. 74" part of (designated as Mill Seat Lot #5) - East of Garrison Road - 1 acre, 82½ perches

B 154 - 35 Conveyed by Andrew and Thomas Ellicott to Dennis A. Smith September 19th




- "Lot #84 of Baltimore Company's lands" part of 31 acres, adjoining Pay My Debts
- B 148 105, 108 &c Being part of 100 acres conveyed by Daniel Carroll of Duddington to Robt. Bigham May 25, 1815. Granted by said Bigham to Pres. & Dirs. of Aetna Company Oct. 29, 1816.
 - 113 Extract, 127 Indenture
 - 129 Decreed to be conveyed by Fredk. Johnson to Aetna Company 1832




"Lot #84 of Baltimore Company's Lands" - 100a

- B 148 111 Granted to Frederick Johnson by Robert Bigham March 29, 1816 (see part of Lot #84 - 31 acres)
 - 117 Deed from Daniel Carroll of Duddington to Robert Bigham May 25, 1816.



"Lot #84 of Baltimore Company's Land" part - 30 acres

B 125 - 239 In possession of Aetna Powder Mfg. Company 1817




"Lot #84 of Baltimore Company's Lands" - 100 acres, adj. Pay My Debts

B 125 - 239 70 acres conveyed in trust from Robert -241&c.Bigham to Gordon Bigham 11/11/1817

(30 acres having been conveyed by Robert Bigham to Aetna Powder Mfg.

Company) being land conveyed by Daniel Carroll of Duddington to Robert Bigham.

- 253 Sold to Joseph Jamison 12/24/1824




"Lot No. 92" (Baltimore Company's Lands)
- 176-3/4 acres

B 156 - 617 Assigned to John Y. & Sarah Fairfax Chim 1813; Granted by them to Wm. Norris 1817; and by said Norris to Jacob Counselman 1826; Mortgaged by Counselman to Wm. Norris; 165 acres sold at Trustee's sale to Charles Myers 1834




"Lot No. 99" - 1372a - Baltimore Company's Lands

B 171 - 130




"Lot No. 114" - 74-3/4a - Baltimore Co.'s Land

B 169 - 40



"Lot No. 116" - 139\frac{1}{2}a
- Baltimore Company's Land


B 169 - 40



"Lot #117 of Baltimore Company's Lands" - 132 acres - adj. Mary's Addition, Browns Adventure, Owings Adventure, etc.


B 124 - 225 &c. Granted by Priscilla Mitchell to Harriett B. Wier 10/25/1821.

- 231 Decreed to be conveyed by heirs of Priscilla Mitchell to Harriett B. Wier 12/7/1824




"Lot No. 125" - 69\frac{3}{4}a
- Baltimore Company's Land

B 171 - 1



"Lot No. 127" part of - 10 acres (being part of Parishes Range)


B 161 - 624



"Lot #136" of Baltimore Company's Lands"
- W. edge of Reisterstown Turnpike Road,
adj. Cole's Adventure, etc. - 7-1/8 acres

B 129 - 173 Decreed to Nicholas Carroll Feb. Term
1810 who conveyed same to Andrew
Clopper 4/29/1811. Mortgaged by said
Clopper to John McKim, Jr. 5/8/1821.

- 181 Sold to Nathan Tyson 5/31/1825




"Lot #137 of Baltimore Company's Lands" $8\frac{3}{4}$ acres - E. edge of Reisterstown Turnpike Road, adj. Parishes Range, etc.

B 129 - 172 &c. Conveyed by Washington Van Bibber to Andrew Clopper 11/21/1810.


Mortgaged by said Clopper to John McKim, Jr. 5/8/1821

- 181 Sold to Nathan Tyson 5/31/1825



"Lot No. 161" - 14 perches S. side Baltimore & Fredk. Road

B 171 - 241




"Lot No. 162 - 14 perches


- S. side Balto. & Fredk. Turnpike

B 171 - 241


- Ellicotts Sale Plat



1847 "Iot No. 163" - 9 perches
- S. side Balto & Fredk. Tumpike Rd.
B 171 - 241 (Ellicotts Sale Plat




"Lot No. 164" - 8 perches
- S. side Balto. & Frederick Turnp. Rd.
B 171 - 241 (Ellicotts Sale Plat)



1847 "Lot No. 186" - 7 perches

N. side Balto. & Fredk. Turnpike Rd.

B 171 - 241 (Ellicotts Sale Plat)




"Lot No. 187" - 7 perches


- N. side Balto. & Fredk. Turnp. Rd.

B 171 - 241

(Ellicotts Sale Plat)




1847 "Lot No. 188" - 6 perches
N. side of Baltimore & Fredk. Turnpike
B 171 - 242 (Ellicotts Sale Plat)



Lots#335, 336, 337, 338, 339, 359, 360, 361, 362, 363

B 37 - 5 Lots near Balto. Town Purchased by Geo. Gale


Balto. Co.



"Lots 501, 502, 504, 507, 508, 511, 512, 513, 514"

B 180 - 224 &c. Real estate of Richard Moale sold to Daniel Bowley 6/11/1789


Baltimore County



"Lots 503, 505, 506, 509, 510, 515, 516"


B 180 - 224 &c. Real estate of Richard Moale sold to John Moale, Jr. 6/1/1789

Baltimore County



B 37 - 385

Balto. Town Balto. Co.



"Lot No. 2" - 290a

- Patuxent River near Lower Marlboro

B 178 - 1048


Calvert

"Lot No. 30" - 40 perches

B 172 - 499


1847

Federalsburg, Caroline



B 172 - 581


Caroline



"Lot No. 2" - 718 acres consisting of Forrest Range, Irish Discovery, Dublin" and Hughletts Discovery

B 171 - 835


Caroline



"Lot No. 1" - consisting of Cumberland, Feddermans Hill, Piney Creek Regulated, Maidens Forest, and Glascow. - 502 acres

B 171 - 836

E. side Choptank River, S. side Tall Mill Branch - Caroline




"Lot No. 1"

Sold to Nehemiah Fountain

B 167 - 410

Denton, Caroline



1826 "Lots Nos. 3, 4 and 5"

B 148 - 21 Bequeathed to Abraham Wampler


Westminster



"Lot #82"

B 180 - 350 (1823)

Westminster




- 1835 "Lot #15" $\frac{1}{4}$ acre (being a resurvey on Timber Ridge) on S.W. side Main St.
- B 154 711 Mortgaged to Sophia Campbell by Philip Jones 1831. Conveyed to said Jones by John Crumbine 1818.
 - 714 Sold to Wm. Grumbine April 25, 1837

New London, Frederick (now Carroll)



"Lots Nos. 2 & 3 of Jacob Johnson's real estate" - 9 acres


B 164 - 673 Real estate of Charles Johnson, deceased, sold to Mary Johnson 3/22/1845



"Lot No. 4"

B 170 - 356

- E. side of Susquehanna Canal




"Lot No. 3"

- S.E. of Conowingo Creek

B 170 - 356




B 174 - 364




"Lot No. 6"

B 174 - 364




"Lot No. 5"

B 174 - 362




B 174 - 364



1850 "Lots 5, 6, & 7"

B 178 - 10

Charles Town, Cecil



"Lot No. 31" ($\frac{1}{2}$ acre) - North side of Gay Street

B 165 - 367

Sold to Martha Torbert

Elkton, Cecil



- "Lot #28 Port Deposit" Susquehanna River and Water St.
- B 128 35 Lease from Sarah M. Thomas to Samuel Gilmor 2/18/1824. Decreed to be recorded six months from 8/21/1825 and to take effect as if it were recorded at the proper time



"Lot No. 28"

- S.W. Corner Market & Calvert Streets

B 165 - 46

Charlestown



"Lot #63 in Charlestown" 3/4 acre - S. side public road


B 155 - 688, 691 Bequeathed by Joseph G. to his father James Partridge for use of said Joseph's brothers and sisters 4/13/1822



"Lots 81 & 95"

B 164 - 114 Conveyed by John Owens and others to John T. Huggins 3/1/1841. Mortgaged by John T. Huggins & wife to John Owens & others same date
- 118 Sold to Wm. W. Black 3/8/1845

Chezkestown, Cecil



"Lots 82 & 96"


- B 164 114 Conveyed by John Owens and others to John T. Huggins 3/1/1841. Mortgaged by Huggins & wife to John Owens and others same date
 - 117 Sold to Magnus W. J. Snowden 3/8/1845

Charlestown, Cecil



1835 "Lot No. 118" - Charlestown

B 153 - 151 Sold to John Owens



1835 "Lot No. 119" - Charlestown

B 153 - 151 Sold to John Owens



1835 "Lots Nos. 144 and 145" - Charlestown
B 153 - 151 Sold to John Owens
Cecil



1835 "Lot No. 82" with improvements
B 153 - 151 Sold to Robert Thompson
Charlestown, Cecil




1835 "Lot No. 70"

B 153 - 151 Sold to Robert Thompson Cecil




1835 "Lot No. 69"

B 153 - 151 Sold to John N. Black



- B 149 453 &c Mortgaged by S. & J. G. Nesbitt to Wm. Bromwell April 9, 1830.
 - 491 Conveyed from John Creswell to S. & J. G. Nesbitt 1829.
 - 493 Sold to Albert Constable at fieri facias sale 1833.
 - 474 Sold to Wm. Bromwell 1833.
 - 539 Albert Constable agreed to let Wm. Bromwell have possession in 1836

Port Deposit, Cecil



1830-6 "Lot No. 18" - $23\frac{1}{2}$ perches

B 149 - 493 R.E. of Sarah M. Thomas sold to Stephen H. Ford, by said Ford to Francis Gordon, who sold same to Samuel and Joseph G. Nesbitt. (See Lot #7)


Port Deposit, Cecil



1836 "Iot #17" - $23\frac{1}{2}$ perches

B 149 - 487, 493 (See Lot #7)


Port Deposit, Md.



1842 "Lot No. 35"


B 158 - 315

Port Deposit, Cecil




1836 "Lot #7" - $8\frac{3}{4}$ perches (Port Deposit)

- B 149 487, 493 R.E. of Sarah M. Thomas sold to S. & J. G. Nesbitt
 - 453 &c Mortgaged by S. & J. G. Nesbitt to Wm. Bromwell April 9, 1830.
 - 474 Sold to Wm. Bromwell 1833
 - 493 Sold to Albert Constable at fieri facias sale in 1833.
 - 539 Albert Constable agreed to let Wm. Bromwell have possession in 1836



1833 "Lot No. 1" 62 a, 3r, 33p.

B 150 - 91 &c Mortgaged from Elijah Harris to
Ann Coale Nov. 13, 1825.
Assigned to John Trimble, in trust,
November 22, 1825.



"Lots Nos. 5 and 6" - S. side Gay St.

- B 142 155 &c. Sold by Heirs of Tobias Randolph to Adam Whann Feb. 17, 1817.

 Mortgaged by said Whann to James Sewall and Wm. Ricketts in trust Jan. 21, 1820.
 - 152 Mortgaged to Elkton Bank May 10, 1819 by Adam Whann.
 - 158 Conveyed by Sewall and Ricketts to Elkton Bank July 12, 1827.

Elkton

(over)



- B 142 147 Assigned to Mechanics Bank of Philadelphia June 25, 1825 by Elkton Bank.
 - 165 Sold to Jacob C. and Thomas Howard 1830



"Lot No. 12" - N.E. Bank Susquehanna River

- B 146 82 Conveyed by Sarah M. Ford to Lambert W. Ford Feb. 18, 1818, and by him to Stephen H. Ford March 13, 1819, who conveyed same, in trust, to John Franciscus Dec. 18, 1830.
 - 88 Assigned to John Hanan Jan. 5, 1831 as per court order.
 - 89 Conveyed to Robert Taylor Jan. 6, 1831


Port Deposit



"Lots Nos. 1 and 11" - N.E. Bank of Susquehanna River, near Cresswell's Ferry

- B 146 82 Conveyed by Sarah Marg. Thomas to Lambert W. Ford March 13, 1815, and by him to Stephen H. Ford March 13, 1819, who conveyed same in trust to John Franciscus December 18, 1830.
 - 88 Assigned by Stephen H. Ford to John Hanan January 5, 1831 as per court order.
 - 89 Conveyed by said Hanan to Robt. Taylor Jan. 6, 1831


Port Deposit



"Lots #2 & 3" of Port Deposit
- N.E. Branch of Susquehanna River at Creswells Ferry (80 x 117 ft.)

B 123 - 356 Real estate of which John Roy died seized.


- 365 Sold to Thomas L. Emory, Jr., 1/30/1824



B 38 - 463

(293 acres, 3 rods & 15 perches)
Part of Good Will Enlarged

Charles




1797

Lot #B

B 38 - 463 (86 acres, 2 rods, 9 perches) Part of Poverty


Charles



1797 Lot #C

B 38 - 463 (72 acres, 2 rods, 22 perches)
Part of Poverty

Charles




1848

"Lot No. 9"

B 174 - 434

Benedict, Charles




"Lot #1" - 106\frac{1}{4} acres - near World's End Bridge

B 155 - 914 Residence Dr. Lake Robinson at time of his death. Sold to Dr. Stephen J. Waters 4/19/1837


B 164 - 65 Conveyed by Wm. B. Dail, Sheriff, to Levi D. Traverse 7/18/1843

- 68 Sold to Philip H. Graham 9/11/1844




1847 "Lot No. 1" - 1-3/4 a, 30 p.

B 172 - 498




"Lot No. 2" - 83 acres
- between Cambridge & Shoal Creeks on
Great Choptank River

B 157 - 482, 515 Sold to Shadrack Mitchell




B 169 - 72

Cambridge




B 172 - 498




1843 "Lot No. 2" part of

B 158 - 472




B 172 - 498




"Lot #3" - $57\frac{1}{2}$ acres

B 155 - 916 Lake Robinson's int. sold to John B. Robinson 4/19/1837




"Lot No. 3" - 86 acres
- Great Choptank River, between Cambridge
& Shoal Creeks

B 157 - 483



"Lot #4" "Morning Bit" & "Landing Place" - 79 acres


B 155 - 916 Lake Robinson's int. sold to John B. Robinson 4/19/1837



Lot #5

Liber 68, f. 355

Dorchester (near the head of Church Creek)




"Lot #7 of Nanticoke Manor" - Nanticoke River, 3 miles below Vienna - 329 acres

B 138 - 10 &c., 14 Bequeathed by Robert Dennis to
John G. W. Waters Feb. 12, 1824.

Mortgaged by said Waters to John S.


Barr April 13, 1825. Sold to John S.

Barr 1828




"Lot #9 of Nanticoke Manor" 430 acres of upland and 650 acres of marshland - 1080 a - Nanticoke River

B 138 - 10 &c., 14 Bequeathed by Robert Dennis to John G. W. Waters Feb. 12, 1824 and mortgaged by said Waters to John S. Barr April 13, 1825. Sold to John S. Barr 1828



"Lots Nos. 12 & 13" of Thomas Lockerman's real estate - $413\frac{1}{2}$ acres


B 137 - 544 Sold to Wm. McKean 10/26/1828 - 546 Plat and survey



1847

"Lot No. 27" or "Conclusion"


B 172 - 499



1847

"Lot No. 28" or "Polks Mill"

B 172 - 499




1847

"Lot No. 29" - 5-3/4a - or Browns Landing

B 172 - 499


Dorchester



"Lot No. 26" - 50a


B 172 - 499

Dorchester




B 39 - 613

Taney Town




"Lot #2" (Stouffer's Addition to Middleburg)

B 142 - 486 (1830)



Lot #2


Liber 69, f. 153



1801, Lots 201, 2,3,4,


BB 48- 276, Sold to Richard Coale

Libertytown




B 105 - 310

Frederick, Md.



Liber 69, f. 386


Fredericktown Lots



"Resurvey on Maryland"

Lots # 5, 9, 10


B 105 - 247



"Lot #6" - Fourth Street (McWilliam's Addition to Middleburg)

B 142 - 472, 486

Middleburg, Frederick



Part of 'Maryland" Lot #6


B 105 - 310



Lot #6

Liber 68, f. 355


Dorchester (near the head of Church Creek)



Lot #7


300 acres

B 105 - 219




B 168 - 151

Berlin, Frederick




Liber 68, f. 661

Frederick-Shields Addition to Emmitsburgh



Liber 68, f. 661


Frederick Shields Addition to Emmitsburgh



"Lots # 9 & # 13 - In Fredk."

B 35 - 326

Of Baker.




1798

Lot #8 Lot #9 (199 acres)

B 41 - 359


140 acres Monococy Manor

Sold to William Campbell (both lots)



Lot #10 Frederick Co.


B 106 - 312



Lot #10 "Spring Garden & Addition"(Part of)

B 106 - 501


Fred.



Lot #12 "Maryland" (300 Acres)

B 106 - 5 Ment.


Fred.



300 acres


B 105 - 270

Frederick



Liber 68, f. 661


Frederick-Shields Addition to Emmitsburgh



Lot #13

Liber 69, f. 466


Frederick



"Lot #14" - Race Street


B 142 - 472 Part of real estate of Basil Brooke sold to Edward I. Wilson 1830

Brucerville, Frederick



Liber 71, f. 644


Baltimore City-Fells Point



1801, Lot 16,

B 48- 276, Sold to Jacob Appler

Libertytown



Part of "Resurvey on Maryland" Lot #19
287 acres

B 105 - 283

Fred. Co.




285 acres

B 105 - 283


1775

Frederick Co.




Liber 68, f. 661

Frederick-Shields Addition to Emmitsburgh



Liber 68, f. 661

Frederick-Shields Addition to Emmitsburgh




1797

Lot #24

B 41 - 733

64 acres


Frederick, Md.



1787 Lot 25, part of "Monocoa Manor" 158 acres.

B 45-137, granted to John Howie, by State of Maryland. patent bearing date June 12, 1787,.


Frederick County



1841 "Lot No. 30" part of

B 157 - 683a


Frederick, Frederick



1841 "Lot No. 31" part of

B 157 - 683a


Frederick, Frederick



Lot 32,

B 47- 352,

Frederick




1789, Lot 32,

B 48- 280, Belonging to Nicholas Howser



B 38 - 471

Sold to Elenor Charlton




1787 Lot 35, part of "Monococe Manor" B 45-136, 209 acres, granted by State of Md. to Joseph Montgomery and John Howie, by patent bearing date April 4, 1787. Frederick County




"Lot #35" part

B 139 - 82 &c. Conveyed from John Herring to Chas. H. & Catherine Warfield 1/23/1822 being land conveyed to Herring from Sebastian Ramsbuge

New Town, Frederick




Liber 69, f. 566



"Lot No. 45" part of (36-7/8 acres)
- on Sugar Loaf Mountain

B 166 - 70 Allotted to John Bennett



1844

"Lot No. 45" part of (28-7/8 acres) - Sugar Loaf Mountain

B 166 - 69

Allotted to Matilda Ann Hodge



1787 Lots 45, 46, Part of "Monococa Manor" 117 acres.


B 45-137, Granted to John Howie, by State of Maryland patent bearing date June 12, 1787.

Frederick County



"Lot No. 51" part of (45-6/8 acres)
- Sugar Loaf Mountain

B 166 - 67 Allotted to John W., Mary E., and Matilda A. Ricketts




1790

Lot # 63

B 43- 14,


Fred. Town



Lot #67

B 39 - 615


Taneytown



1787 Lot 69, part of "Monocoa Manor", 85 acres.

B 45-137, Granted to John Howie, by State of Maryland by patent bearing date April 4,1787.

Frederick, County




Liber 67, f. 661




Lot 91,


B 47- 352,




Liber 68, f. 661



Liber 68, f. 661



Liber 68; f. 661



Lots #111-112-243-9-13

Christ. Baker estate

B 35 - 326


Fred. Co.



Lot #229


Liber 71, f. 214

Frederick-Addition to Frederick Town



B 35 - 326


Of Christian Baker.



Lot #284

B 41 - \$33


Frederick



Liber 69, f. 451


Fredericktown Lots

Frederick



B 35 - 463

Of The Fritchie Heirs.



1804, Lot 344, Being an "Addition to Frederick

Town",

B 48-659, Owned by Bicholos Haner; Dec'd. To be sold at public auction by George Baer Jr. Trustee.


Frederick Town



B 35 - 463

"Fritchie House" and lot

Fred. Co.



1790

Lots # 1, 3, 4, 6 and 7

Belle Air

B 105 - 36 Purchased by James Bond from Wm. Bond


Harford



"Lot #3" one half of

B 180 - 364 Purchased by John M. Nelson from James Reardon, Robert Richardson and Margaret, his wife 4/12/1825. Mortgaged by said Nelson to Joseph, James & Geo. Cox 10/12/1829


Abington, Harford



Part of "Scotts Improvement Enlarged"


B 45- 2, $\frac{1}{2}$ acre

Belle Air, Harford County,



B 105 - 36


Harford




Lot #38 "May Lady's Manor" (223 3/4 acres)

- B 107 413 Conveyed by Dixon Slade to Wm. Slade 1799 416 Conveyed to Wm. Slade by Robt. & Belinda Slade 1804 Conveyed to Wm. Slade by Mary & John Talbot 1804
 - 418 Conveyed to Wm. Slade, Hosea & Penelope Johns' interest 1812

Harford




B 170 - 177




1846 "Lots #211, 214, 255, 279, 286, 298, 304, 310, 416, 446"

B 169 - 103




1846

B 170 - 164



B 170 - 177




1843

"Lots Nos. 22, 23, 24, 25 and 49, 50, 51 and 52" in square 229 on Water & Pearl Streets


B 161 - 258

Sold to Jacob Eshleman



B 176 - 224


Elk Ridge Landing, Howard



"Lot No. 13" (being part of West Ilchester)

B 161 - 526


Howard



1847 "Lo

"Lot No. 15"


B 172 - 329



1847 "Lot No. 64" - 5 perches

- N. side of Church St.

B 171 - 241



"Lots No. 76, 77, 78, 79 & 80"
- Church Street


B 171 - 571




"Lots No. 76 - 80"

- Church Street

B 171 - 572




B 172 - 329



1847 "Lot No. 109"


B 172 - 329



1801 Lots 1,2,3,4,

B 47- 467, Formerly lots #18,19,20,


Chestertown, Kent County



Lot #7,

B 47-462, on Front St.

Chestertown, Maryland




"Lot #7" part

B 133 - 257 Conveyd. by Wm. Barroll, Trustee for sale of real estate of Wm. Sluby to Wm. Harris 12/13/1803; who conveyed part to Mary Ann Horner 12/31/1807, part to Robert Hall 1/16/1808 and remainder to John Magnor 3/2/1821.


- 259 &c. Magnor gave his bond for the purchase of same 3/2/1821.

(next)

Chestertown




- B 133 260 Said bond was assigned to Wm., John and Wm. Folwell, same date
 - 260 &c. Mortgaged by John Magnor to Wm. Harris 3/2/1821
 - 266 John Magnor's part sold to Philip Thomas 11/4/1826



Lot 12,

B 47- 302, Owned by Wm. Clarke, Deceased


Chestertown, Kent County



"Lot No. 15"

B 172 - 142

Chestertown, Kent



1791, Lots 15,16,

B 48- 377, Belonging to Isaac Perkins, deceased

Chestertown



1796 Lots 18,19,20,

B 47- 461, Water Lots


Kent County.



1769, Lot 25,

B 47- 460, $2\frac{1}{2}$ acres

Kent




"Lot No. 26" (20 x 18 ft.)

B 165 - 29 Sold to Joseph N. Gordon

Chestertown, Kent


1844



1835 "Lot No. 42" - Chestertown

B 154 - 441 &c Mortgaged by James Claypoole to
Israel Corse March 6, 1819. James
Claypoole died 1826 leaving same to
his heirs.
Sold to James Mansfield

Kent



"Lot #57" (35 perches) - known as Hawkins Lot

B 165 - 29

Sold to John & Riccy Hawkins

Chestertown, Kent



"Lots Nos. 60 & 61"

B 179 - 776, 777 Devised by Thomas E. Dugan to his daughter Marion. Granted by Wm.

H. Blackiston, Sheriff, to John W.

Walker 4/6/1844


- 783

Lot #61 sold to Alexander Chaney;

#60 to Acquilla H. Usilton

11/1/1851

Chestertown



"Lot 81 in Chestertown"

B 26 - 374

Tract of Jas. Doran.

